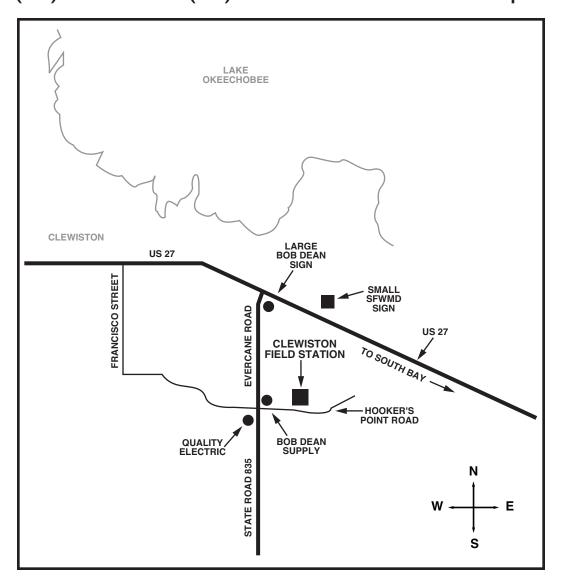
MOTOR POOL MAPS



Clewiston Field Station from SFWMD Headquarters Complex, West Palm Beach

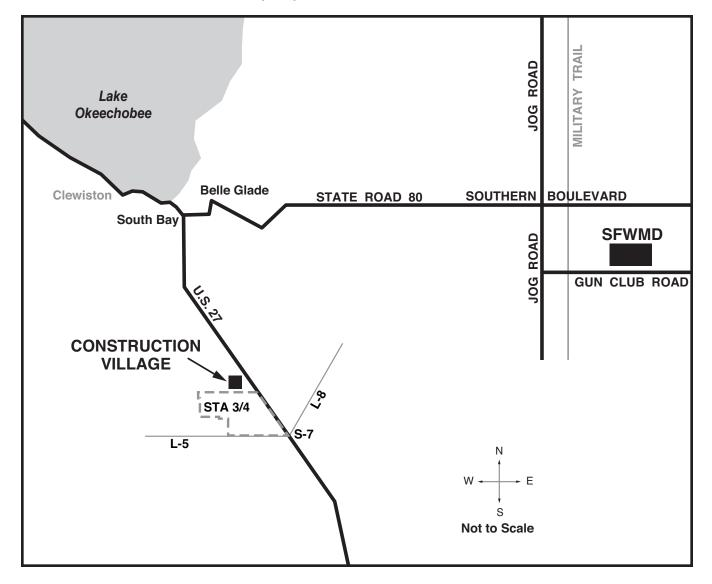
State Road 832, 2425 Hookers Point Road Clewiston, FL 33440 (863) 983-1431 • Fax: (863) 983-1434 • Hours: 7:00 a.m. - 3:30 p.m.



- Take Gun Club Road east to Congress Avenue.
- Turn left (north) on Congress Avenue.
- Merge onto Southern Boulevard / State Road 80 (west).
- Continue west on Southern Boulevard to Belle Glade (Highway 80/27).
- Turn left where S.R. 80 and U.S. 27 meet.
- When approaching South Bay, get in right hand lane and stay right following signs to South Bay and Clewiston on U.S. 27.
- Continue north on U.S. 27 to Evercane Road (S.R. 835) turn left, Bob Dean Supply sign on left side of road.
- Turn left just past Bob Dean Supply onto a two-lane road. (Hookers Point Road) Clewiston Field Station in located on the left side of the road.

Construction Village at STA 3/4 from SFWMD Headquarters Complex, West Palm Beach

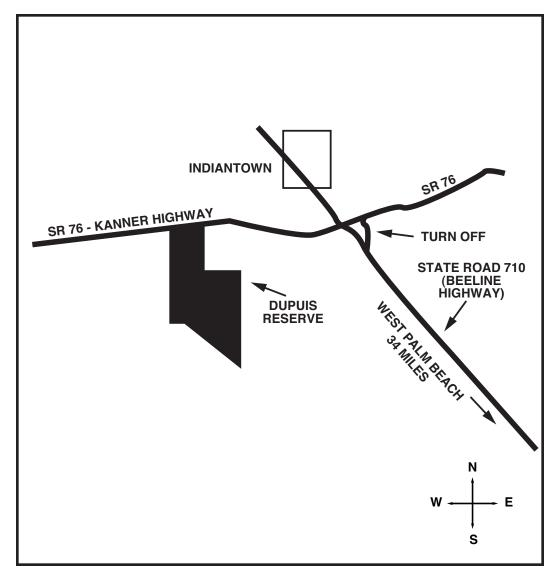
17415 South U.S. 27 South Bay, FL 33493 (561) 686-8800 ext. 7370



- Take Gun Club Road east to Congress Avenue.
- Turn left (north) on Congress Avenue.
- Merge onto Southern Boulevard / State Road 80 (west).
- Continue west on Southern Boulevard (State Road 80).
- Take State Road 80 West to Belle Glade then on to South Bay on State Road 80.
- At South Bay take U.S. 27 South
- Go south exactly 20 miles.
- The Construction Village (consisting of several mobile homes), will be on the right.
- Stop at the Mobile Home and have someone go with you onto the site. The mobile homes are located at the beginning of the site.

DuPuis Reserve from SFWMD Headquarters Complex, West Palm Beach

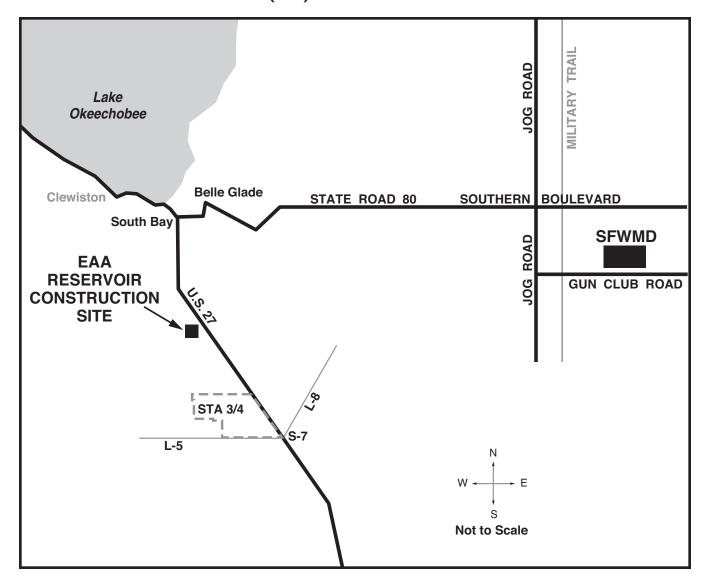
23500 SW Kanner Highway Canal Point, FL 33438 (561) 924-5310 • Fax: (561) 924-5114



- Take Gun Club Road west to Haverhill Road.
- Turn right (north) on Haverhill Road and go to Beeline Highway (S.R. 710).
- Turn left (west) on Beeline Highway (S.R. 710) going towards Indiantown.
- At the S.R. 76 sign bear to the right for road leading to S.R. 76. Do NOT go over the bridge crossing the St. Lucie Canal since it will take you to Indiantown.
- At the flashing light, turn left (west). Go under the bridge and proceed for approximately 8 miles to DuPuis Reserve Gate #5. Gate numbers will be on the mail box posts beside the road. Once inside the gate, turn left to reach the main building.

EAA Reservoir Construction Site from SFWMD Headquarters Complex, West Palm Beach

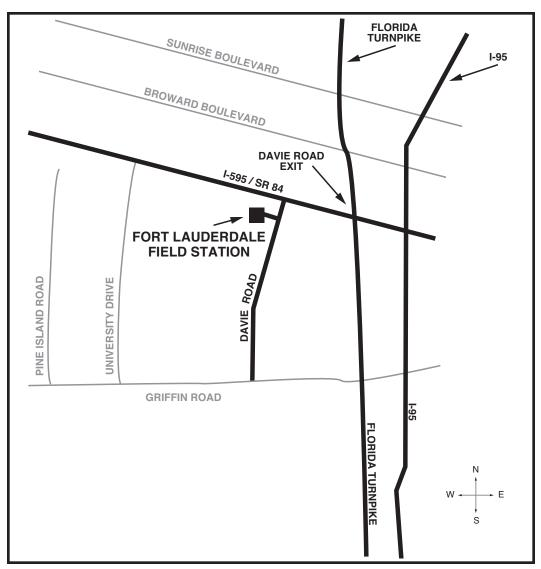
North Complex • 13775 South U.S. 27 South Bay, FL 33493 (561) 686-8800 x7370



- Take Gun Club Road east to Congress Avenue.
- Turn left (north) on Congress Avenue.
- Merge onto Southern Boulevard / State Road 80 (west).
- Continue west on Southern Boulevard (State Road 80).
- Take State Road 80 West to Belle Glade then on to South Bay on State Road 80.
- At South Bay take U.S. 27 South
- Go south exactly 12 miles.
- The EAA Reservoir Construction Site (consisting of several mobile homes), will be on the right.
- Stop at the Mobile Home and have someone go with you onto the site. The mobile homes are located at the beginning of the site.

Fort Lauderdale Field Station from SFWMD Headquarters Complex, West Palm Beach

2535 Davie Road • Davie, FL 33317 (954) 452-4814 • Fax: (954) 452-4825 Hours: Monday - Thursday 6:30 a.m. - 5:00 p.m. • Closed Fridays



Using I-95

- Take Gun Club Road east to Congress Avenue.
- Turn left (north) onto Congress Avenue.
- Merge onto Southern Boulevard / FL-80 (east) to I-95 South.
- Take I-95 south to SR 84 / I-595.
- Go West to Davie Road exit.
- Go south approximately 3/4 mile and look for the sign on the right.
- Turn right, go 1/4 mile to Field Station.

Using Florida Turnpike

- Take I-95 South to 10th Avenue North (Exit #64).
- Go west (right) on 10th Avenue to Military Trail.
- Turn left (south) on Military Trail to Lake Worth Road.
- Turn right (west) on Lake Worth Road to FL Turnpike. ■
- Take Florida Turnpike south to SR 84 / I-595.
- Go West to Davie Road exit.
- Go south approx. 3/4 mile & look for the sign on the right.
- Turn right, go 1/4 mile to Field Station.

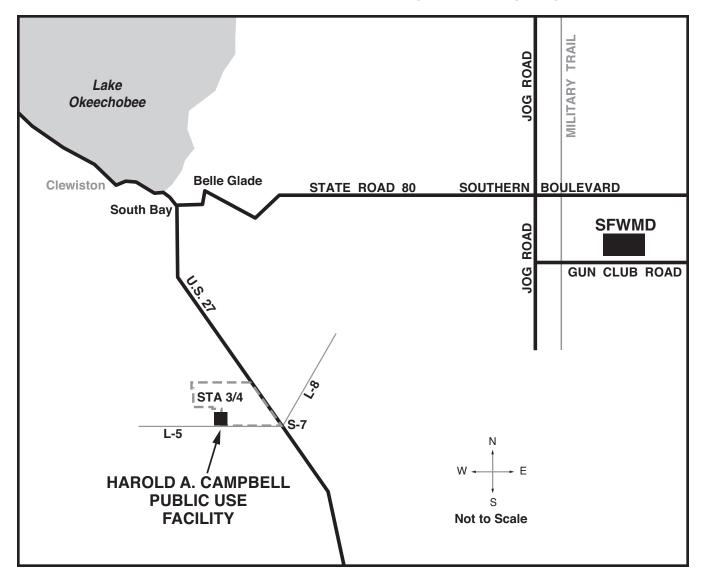
Alternate route to Florida Turnpike Entrance:

- Take Gun Club Road right (west) to Jog Road.
- Turn left (south) on Jog Road to Lake Worth Road.
- Turn right (west) on Lake Worth Road to FL Turnpike.

Harold A. Campbell Public Use Facility from SFWMD Headquarters Complex, West Palm Beach

South Bay, FL

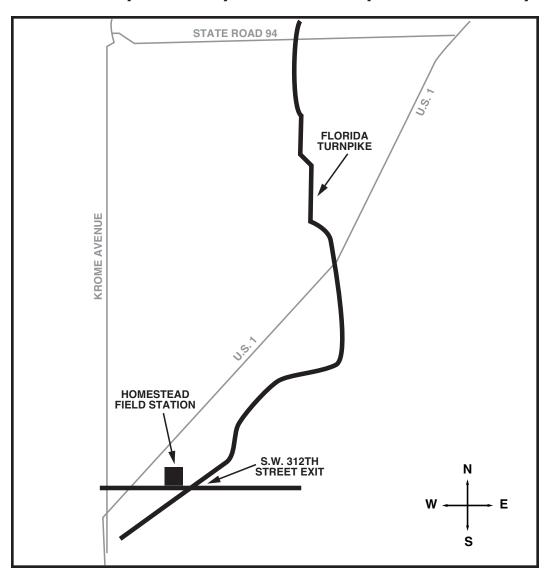
Hours: Sunrise to Sunset, Saturday and Sunday only



- Take Gun Club Road east to Congress Avenue.
- Turn left (north) on Congress Avenue.
- Merge onto Southern Boulevard / State Road 80 (west).
- Continue west on Southern Boulevard (State Road 80).
- Take State Road 80 West to Belle Glade then on to South Bay on State Road 80.
- At South Bay take U.S. 27 South for 27 miles.
- Go south to L-5 Levee (near the Palm Beach/Broward County line).
- Turn west on L-5 Levee (just west of S-7 and G371).
- The site is 5 miles west on L-5 Levee.
- Entrance is on the north side of the L-5 Levee.

Homestead Field Station (island) from SFWMD Headquarters Complex, West Palm Beach

2195 NE 8th Street • Homestead, FL 33033 (305) 242-5933 • Fax: (305) 248-1451 Hours: Monday - Thursday 6:30 a.m. - 5:00 p.m. • Closed Fridays



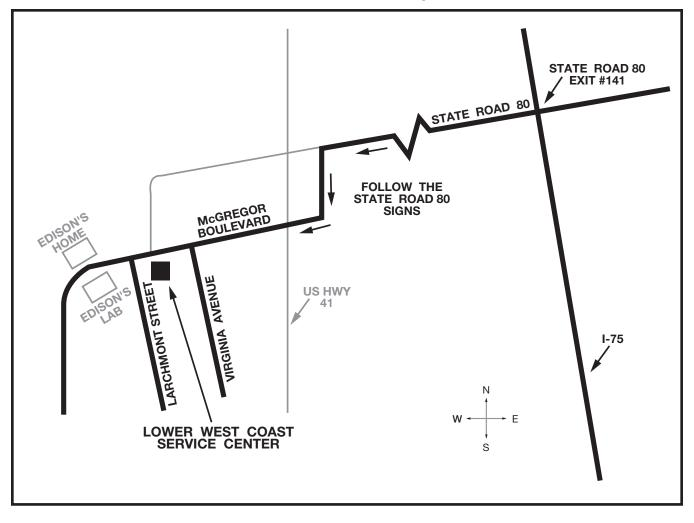
- Take Gun Club Road east to Congress Avenue.
- Turn left (north) onto Congress Avenue.
- Merge onto Southern Boulevard / FL-80 (east) to I-95 South.
- Take I-95 South to 10th Avenue North (Exit #64).
- Go west on 10th Avenue to Military Trail.
- Turn left (south) on Military Trail to Lake Worth Road.
- Go south on the Florida Turnpike to 312th Street exit (Exit #2). This exit has 3 street names, ie. Campbell Drive, 312th Street, and 8th Street.
- Go west on 8th Street for one block. The Homestead Field Station is located at 2195 NE 8th Street.

Alternate route to Florida Turnpike Entrance:

- Take Gun Club Road right (west) to Jog Road.
- Turn left (south) on Jog Road to Lake Worth Road.
- Turn right (west) on Lake Worth Road to Florida Turnpike.

Lower West Coast Service Center from SFWMD Headquarters Complex, West Palm Beach

2301 McGregor Boulevard Fort Myers, FL 33901 800-248-1201 • (239) 338-2929 • Fax: (239) 338-2936 Hours: 8:00 a.m. - 5:00 p.m.

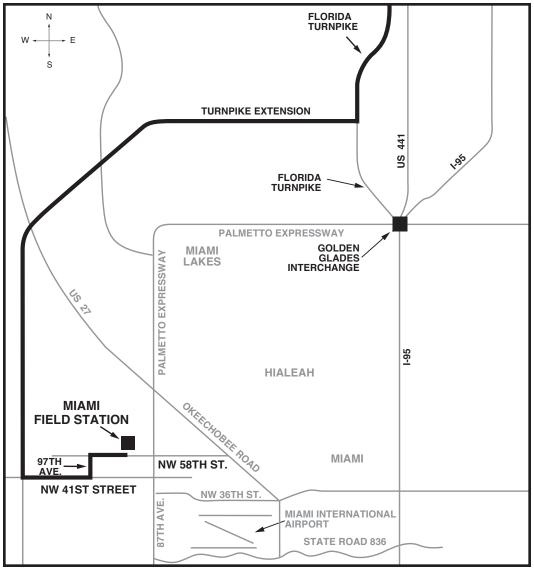


- Take Gun Club Road east to Congress Avenue.
- Turn left (north) onto Congress Avenue.
- Merge onto Southern Boulevard / State Road 80 (west).
- Continue west on Southern Boulevard (State Road 80) to Belle Glade (Highway 80/27).
- When approaching South Bay, get in right hand lane and stay right following signs to South Bay and Clewiston (the right lane veers off to the right and accesses U.S. 27).
- Go North on U.S. 27 approximately 8 miles past Clewiston and turn left onto State Road 80 to LaBelle to Fort Myers.
- Stay on State Road 80 it will make two turns in downtown Fort Myers. Get into the lane that says McGregor Boulevard, which goes under the U.S. Highway 41 overpass.
- Turn left at either Virginia Street or Larchmont Street
- The office is in a three story white office building on the left approximately 1/2 mile from the overpass.

NOTE: If you get to the Edison House, you've gone too far.

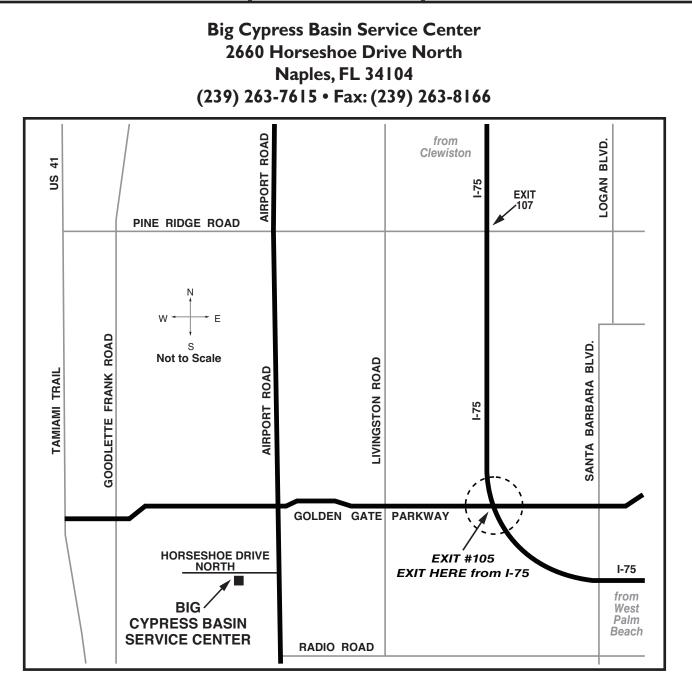
Miami Field Station from SFWMD Headquarters Complex, West Palm Beach

9001 NW 58th Street • Miami, FL 33178 (305) 513-3420 • Fax: (305) 594-9498 Hours: Monday - Thursday 6:30 a.m. - 5:00 p.m. • Closed Fridays

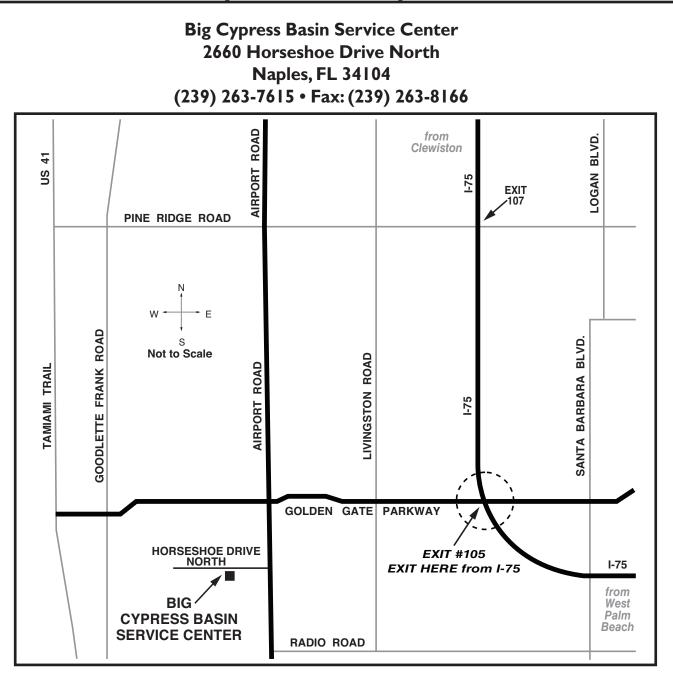


- Take Gun Club Road right (west) to Jog Road.
- Turn left (south) on Jog Road to Lake Worth Road.
- Turn right (west) on Lake Worth Road to Florida Turnpike.
- Take the Turnpike south passing Commercial Boulevard, Sunrise Boulevard and I-75 (S.R. 84) in Fort Lauderdale, continuing on to the Turnpike Extension.
- Take the Turnpike Extension and exit at 41st Street in Miami.
- Go east on 41st Street to NW 97th Avenue.
- Turn left (north) on NW 97th Avenue.
- Turn right (east) on NW 58th Street.
- Miami Field Station is on the left hand side at 9001 NW 58th Street.

Naples / Big Cypress Basin Via Clewiston from SFWMD Headquarters Complex, West Palm Beach

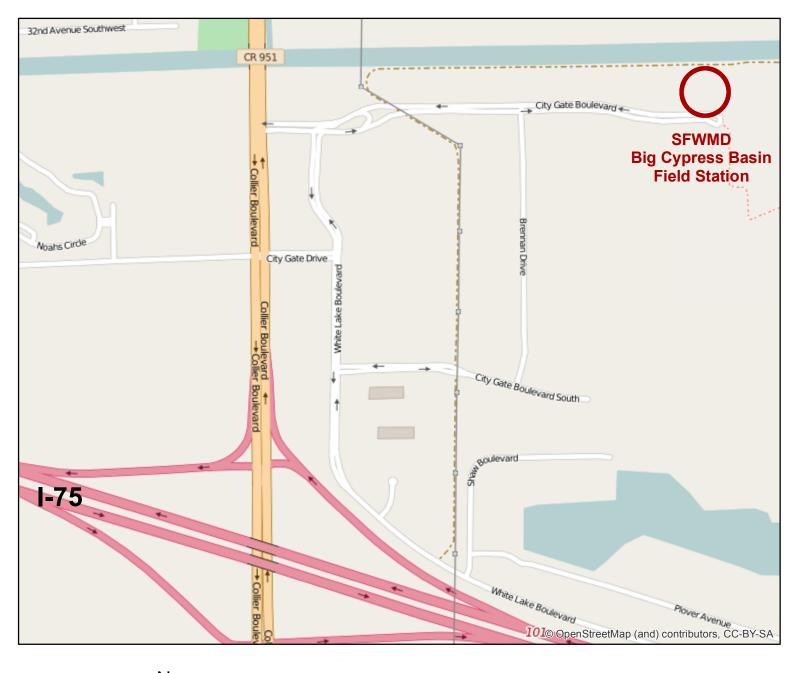


Naples / Big Cypress Basin Via 1-75 from SFWMD Headquarters Complex, West Palm Beach



South Florida Water Management District Naples / Big Cypress Basin Field Station

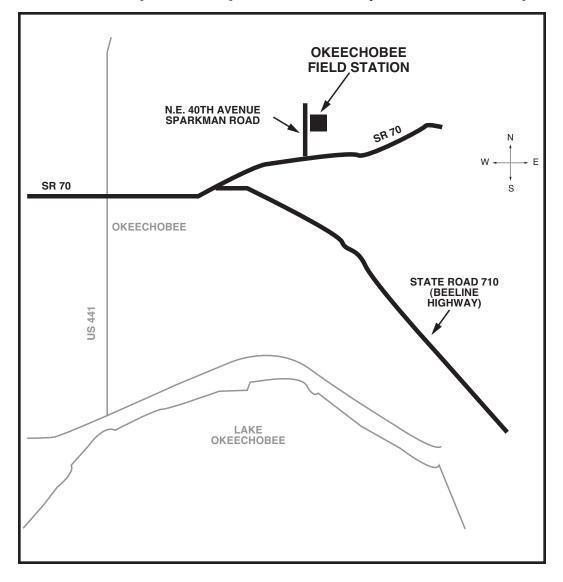
3875 City Gate Boulevard North Naples, FL 34117 (239) 348-7530





Okeechobee Field Station (island) from SFWMD Headquarters Complex, West Palm Beach

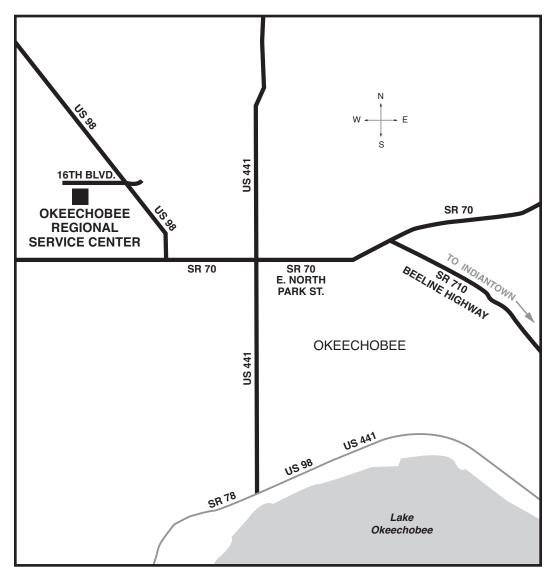
1000 NE 40th Avenue • Okeechobee, FL 34972 (863) 462-5280 • Fax: (863) 462-5328 Hours: Monday - Thursday 6:30 a.m. - 5:00 p.m. • Closed Fridays



- Take Gun Club Road east to Congress Avenue.
- Turn left (north) onto Congress Avenue.
- Merge onto Southern Boulevard / FL-80 (east) to I-95 North.
- Take I-95 North to Blue Heron Boulevard exit (Exit #76).
- Go west on Blue Heron Boulevard, which turns into The Beeline Highway (State Road 710) at the new VA Hospital.
- Stay on Beeline Highway to end of highway.
- Make a right turn onto State Road 70.
- Cross the L-63N then make an immediate left (north) turn at N.E. 40th Avenue (Sparkman Road).
- Okeechobee Field Station is located at 1000 NE 40th Avenue.

Okeechobee Service Center from SFWMD Headquarters Complex, West Palm Beach

3800 NW 16th Boulevard, Suite A, Okeechobee, FL 34972 (863) 462-5260, (800) 250-4200 • Hours: 8:00 a.m. to 5:00 p.m. Fax: (863) 462-5385 • Regulatory Fax: (863) 462-5269



FROM THE EAST: Stay on the Beeline Highway (State Road 710) through Indiantown to Okeechobee.

- In Okeechobee continue west on State Road 70 to U.S. 98 North.
- From the intersection of State Road 70 and U.S. 98 North proceed north approximately 1.4 miles to NW 16th Boulevard. Left on NW 16th Boulevard to the Service Center.

FROM THE WEST: Take State Road 70 East into Okeechobee to U.S. 98 North.

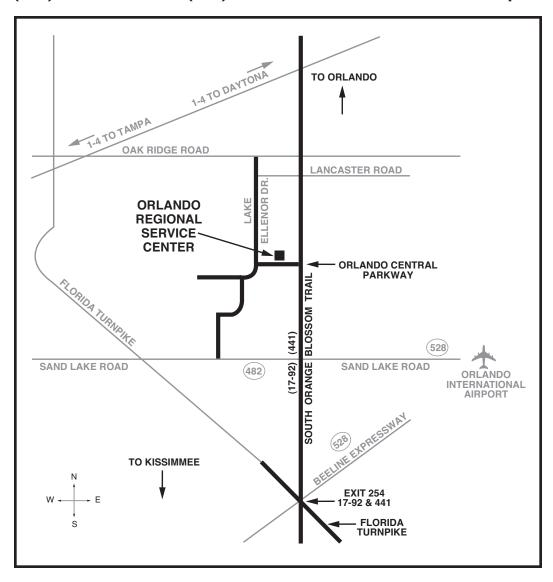
• From the intersection of State Road 70 and U.S. 98 North proceed north approximately 1.4 miles to NW 16th Boulevard. Left on NW 16th Boulevard to the Service Center.

FROM THE NORTH OR SOUTH: Take U.S. 441 into Okeechobee.

- West at the intersection of U.S. 441 and State Road 70; continue west to U.S. 98 North.
- From the intersection of State Road 70 and U.S. 98 North proceed north approximately 1.4 miles to NW 16th Boulevard. Left on NW 16th Boulevard to the Service Center.

Orlando Service Center from SFWMD Headquarters Complex, West Palm Beach

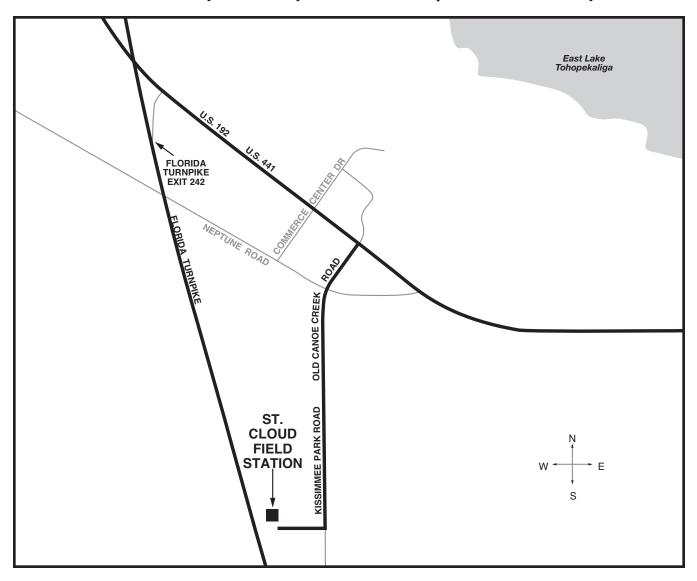
1707 Orlando Central Parkway, Suite 200 Orlando, FL 32809 (407) 858-6100 • Fax: (407) 858-6121 • Hours: 8:00 a.m. - 5:00 p.m.



- Take Gun Club Road west to Military Trail.
- Turn right (north) on Military Trail to Okeechobee Boulevard.
- Turn left (west) on Okeechobee Boulevard to Florida Turnpike.
- Take Florida Turnpike north to routes 441, 17 & 92 exit (Exit #254).
- Take Route 441 (Orange Blossom Trail) north (use middle exit ramp) approximately 2.2 miles.
- Turn left (west) on Orlando Central Parkway.
- The Orlando Service Center is located in the 5-story building on the north side of the street. We are on the second floor.

St. Cloud Field Station from SFWMD Headquarters Complex, West Palm Beach

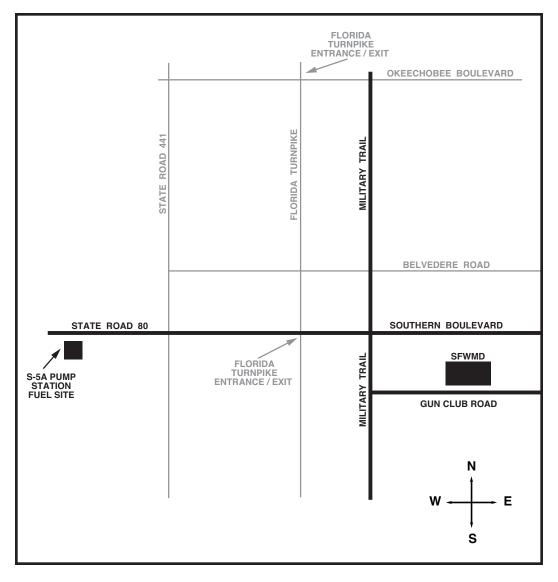
3800 Old Canoe Creek Road • St. Cloud, FL 34769 (407) 891-3550 • Fax: (407) 846-5485 Hours: Monday - Thursday 6:30 a.m. - 5:00 p.m. • Closed Fridays



- Take Gun Club Road west to Military Trail.
- Turn right (north) on Military Trail to Okeechobee Boulevard.
- Turn left (west) on Okeechobee Boulevard to Florida Turnpike.
- Take FL Turnpike north to U.S. 192/U.S. 441 exit, (Exit #242) toward Kissimmee/St. Cloud.
- Turn right on U.S. 192.
- Turn right on Old Canoe Creek Road.
- Old Canoe Creek Road (approximately 1.5 miles) turn right to the St. Cloud Field Station.

S-5A Pump Station (island) from SFWMD Headquarters Complex, West Palm Beach

20700 State Road 80 Loxahatchee, FL 33470 (561) 791-4190 • Hours: 7:00 a.m. - 4:30 p.m.

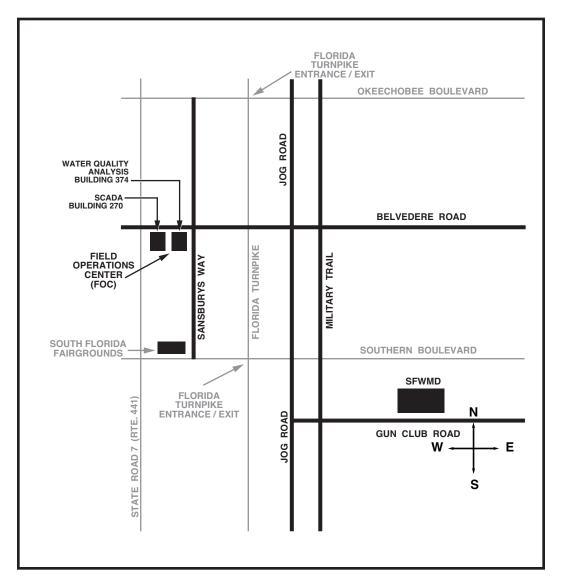


- Take Gun Club Road east to Congress Avenue.
- Turn left (north) on Congress Avenue.
- Merge onto Southern Boulevard / State Road 80 (west).
- Continue west on Southern Boulevard (State Road 80) past State Road 441.
- Go 2.5 miles west of Lion Country Safari.
- S-5A Pump Station is located on left hand side of State Road 80 at 20700.

West Palm Beach Field Operations Center (SCADA and Water Quality Analysis) from SFWMD Headquarters Complex, West Palm Beach

8894 Belvedere Road • West Palm Beach, FL 33411

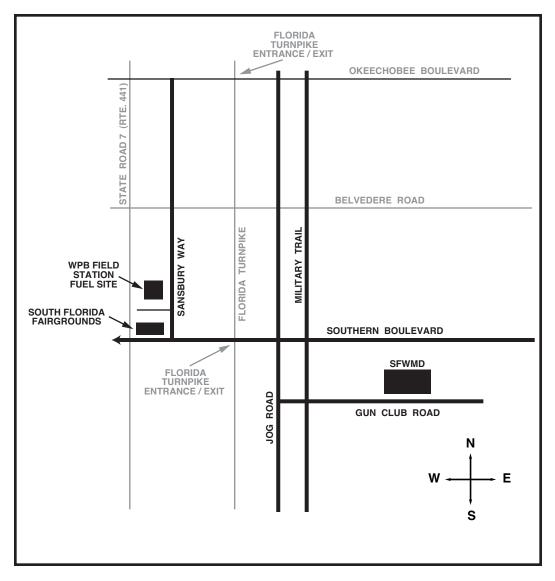
SCADA: Building 270 • (561) 753-2400 • Fax: (561) 791-4094 Water Quality Analysis: Building 374 • (561) 681-2500 • Fax: (561) 682-5060 and (561) 682-5500



- Take Gun Club Road west to Jog Road.
- Turn right (north) on Jog Road to Belvedere Road.
- Turn left (west) on Belvedere Road.
- Continue west on Belvedere Road past the Florida Turnpike.
- Turn left (south) just after the traffic light at Sansburys Way. The Field Operations Center is located at 8894 Belvedere Road.
- SCADA is in Building 270 and Water Quality Analysis is in Building 374.

West Palm Beach Field Station from SFWMD Headquarters Complex, West Palm Beach

801 Sansburys Way • Royal Palm Beach, FL 33411 (561) 791-4100 • Fax: (561) 795-2937 Hours: Monday - Thursday 6:30 a.m. - 5:00 p.m. • Closed Fridays Fleet Maintenance Hours: Monday - Friday 7:00 a.m. - 3:30 p.m.



- Take Gun Club Road east to Congress Avenue.
- Turn left (north) on Congress Avenue.
- Merge onto Southern Boulevard / State Road 80 (west).
- Continue west on Southern Boulevard (State Road 80) to Sansburys Way.
- Turn right (north) on Sansburys Way.
- West Palm Beach Field Station is located on the left side of street at 801 Sansburys Way.

West Palm Beach SFWMD Headquarters Complex to I-95 N&S / Florida Turnpike N&S

3301 Gun Club Road • West Palm Beach, FL 33406 (561) 686-8800 • (800) 432-2045 (Florida Only)

