Unassociated Parcels

Polk, Osceola, Glades, Hendry, and Okeechobee Counties

Site Overview

These are parcels that were not acquired for any restoration or water resource project. There are several such tracts at various points throughout the region

Assessment Units

<u>Undeveloped St. Cloud Field Station Parcel – ~20.2</u> Acres

This property was acquired as a site on which a field station (a large regional maintenance and staging facility) was to be constructed, but was not used for that purpose. The field station facility was ultimately constructed at its present location on Old Canoe Creek Road. There are pine trees on the site, one of which has an eagle's nest that has been utilized in recent nesting seasons.

Camp Mack Triangle Parcel – ~3.2 Acres

This area lies just off of the District's access road that leads to the C-37 canal which connects Lake Hatchineha and Lake Kissimmee.

Okeechobee County Boat Ramp - ~34 Acres

This area is managed by Okeechobee County as a large boat ramp facility near the junction of the C-38 canal and Lake Okeechobee.

Clewiston Boat Ramp - ~35.4 Acres

This area is managed by the city of Clewiston as a boat ramp facility which provides access to Lake Okeechobee.

Sportsman's Village – ~284.4 Acres

This area is jointly-owned by the State and the District. A portion of the property is leased to Glades County for the operation of a boat ramp facility that provides access to Lake Okeechobee.



The Clewiston Boat Ramp. Acquired through donation in 1973.



Camp Mack Triangle Parcel. Purchased in 1990 with State funding.



St. Cloud Field Station Parcel. Purchased in 1994 with District funding.

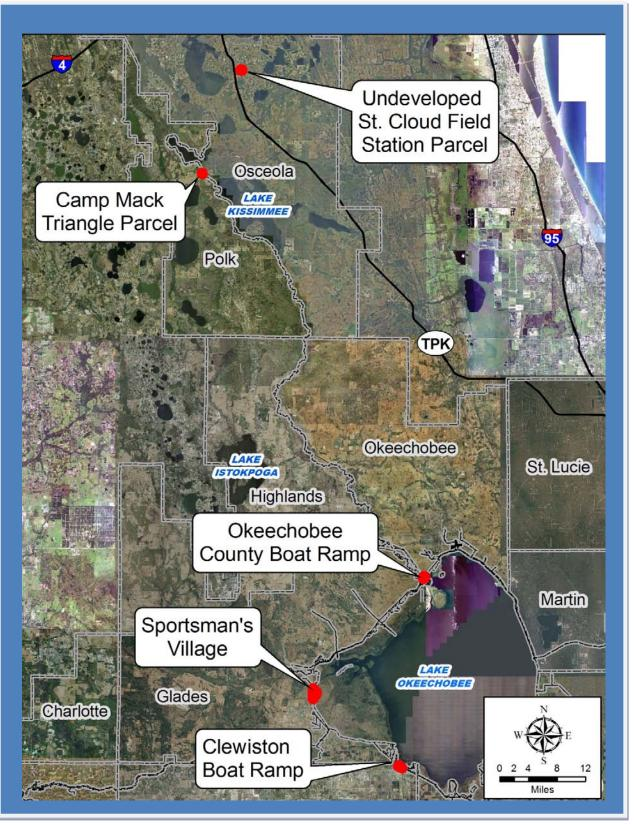


Sportsman's Village



The Okeechobee Boat Ramp. Acquired through District funds and donations from 1962 - 1974.

Unassociated Parcels Location Map



IMPORTANT DISCLAIMER: All maps in this document are a conceptual or planning tool only. The South Florida Water Management District does not guarantee or make any representation regarding the information contained herein. It is not self-executing or binding, and does not affect the interests of any persons or properties, including any present or future right or use of real property.

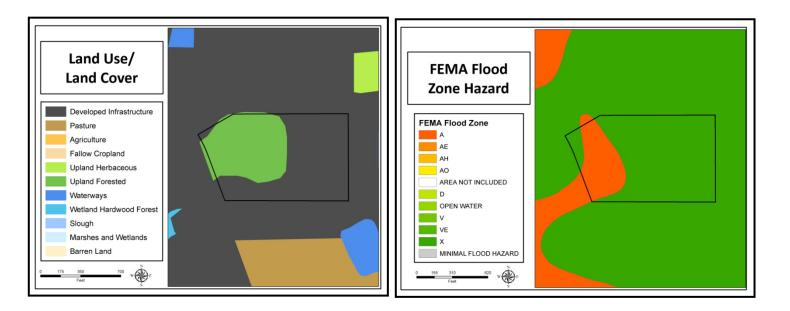
St. Cloud Field Station Parcel, Photos

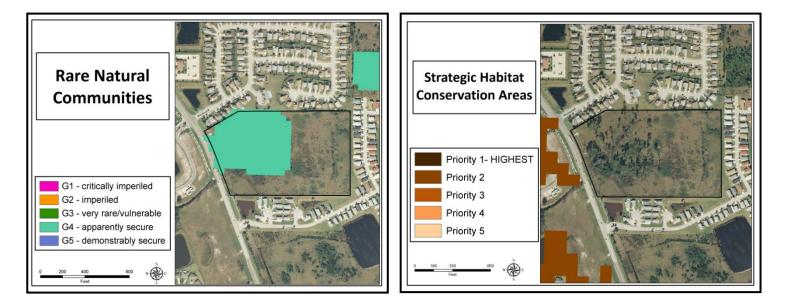


The undeveloped St. Cloud field Station Parcel: north side (above) south side (below)



St. Cloud Field Station Parcel: Land Character





IMPORTANT DISCLAIMER: All maps in this document are a conceptual or planning tool only. The South Florida Water Management District does not guarantee or make any representation regarding the information contained herein. It is not self-executing or binding, and does not affect the interests of any persons or properties, including any present or future right or use of real property.

For more information on the data layers used in the assessment, please refer to the Land Assessment Study Process and Methodology document available here: http://www.sfwmd.gov/portal/page/portal/xrepository/sfwmd repository pdf/land assessment study process.pdf

St. Cloud Field Station Parcel: Land Character (Continued)



IMPORTANT DISCLAIMER: All maps in this document are a conceptual or planning tool only. The South Florida Water Management District does not guarantee or make any representation regarding the information contained herein. It is not self-executing or binding, and does not affect the interests of any persons or properties, including any present or future right or use of real property.

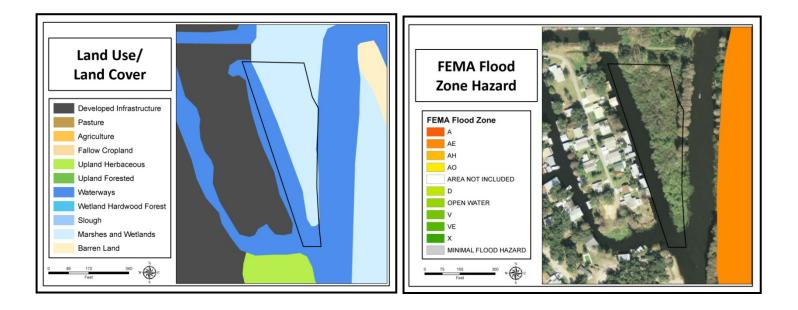
For more information on the data layers used in the assessment, please refer to the Land Assessment Study Process and Methodology document available here: http://www.sfwmd.gov/portal/page/portal/xrepository/sfwmd repository pdf/land assessment study process.pdf

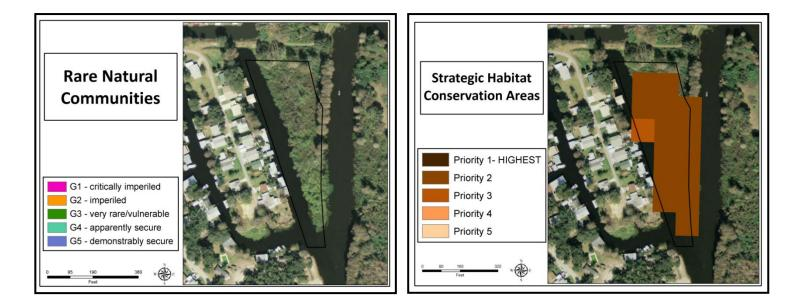
Camp Mack Triangle, Photos



Looking south towards the Camp Mack Triangle Parcel

Camp Mack Triangle: Land Character





IMPORTANT DISCLAIMER: All maps in this document are a conceptual or planning tool only. The South Florida Water Management District does not guarantee or make any representation regarding the information contained herein. It is not self-executing or binding, and does not affect the interests of any persons or properties, including any present or future right or use of real property.

For more information on the data layers used in the assessment, please refer to the Land Assessment Study Process and Methodology document available here: <u>http://www.sfwmd.gov/portal/page/portal/xrepository/sfwmd_repository_pdf/land_assessment_study_process.pdf</u>

Camp Mack Triangle: Land Character (Continued)



IMPORTANT DISCLAIMER: All maps in this document are a conceptual or planning tool only. The South Florida Water Management District does not guarantee or make any representation regarding the information contained herein. It is not self-executing or binding, and does not affect the interests of any persons or properties, including any present or future right or use of real property.

For more information on the data layers used in the assessment, please refer to the Land Assessment Study Process and Methodology document available here: <u>http://www.sfwmd.gov/portal/page/portal/xrepository/sfwmd_repository_pdf/land_assessment_study_process.pdf</u>

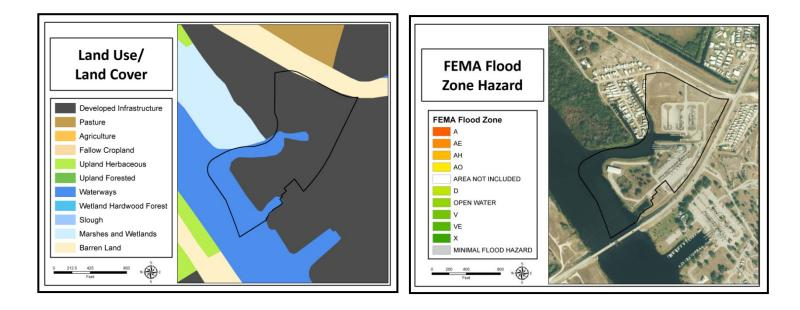
Okeechobee County Boat Ramp, Photos




The Okeechobee County boat ramp facility



Okeechobee County Boat Ramp: Land Character






IMPORTANT DISCLAIMER: All maps in this document are a conceptual or planning tool only. The South Florida Water Management District does not guarantee or make any representation regarding the information contained herein. It is not self-executing or binding, and does not affect the interests of any persons or properties, including any present or future right or use of real property.

For more information on the data layers used in the assessment, please refer to the Land Assessment Study Process and Methodology document available here: <u>http://www.sfwmd.gov/portal/page/portal/xrepository/sfwmd_repository_pdf/land_assessment_study_process.pdf</u>

Okeechobee County Boat Ramp: Land Character (Continued)

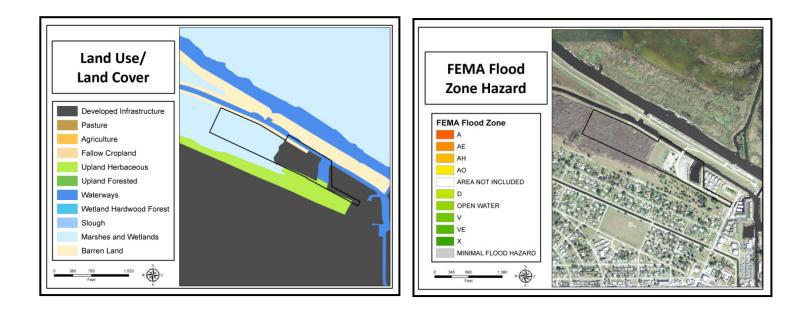


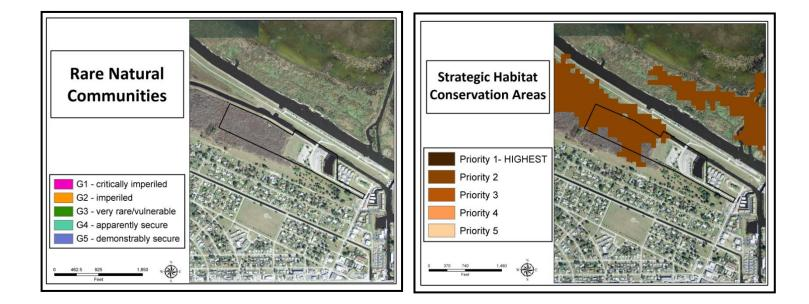
Clewiston Boat Ramp, Photos



Clewiston boat ramp facility

Clewiston Boat Ramp: Land Character

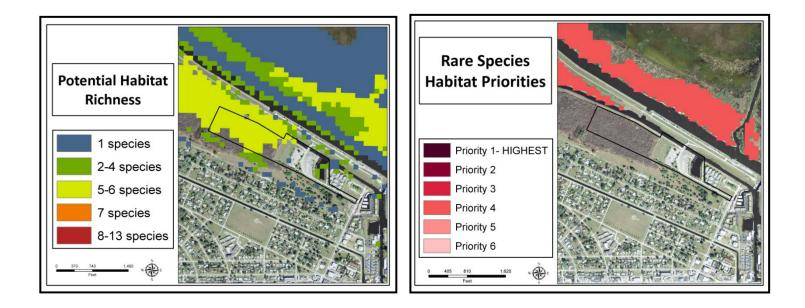




IMPORTANT DISCLAIMER: All maps in this document are a conceptual or planning tool only. The South Florida Water Management District does not guarantee or make any representation regarding the information contained herein. It is not self-executing or binding, and does not affect the interests of any persons or properties, including any present or future right or use of real property.

For more information on the data layers used in the assessment, please refer to the Land Assessment Study Process and Methodology document available here: http://www.sfwmd.gov/portal/page/portal/xrepository/sfwmd repository pdf/land assessment study process.pdf

Clewiston Boat Ramp: Land Character (Continued)



IMPORTANT DISCLAIMER: All maps in this document are a conceptual or planning tool only. The South Florida Water Management District does not guarantee or make any representation regarding the information contained herein. It is not self-executing or binding, and does not affect the interests of any persons or properties, including any present or future right or use of real property.

For more information on the data layers used in the assessment, please refer to the Land Assessment Study Process and Methodology document available here: http://www.sfwmd.gov/portal/page/portal/xrepository/sfwmd repository pdf/land assessment study process.pdf

Sportsman's Village, Photos

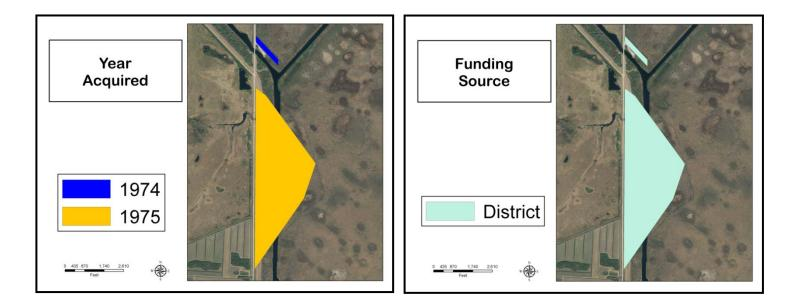




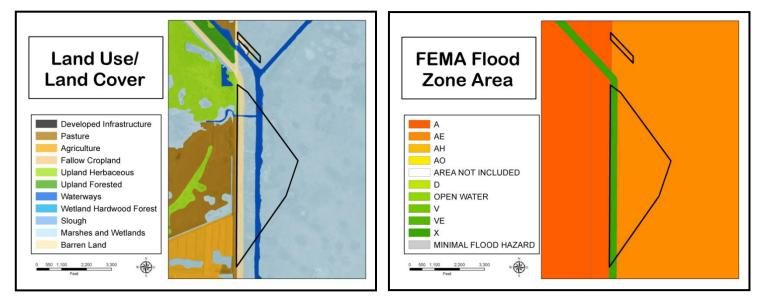
The Sportsman's Village boat ramp facility



Sportsman's Village: Land Acquisition



Sportsman's Village: Land Character



Sportsman's Village: Land Character (Continued)

