# APPENDIX H TECHNICAL REVIEW DOCUMENTATION

September 2023 IEPR



September 13, 2023

Elizabeth Caneja South Florida Water Management District 3301 Gun Club Road MS 8410 West Palm Beach, FL 33406

Purchase Order No. 4500142609 SUBMITTAL OF DELIVERABLE: Independent External Peer Review (IEPR) of the North of Lake Okeechobee Storage Reservoir Section 203 Study Lake Okeechobee Component A Reservoir Feasibility Study: Final Report

Dear Ms. Caneja:

This letter accompanies the submission of the Final Report for the Independent External Peer Review (IEPR) of the North of Lake Okeechobee Storage Reservoir Section 203 Study Lake Okeechobee Component A Reservoir Feasibility Study.

Battelle assures that this report is compliant with the requirements of ER 1165-2-217. Following this submission, Battelle will supply through a separate email a Word file in which the Project Team can develop Draft Evaluator Responses following the normal requirements of USACE DrChecks program along with guidance on the next steps.

Please contact me at 781-681-5510 if you have any technical questions regarding this submittal.

Sincerely,

Lynn A. McLeod, CEP, PMP

Lynn a M'Leod

Project Manager

encl.

Final Independent External Peer Review Report North of Lake Okeechobee Storage Reservoir Section 203 Study Lake Okeechobee Component A Reservoir Feasibility Study





# Final Independent External Peer Review Report North of Lake Okeechobee Storage Reservoir Section 203 Study Lake Okeechobee Component A Reservoir Feasibility Study


Prepared by

Battelle 505 King Avenue Columbus, Ohio 43201

for

South Florida Water Management District 3301 Gun Club Road West Palm Beach, FL 33406

September 13, 2023



# Final Independent External Peer Review Report North of Lake Okeechobee Storage Reservoir Section 203 Study Lake Okeechobee Component A Reservoir Feasibility Study

## **Executive Summary**

#### **Project Background and Purpose**

The south Florida ecosystem includes the Everglades, which encompasses 18,000 square miles from Orlando to the Florida Reef Tract. Everglades National Park (the largest national park east of the Mississippi River, comprising a significant portion of the greater Everglades Ecosystem) is a World Heritage Site, an International Biosphere Preserve and a Wetland of International Importance. The Everglades and the south Florida ecosystem are affected by many factors such as competing demands for recreation, development, and natural and commercial resources and include 68 federally listed threatened and endangered plants and animals.

The Central and Southern Florida (C&SF) project, authorized by Congress in 1948, expanded the existing network of canals, levees, water storage areas and water control structures in south Florida. Project objectives include flood control, regional water supply, prevention of saltwater intrusion, water supply to Everglades National Park, preservation of fish and wildlife, recreation and navigation. While fulfilling these objectives, the project has had unintended adverse effects on the natural environment by disrupting the pre-existing hydrologic regime of the Everglades and south Florida ecosystem. As a result, in 1996, the U.S. Army Corps of Engineers (USACE), in conjunction with the South Florida Water Management District (SFWMD), was directed to develop a comprehensive plan to restore, preserve and protect the south Florida ecosystem while providing for other water-related needs of the region such as water quality and flood protection. The resulting plan was submitted to Congress on July 1, 1999, and consists of proposed structural and operational modifications to the C&SF project.

The recommended plan, identified as the Comprehensive Everglades Restoration Plan (CERP), was approved to provide a framework for the restoration of the natural system under Section 601 of the Water Resources Development Act of 2000. The plan, as documented in the Comprehensive Review Study (Yellow Book), consists of 68 different components that work together, to restore, preserve and protect the south Florida ecosystem while providing for other water-related needs of the region. The CERP components will be implemented over an approximate 40-year period. Together, these components will benefit the ecological function of more than 2.4 million acres of the south Florida ecosystem by improving and/or restoring the proper quantity, quality, timing and distribution of water in the natural system while also addressing other concerns such as urban and agricultural water supply and maintaining existing levels of flood protection. The CERP intends to achieve more natural flows by re-directing current flows that go straight to tide, to a more restored flow of water that is distributed throughout the system similar to the pre-drainage conditions.

Since 2000, much progress has been made. Construction has begun on the first generation of CERP projects authorized by Congress. These include the Picayune Strand Restoration, Indian River Lagoon South, and C-44 Reservoir and Stormwater Treatment Area projects. Congressional authorization has been received for the second generation of CERP projects, including Biscayne Bay Coastal Wetlands-Phase 1, Caloosahatchee River (C-43) West Basin Storage Reservoir, and C-111 Spreader Canal Western Project, which are already under construction or are operational, and the Broward County Water Preserve Areas project, which is currently being designed. The Central Everglades Planning Project (CEPP) was authorized in 2016 and construction of the Everglades Agriculture Area Reservoir began in February 2023. All of these CERP projects contribute significant ecological benefits to the system and specific regional habitats in which they are located. Although substantial progress has been made through the previously authorized projects, additional storage features north of Lake Okeechobee are needed to achieve CERP goals.

CERP Component A. The Lake Okeechobee Component A Reservoir (LOCAR) Feasibility Study (FS), or Component A in the Yellow Book, is included in CERP, which was approved by Congress as a framework for the restoration of the natural system under Section 601 of the Water Resources Development Act (WRDA) of 2000. CERP, as documented in the 1999 Restudy, consists of 68 components. The purpose of Component A is to detain water in a 200,000 acre-foot aboveground storage reservoir during wet periods for later use during dry periods to Lake Okeechobee. Increased storage capacity, north of Lake Okeechobee, would reduce the duration and frequency of both high and low water levels in Lake Okeechobee that are stressful to the lake's littoral ecosystems and cause large discharges from the lake that are damaging to the downstream estuary ecosystems.

The Integrated Delivery Schedule (IDS) provides an overall strategy for project planning, design, and construction of federal projects that are cost-shared with local sponsors as part of the South Florida Ecosystem Restoration Program. The IDS, required as part of the CERP Programmatic Regulations, is based on ecosystem needs, benefits, costs, and available funding. It helps restoration planners, stakeholders, and public focus on priorities, opportunities, and challenges, and provides a path forward to complete construction on previously authorized projects while outlining the next projects to undergo planning and design. The current project planning and anticipated benefits for LOCAR are consistent with the sequencing of projects in the IDS and included in the next generation of CERP project features to provide restoration benefits.

**Section 203 Feasibility Study.** SFWMD, as local sponsor to CERP, has prepared this LOCAR FS and Environmental Impact Statement (EIS). The SFWMD initiated the LOCAR FS in 2023 as the non-federal interest in response to Florida Governor's Executive Order 23-06. The goal of LOCAR is to construct Component A of CERP. Similar aboveground storage reservoirs are being constructed to the east, south, and west of Lake Okeechobee.

The SFWMD is preparing this FS pursuant to Section 203 of the WRDA of 1986, as amended, for submission to the Assistant Secretary of the Army for Civil Works (ASA[CW]). The Jacksonville District, USACE is the federal agency, acting on the SFWMD's behalf, and intends to prepare a National Environmental Policy Act (NEPA, Title 40 of the Code of Federal Regulations, Chapter V, Parts 1500 through 1508) EIS to support the ASA(CW) review of the FS. Section 203 authorizes non-federal interests to undertake FSs of proposed water resources development projects for submission to the ASA(CW). Upon approval of the SFWMD LOCAR FS by the Governing Board of the SFWMD and the ASA(CW), the recommended plan will be submitted to Congress for authorization.

LOCAR expands upon previously authorized projects and ongoing studies to continue progress towards achievement of the level of restoration envisioned for CERP. LOCAR is focused on aboveground water storage north of Lake Okeechobee. Since the original CERP planning was completed in 1999, new studies, policy guidance, data collection, pilot projects, and improvements in hydrologic systems modeling capabilities allowed for refining the knowledge base and approach in ecosystem restoration. This refined approach is used to maximize project benefits and reduce costs and risks to achieve the CERP goals.

The project area covers a portion of the Lake Okeechobee Watershed in Florida including Glades and Highlands Counties, along with the Seminole Tribe of Florida Brighton Reservation. The study area includes the project area in the Indian Prairie Basin, along with Lake Okeechobee and the Caloosahatchee and St. Lucie estuaries.

#### **Independent External Peer Review Process**

Independent, objective peer review is regarded as a critical element in ensuring the reliability of scientific analysis. SFWMD is conducting an Independent External Peer Review (IEPR) of the North of Lake Okeechobee Storage Reservoir Section 203 Study LOCAR FS (hereinafter: SFWMD LOCAR FS IEPR) which is being prepared for the USACE under the authority granted by Section 203 of the WRDA of 1986 (P.L. 99-662). As a 501(c)(3) non-profit science and technology organization, Battelle is independent, free from conflicts of interest (COIs), and meets the requirements for an Outside Eligible Organization (OEO) described in USACE (2021). Battelle has experience in establishing and administering peer review panels for USACE and was engaged to coordinate this SFWMD LOCAR IEPR. The IEPR was conducted following USACE and Office of Management and Budget (OMB) guidance described in USACE (2021) and OMB (2004). This final report presents the Final Panel Comments of the IEPR Panel (the Panel). Details regarding the IEPR (including the process for selecting panel members, the panel members' biographical information and expertise, and the charge submitted to the Panel to guide its review) are presented in appendices.

Based on the technical content of the decision documents and the overall scope of the project, Battelle identified potential candidates for the Panel in the following key technical areas: Civil Works planning/ economics, environmental/ecological evaluation, hydraulic engineering, and geotechnical engineering. Battelle screened the candidates to identify those most closely meeting the selection criteria and evaluated them for COIs and availability. SFWMD was given the list of final candidates to independently confirm that they had no COIs, and Battelle made the final selection of the four-person Panel.

The Panel received electronic versions of the decision documents (2,244 pages in total), along with a charge that solicited comments on specific sections of the documents to be reviewed. Following guidance provided in USACE (2021) and OMB (2004), SFWMD provided the charge questions, which were included in the draft and final Work Plans.

The SFWMD Project Delivery Team (PDT) briefed the Panel and Battelle during a kick-off meeting held via teleconference at the start of the review to provide the Panel an opportunity to ask questions of SFWMD and clarify uncertainties. Other than Battelle-facilitated teleconferences, there was no direct communication between the Panel and SFWMD during the peer review process. The Panel produced individual comments in response to the charge questions.

IEPR panel members reviewed the decision documents individually and produced individual comments in response to the charge questions. The panel members then met via teleconference with Battelle to review

key technical comments and reach agreement on the Final Panel Comments to be provided to SFWMD. Each Final Panel Comment was documented using a four-part format consisting of (1) a comment statement; (2) the basis for the comment; (3) the significance of the comment (high, medium/high, medium, medium/low, or low); and (4) recommendations on how to resolve the comment.

Overall, 14 Final Panel Comments were identified and documented. Of these, one has been identified as medium/high significance, seven have medium significance, five have medium/low significance, and one has low significance.

#### Results of the Independent External Peer Review

The panel members agreed on their "assessment of the adequacy and acceptability of the economic, engineering, and environmental methods, models, and analyses used" (USACE, 2021) in the SFWMD LOCAR FS review documents. Table ES-1 lists the Final Panel Comment statements by level of significance. The full text of the Final Panel Comments is presented in Section 4.2 of this report. The following summarizes the Panel's findings.

Based on the Panel's review, the report is well-written, comprehensive, and presents well supported engineering and environmental analysis and plan formulation. The report provided a balanced assessment of the economic, engineering, and environmental issues of the overall project; however, the Panel identified several elements of the project where additional analysis is warranted and places where clarification of project findings, objectives, and assumptions need to be documented or revised.

**Plan Formulation/Economics:** While the plan formulation process generally followed normal procedures of identifying a variety of alternatives and assessing them against the project objectives, the Panel is concerned whether the Recommended Plan will actually be actionable. Throughout the FS and Appendix E, there are repeated statements that SFWMD sought willing sellers for the purchase of the required acreage to implement the Recommended Plan. However, Appendix D indicates that there is a single corporate landowner who has indicated that they are not willing to sell. Without the property to build the reservoir on, the Recommended Plan will not be actionable as currently proposed. Given the time and cost it takes to go through other actions such as legal condemnation, the Panel is concerned about the ability of this plan to move forward.

Although stated as being a part of Appendix G LOCAR Benefit Model, the cost effectiveness and incremental cost analysis (CE/ICA) was not provided in the document. Therefore, the Panel could not assess the CE/ICA for risk, uncertainty, or accuracy during this review.

**Environmental:** The positive and negative effects of implementing LOCAR on the natural resources in Lake Okeechobee were thoroughly detailed, well documented, and consistent with the analyses used in other CERP projects. The Panel noted that the conversion of uplands to aquatic environment in each of the Alternatives represents a significant land use change that has not been accounted for during selection of the National Ecosystem Restoration (NER) Plan. The impacts on the habitats at the proposed reservoir sites should be expressed in terms of habitat units (HUs) lost or gained and should be added to the values in the FS to provide a more complete picture of the net HUs created from each alternative.

The Panel is also concerned about how the HUs are currently calculated. Appendix G states the combined performance measure (PM) score is multiplied "by 450,000 acres, as lake state conditions are considered to impact the entire lake" (page G-9). However, when discussing the benefits of LOCAR to

Lake Okeechobee within the FS, the discussion focuses on lake stages and how that impacts the vegetation in the lake's littoral zone and the wildlife that use this area. What is unclear is if changes to lake levels really impact the entire lake, therefore supporting the use of the entire 450,000 acres in the calculation of HUs or whether only the littoral zone should be used in that calculation.

Two additional topics that the Panel believes need further discussion in the EIS are environmental justice (EJ) and planning for identification and cleanup of hazardous, toxic, and radioactive wastes (HTRW). Appendix C states the project does not adversely affect any minority or low-income population. However, the EJ analysis does not appear to be based on currently accepted methodology for determining if an EJ population is present. The Panel also noted that activities conducted over the past 100 years in this area will likely have resulted in HTRWs being present in at least some of this land. Based on regional limitations on fish consumption, if left in the soil there is a likelihood of these chemicals ending up bioaccumulating in species targeted by recreational fishermen as has been experienced in other local areas including Lake Okeechobee.

**Engineering:** The hydraulic analysis and modeling done for the preliminary conceptual design of the perimeter and interior dams used the latest science, guidance, and state-of-the-art models. The Panel also noted that the seepage and stability analysis modeling is comprehensive. However, there were several instances where the Panel was concerned that assumptions used in the analysis of alternatives could be incorrect and potentially will result in an underestimation of costs or an inability to meet the expected benefits.

The Panel is concerned that some of the construction costs are underestimated. For example, based on real world experiences over the past several years, the fuel costs are underestimated. In another instance, bridge construction costs from 10 to 20 years ago have been presented but it is unclear how they have been used or adjusted to reflect current market costs. If not properly escalated, these costs could be a lot lower than incurred.

When reviewing the Regional Simulation Model BASINS (RSMBN) modeling the Panel identified that approximately 58% of the data used were from dry years while the more recent wet conditions represented only 42% of the data. As the period of record is biased towards drier weather conditions, it is possible that large Lake Okeechobee water conveyances to the LOCAR reservoir and releases to the St. Lucie and Caloosahatchee estuaries may have been underestimated and water shortage cutbacks may have been overestimated in the RSMBN modeling of the alternatives.

The Panel also noted that additional analyses of the constructability of the Recommended Plan should be conducted that are focused on the intermediate stages during construction. These intermediate stages often create greater stress conditions than the final design and generate unsafe situations. Therefore, it is important to analyze and address the constructability of the Recommended Plan as presented in the FS.

Table ES-1. Overview of 14 Final Panel Comments Identified by the SFWMD LOCAR FS IEPR Panel

No.	Final Panel Comment			
Significance – Medium/High				
1	The FS is unclear whether the Recommended Plan is actionable given that the acreage needed for this project is owned by a single corporate landowner who has indicated they are not willing to sell.			
Significance – Medium				
2	The effects of changes to the habitats at the proposed project and alternative sites were not included in calculating the alternative's contribution to the NER plan.			
3	Construction-associated costs related to sheetpile dewatering and bridge construction are underestimated.			
4	Evidence that supports multiplying the PM score by the acreage of the entire lake was not provided.			
5	The FS, Annexes, and Appendices do not identify if there are any minority or low-income populations present in the study area.			
6	The FS, Annexes, and Appendices do not provide a plan for remediating the LOCAR Feature (reservoir) soils to reduce HTRW from entering the water column once the reservoir is constructed.			
7	Use of the 1965 to 2016 period of record in the RSMBN modeling potentially biased the results towards drier weather conditions than what is likely to occur in the LOCAR project life.			
8	The constructability of the Recommended Plan needs to be analyzed and addressed.			
Significance – Medium/Low				
9	The cumulative effects analysis for listed species impacted by the construction of the reservoir, as described in Annex A, is not sufficiently developed.			
10	It is unclear whether the Recommended Plan meets the project objective of "increasing the availability of the water supply to existing legal water users of Lake Okeechobee commensurate with improving Lake Okeechobee ecology."			

Table ES-1. Overview of 14 Final Panel Comments Identified by the SFWMD LOCAR FS IEPR Panel (continued)

No.	Final Panel Comment			
11	An evaluation of the performance of reservoir geometry, dam geometry, and reservoir water levels against risk and uncertainty from seiche has not been assessed.			
12	Documentation that the proposed 12-inch thick soil cement layer on the water side and crest of the dam embankment will withstand 10-foot wave heights was not provided.			
13	No explanation of the application of USACE Institute for Water Resources (IWR) Planning Suite CE/ICA is provided in the study documents.			
Significance – Low				
14	It is unclear why the sensitivity analysis of a previous version of the Recommended Plan is being used to evaluate the effects of changing pool elevation and the top of embankment elevation rather than the current version.			



This page is intentionally left blank.

## **Table of Contents**

		Page
Exe	cutive Summary	i
1.	INTRODUCTION	1
2.	PURPOSE OF THE IEPR	3
3.	METHODS FOR CONDUCTING THE IEPR	3
4.	RESULTS OF THE IEPR	4
	4.1 Summary of Final Panel Comments	4
	4.2 Final Panel Comments	6
5.	REFERENCES	24
App	endix A. IEPR Process for the SFWMD LOCAR FS Project	
Арр	endix B. Identification and Selection of IEPR Panel Members for the SFWMD LOC	CAR FS Project
Арр	endix C. Final Charge for the SFWMD LOCAR FS IEPR	·
List	t of Tables	
		Page
Tab	le ES-1. Overview of 14 Final Panel Comments Identified by the	vi

### LIST OF ACRONYMS

ASA(CW) Assistant Secretary of the Army for Civil Works

ATR Agency Technical Review

BDR Bridge Development Report

**C&SF** Central and Southern Florida

CE/ICA Cost Effectiveness/Incremental Cost Analysis

**CEPP** Central Everglades Planning Project

CEQ Council on Environmental Quality

**CERP** Comprehensive Everglades Restoration Plan

CFS Cubic Feet Per Second

COI Conflict of Interest

**EA** Environmental Assessment

EFH Essential Fish Habitat
EJ Environmental Justice

ElS Environmental Impact Statement

**EPA** U.S. Environmental Protection Agency

ER Engineer Regulation

**ERDC** Engineer Research and Development Center

FEMA Federal Emergency Management Agency

FS Feasibility Study

**H&H** Hydrologic and Hydraulic

HTRW Hazardous, Toxic, and Radioactive Wastes

HU Habitat Unit

IDS Integrated Delivery Schedule

IEPR Independent External Peer Review

IWR Institute for Water Resources

Locar Lake Okeechobee Component A Reservoir

MCACES Micro-Computer Aided Cost Estimating System

NEPA National Environmental Policy Act

NER National Ecosystem Restoration

O&M Operation and Maintenance

#### SFWMD LOCAR FS IEPR | Final IEPR Report

OEO Outside Eligible Organization

OMB Office of Management and Budget

PED Pre-Construction Engineering and Design

PDT Project Delivery Team

PM Performance Measure

**RSMBN** Regional Simulation Model BASINS

SFWMD South Florida Water Management District

TBD To Be Determined

**USACE** United States Army Corps of Engineers

**USFWS** United States Fish and Wildlife Service

WRDA Water Resources Development Act



This page is intentionally left blank.

#### 1. INTRODUCTION

The south Florida ecosystem includes the Everglades, which encompasses 18,000 square miles from Orlando to the Florida Reef Tract. Everglades National Park (the largest national park east of the Mississippi River, comprising a significant portion of the greater Everglades Ecosystem) is a World Heritage Site, an International Biosphere Preserve and a Wetland of International Importance. The Everglades and the south Florida ecosystem are affected by many factors such as competing demands for recreation, development, and natural and commercial resources and include 68 federally listed threatened and endangered plants and animals.

The Central and Southern Florida (C&SF) project, authorized by Congress in 1948, expanded the existing network of canals, levees, water storage areas and water control structures in south Florida. Project objectives include flood control, regional water supply, prevention of saltwater intrusion, water supply to Everglades National Park, preservation of fish and wildlife, recreation and navigation. While fulfilling these objectives, the project has had unintended adverse effects on the natural environment by disrupting the pre-existing hydrologic regime of the Everglades and south Florida ecosystem. As a result, in 1996, the U.S. Army Corps of Engineers (USACE), in conjunction with the South Florida Water Management District (SFWMD), was directed to develop a comprehensive plan to restore, preserve and protect the south Florida ecosystem while providing for other water-related needs of the region such as water quality and flood protection. The resulting plan was submitted to Congress on July 1, 1999, and consists of proposed structural and operational modifications to the C&SF project.

The recommended plan, identified as the Comprehensive Everglades Restoration Plan (CERP), was approved to provide a framework for the restoration of the natural system under Section 601 of the Water Resources Development Act of 2000. The plan, as documented in the Comprehensive Review Study (Yellow Book), consists of 68 different components that work together, to restore, preserve and protect the south Florida ecosystem while providing for other water-related needs of the region. The CERP components will be implemented over an approximate 40-year period. Together, these components will benefit the ecological function of more than 2.4 million acres of the south Florida ecosystem by improving and/or restoring the proper quantity, quality, timing and distribution of water in the natural system while also addressing other concerns such as urban and agricultural water supply and maintaining existing levels of flood protection. The CERP intends to achieve more natural flows by re-directing current flows that go straight to tide, to a more restored flow of water that is distributed throughout the system similar to the pre-drainage conditions.

Since 2000, much progress has been made. Construction has begun on the first generation of CERP projects authorized by Congress. These include the Picayune Strand Restoration, Indian River Lagoon South, and C-44 Reservoir and Stormwater Treatment Area projects. Congressional authorization has been received for the second generation of CERP projects, including Biscayne Bay Coastal Wetlands-Phase 1, Caloosahatchee River (C-43) West Basin Storage Reservoir, and C-111 Spreader Canal Western Project, which are already under construction or are operational, and the Broward County Water Preserve Areas project, which is currently being designed. The Central Everglades Planning Project (CEPP) was authorized in 2016 and construction of the Everglades Agriculture Area Reservoir began in February 2023. All of these CERP projects contribute significant ecological benefits to the system and specific regional habitats in which they are located. Although substantial progress has been made through the previously authorized projects, additional storage features north of Lake Okeechobee are needed to achieve CERP goals.

CERP Component A. The Lake Okeechobee Component A Reservoir Feasibility Study (LOCAR FS), or Component A in the Yellow Book, is included in CERP, which was approved by Congress as a framework for the restoration of the natural system under Section 601 of Water Resources Development Act (WRDA) of 2000. CERP, as documented in the 1999 Restudy, consists of 68 components. The purpose of Component A is to detain water in a 200,000 acre-foot aboveground storage reservoir during wet periods for later use during dry periods to Lake Okeechobee. Increased storage capacity, north of Lake Okeechobee, would reduce the duration and frequency of both high and low water levels in Lake Okeechobee that are stressful to the lake's littoral ecosystems and cause large discharges from the lake that are damaging to the downstream estuary ecosystems.

The Integrated Delivery Schedule (IDS) provides an overall strategy for project planning, design, and construction of federal projects that are cost-shared with local sponsors as part of the South Florida Ecosystem Restoration Program. The IDS, required as part of the CERP Programmatic Regulations, is based on ecosystem needs, benefits, costs, and available funding. It helps restoration planners, stakeholders, and public focus on priorities, opportunities, and challenges, and provides a path forward to complete construction on previously authorized projects while outlining the next projects to undergo planning and design. The current project planning and anticipated benefits for LOCAR are consistent with the sequencing of projects in the IDS and included in the next generation of CERP project features to provide restoration benefits.

Section 203 Feasibility Study. SFWMD, as local sponsor to CERP, has prepared this LOCAR FS and Environmental Impact Statement (EIS). The SFWMD initiated the LOCAR FS in 2023 as the non-federal interest in response to Florida Governor's Executive Order 23-06. The goal of LOCAR is to construct Component A of CERP. Similar aboveground storage reservoirs are being constructed to the east, south, and west of Lake Okeechobee.

The SFWMD is preparing this FS pursuant to Section 203 of the WRDA of 1986, as amended, for submission to the Assistant Secretary of the Army for Civil Works (ASA[CW]). The Jacksonville District, USACE is the federal agency, acting on the SFWMD's behalf, and intends to prepare a National Environmental Policy Act (NEPA, Title 40 of the Code of Federal Regulations, Chapter V, Parts 1500 through 1508) EIS to support the ASA(CW) review of the FS. Section 203 authorizes non-federal interests to undertake feasibility studies of proposed water resources development projects for submission to the ASA(CW). Upon approval of the SFWMD LOCAR FS by the Governing Board of the SFWMD and the ASA(CW), the recommended plan will be submitted to Congress for authorization.

LOCAR expands upon previously authorized projects and ongoing studies to continue progress towards achievement of the level of restoration envisioned for CERP. LOCAR is focused on aboveground water storage north of Lake Okeechobee. Since the original CERP planning was completed in 1999, new studies, policy guidance, data collection, pilot projects, and improvements in hydrologic systems modeling capabilities allowed for refining the knowledge base and approach in ecosystem restoration. This refined approach is used to maximize project benefits and reduce costs and risks to achieve the CERP goals.

The project area covers a portion of the Lake Okeechobee Watershed in Florida including Glades and Highlands Counties, along with the Seminole Tribe of Florida Brighton Reservation. The study area includes the project area in the Indian Prairie Basin, along with Lake Okeechobee and the Caloosahatchee and St. Lucie estuaries.

Independent, objective peer review is regarded as a critical element in ensuring the reliability of scientific analysis. The objective of the work described here was to conduct an Independent External Peer Review (IEPR) of the North of Lake Okeechobee Storage Reservoir Section 203 Study LOCAR FS (hereinafter: SFWMD LOCAR FS IEPR) in accordance with procedures described in the Department of the Army, USACE, Engineer Regulation (ER) *Civil Works Review Policy* (ER 1165-2-217) (USACE, 2021) and the Office of Management and Budget (OMB), *Final Information Quality Bulletin for Peer Review* (OMB, 2004). Supplemental guidance on evaluation for conflicts of interest (COIs) was obtained from the *Policy on Committee Composition and Balance and Conflicts of Interest for Committees Used in the Development of Reports* (The National Academies, 2003).

This final report presents the Final Panel Comments of the IEPR Panel (the Panel) on the existing engineering, economic, environmental, and plan formulation analyses contained in the SFWMD LOCAR FS review documents (Section 4). Appendix A describes in detail how the IEPR was planned and conducted, including the schedule followed in executing the IEPR. Appendix B provides biographical information on the IEPR panel members and describes the method Battelle followed to select them. Appendix C presents the final charge to the IEPR panel members for their use during the review; the final charge was submitted to SFWMD in the final Work Plan according to the schedule listed in Table A-1.

#### 2. PURPOSE OF THE IEPR

To ensure that documents USACE relies upon to make decisions are supported by the best scientific and technical information, USACE has implemented a peer review process that uses IEPR to complement the Agency Technical Review, as described in USACE (2021). This process is also required to be implemented to project documents prepared under authorization of Section 203 of the WRDA.

In general, the purpose of peer review is to strengthen the quality and credibility of the SFWMD-developed decision documents for water resource projects in support of the USACE Civil Works program. IEPR provides an independent assessment of the engineering, economic, environmental, and plan formulation analyses of a project study. In particular, IEPR addresses the technical soundness of the project study's assumptions, methods, analyses, and calculations and identifies the need for additional data or analyses to make a good decision regarding implementation of alternatives and recommendations.

In this case, the IEPR of the SFWMD LOCAR FS was conducted and managed using contract support from Battelle, which is an Outside Eligible Organization (OEO) (as defined by ER 1165-2-217). Battelle, a 501(c)(3) organization under the U.S. Internal Revenue Code, has experience conducting IEPRs for USACE, for state and local agencies, and for industrial clients. Prior to contracting for the SFWMD LOCAR IEPR, Battelle completed an internal organizational COI screening to ensure that Battelle was free from COIs before conducting the IEPR.

#### 3. METHODS FOR CONDUCTING THE IEPR

The methods used to conduct the IEPR are briefly described in this section; a detailed description can be found in Appendix A. The IEPR was completed in accordance with established due dates for milestones and deliverables as part of the final Work Plan; the due dates are based on the award/effective date and the receipt of review documents.

Battelle identified, screened, and selected four panel members to participate in the IEPR based on their expertise in the following disciplines: Civil Works planning/economics, environmental/ecological evaluation, hydraulic engineering, and geotechnical engineering. The Panel reviewed the SFWMD LOCAR FS documents and produced 14 Final Panel Comments in response to 12 charge questions provided by SFWMD for the review. This charge also included two overview questions added by Battelle, for a total of 14 questions. Battelle instructed the Panel to develop the Final Panel Comments using a standardized four-part structure:

- 1. Comment Statement (succinct summary statement of concern)
- 2. Basis for Comment (details regarding the concern)
- 3. Significance (high, medium/high, medium, medium/low, or low; in accordance with specific criteria for determining level of significance)
- 4. Recommendation(s) for Resolution (at least one implementable action that could be taken to address the Final Panel Comment).

Battelle reviewed all Final Panel Comments for accuracy, adherence to USACE regulations (ER 1165-2-217), and completeness prior to determining that they were final and suitable for inclusion in the Final IEPR Report. There was no direct communication between the Panel and SFWMD during the preparation of the Final Panel Comments. The Panel's findings are summarized in Section 4.1; the Final Panel Comments are presented in full in Section 4.2.

#### 4. RESULTS OF THE IEPR

This section presents the results of the IEPR. A summary of the Panel's findings and the full text of the Final Panel Comments are provided.

#### 4.1 Summary of Final Panel Comments

The panel members agreed on their "assessment of the adequacy and acceptability of the economic, engineering, and environmental methods, models, and analyses used" (USACE, 2021) in the SFWMD LOCAR FS review documents. The following summarizes the Panel's findings.

Based on the Panel's review, the report is well-written, comprehensive, and presents well supported engineering and environmental analysis and plan formulation. The report provided a balanced assessment of the economic, engineering, and environmental issues of the overall project; however, the Panel identified several elements of the project where additional analysis is warranted and places where clarification of project findings, objectives, and assumptions need to be documented or revised.

Plan Formulation/Economics: While the plan formulation process generally followed normal procedures of identifying a variety of alternatives and assessing them against the project objectives, the Panel is concerned whether the Recommended Plan will actually be actionable. Throughout the FS and Appendix E, there are repeated statements that SFWMD sought willing sellers for the purchase of the required acreage to implement the Recommended Plan. However, Appendix D indicates that there is a single corporate landowner who has indicated that they are not willing to sell. Without the property to build the reservoir on, the Recommended Plan will not be actionable as currently proposed. Given the time and cost it takes to go through other actions such as legal condemnation, the Panel is concerned about the ability of this plan to move forward.

Although stated as being a part of Appendix G LOCAR Benefit Model, the cost effectiveness and incremental cost analysis (CE/ICA) was not provided in the document. Therefore the Panel could not assess the CE/ICA for risk, uncertainty, or accuracy during this review.

Environmental: The positive and negative effects of implementing LOCAR on the natural resources in Lake Okeechobee were thoroughly detailed, well documented, and consistent with the analyses used in other CERP projects. The Panel noted that the conversion of uplands to aquatic environment in each of the Alternatives represents a significant land use change that has not been accounted for during selection of the National Ecosystem Restoration (NER) Plan. The impacts on the habitats at the proposed reservoir sites should be expressed in terms of habitat units (HUs) lost or gained and should be added to the values in the FS to provide a more complete picture of the net HUs created from each alternative.

The Panel is also concerned about how the HUs are currently calculated. Appendix G states the combined performance measure (PM) score is multiplied "by 450,000 acres, as lake state conditions are considered to impact the entire lake" (page G-9). However, when discussing the benefits of LOCAR to Lake Okeechobee within the FS, the discussion focuses on lake stages and how that impacts the vegetation in the lake's littoral zone and the wildlife that use this area. What is unclear is if changes to lake levels really impact the entire lake therefore supporting the use of the entire 450,000 acres in the calculation of HUs or whether only the littoral zone should be used in that calculation.

Two additional topics that the Panel believes need further discussion in the EIS are environmental justice (EJ) and planning for identification and cleanup of hazardous, toxic, and radioactive wastes (HTRW). Appendix C states the project does not adversely affect any minority or low-income population. However, the EJ analysis does not appear to be based on currently accepted methodology for determining if an EJ population is present. The Panel also noted that activities conducted over the past 100 years in this area will likely have resulted in HTRWs being present in at least some of this land. Based on regional limitations on fish consumption, if left in the soil there is a likelihood of these chemicals ending up bioaccumulating in species targeted by recreational fishermen as has been experienced in other local areas including Lake Okeechobee.

Engineering: The hydraulic analysis and modeling done for the preliminary conceptual design of the perimeter and interior dams used the latest science, guidance, and state-of-the-art models. The Panel also noted that the seepage and stability analysis modeling is comprehensive. However, there were several instances where the Panel was concerned that assumptions used in the analysis of alternatives could be incorrect and potentially will result in an underestimation of costs or an inability to meet the expected benefits.

The Panel is concerned that some of the construction costs are underestimated. For example, based on real world experiences over the past several years, the fuel costs are underestimated. In another instance, bridge construction costs from 10 to 20 years ago have been presented but it is unclear how they have been used or adjusted to reflect current market costs. If not properly escalated, these costs could be a lot lower than incurred.

When reviewing the Regional Simulation Model BASINS (RSMBN) modeling the Panel identified that approximately 58% of the data used were from dry years while the more recent wet conditions represented only 42% of the data. As the period of record is biased towards drier weather conditions, it is possible that large Lake Okeechobee water conveyances to the LOCAR reservoir and releases to the St.

Lucie and Caloosahatchee estuaries may have been underestimated and water shortage cutbacks may have been overestimated in the RSMBN modeling of the alternatives.

The Panel also noted that additional analyses of the constructability of the Recommended Plan should be conducted that are focused on the intermediate stages during construction. These intermediate stages often create greater stress conditions than the final design and generate unsafe situations. Therefore, it is important to analyze and address the constructability of the Recommended Plan as presented in the FS.

#### 4.2 Final Panel Comments

This section presents the full text of the Final Panel Comments prepared by the IEPR panel members.

The FS is unclear whether the Recommended Plan is actionable given that the acreage needed for this project is owned by a single corporate landowner that has indicated they are not willing to sell.

#### **Basis for Comment**

The FS and Appendix E Plan Formulation Screening repeatedly state that SFWMD sought willing sellers for the purchase of the required acreage to implement the Recommended Plan. These statements can be found in FS Sections 4.1.2 Acceptability, 4.3.4 Other Social Effects Table 4-26, and Section 7.4 Compliance with Florida Statutes. In Appendix E Section E.4.2.7 Private Property, it states "The presence of privately owned land was not a reservoir siting constraint. However, public scoping response did highlight concerns about private property ownership. The SFWMD identified willing landowners for potential reservoir locations to minimize concerns" (page E-14).

However, Appendix D Real Estate Section D.22 Attitude of Landowners states

As the single landowner of the acreage needed for this project, the corporate owner has indicated that they are not willing to sell this portion of their much larger contiguous land holdings at market value. Therefore, condemnation proceedings will likely be required to acquire the lands.

The statements throughout the FS and Appendix E contradict the statement within Appendix D and raise concerns as to whether the Recommended Plan is actionable as currently proposed.

#### Significance – Medium/High

A single landowner holding all of the acreage required for the project not being willing to sell is a major issue that has a strong probability of influencing the ability to implement the Recommended Plan.

#### **Recommendations for Resolution**

- 1. Please clarify throughout the FS and Appendices whether the Recommended Plan relies solely on property that will not be sold willingly by landowners.
- 2. Initiate legal condemnation proceedings to determine cost and schedule impacts to the project.

The effects of changes to the habitats at the proposed project and alternative sites were not included in calculating the alternative's contribution to the NER plan.

#### **Basis for Comment**

As stated in ER 1105-2-100, the USACE uses NER benefits to compare alternatives and select plans for ecosystem restoration projects. Using HUs to demonstrate the benefits of taking no action and the three alternatives, the FS provides a detailed description and justification for selecting the NER Plan. However, the effect of converting uplands to an aquatic environment at the sites of the proposed reservoir described in the alternatives should be a factor in selecting the NER Plan.

The conversion of 13,000 acres (Alternative 1), 20,500 acres of land (Alternative 2), or 14,900 acres (Alternative 3) from uplands to an aquatic environment represents a significant land use change. The importance of this change is due, in part, to the loss of habitat for federal- and state-listed species that will result from implementing any of the LOCAR alternatives. Neither the FS nor Appendix G addressed the effect of converting such a large area of uplands to an aquatic environment when selecting a NER Plan.

The impacts on the habitats at the proposed reservoir sites can be expressed in terms of HUs. The HUs lost or gained can be added to the values in the FS to provide a more complete picture of the net HUs created from each alternative.

#### Significance - Medium

The results of including the HUs gained/lost from constructing the reservoir could result in a different alternative being selected and/or determining that additional alternatives should be considered.

#### **Recommendations for Resolution**

- 1. Calculate the HUs lost/gained at the proposed project site for each alternative and update the FS, Annexes, and Appendices.
- 2. Reevaluate the alternatives to determine if Alternative 1 should remain the NER Plan.

#### **Literature Cited**

USACE (2000). Planning – Planning Guidance Notebook. Engineer Regulation (ER) 1105-2-100. Department of the Army, U.S. Army Corps of Engineers, Washington, D.C. April 22.

Construction associated costs related to sheetpile dewatering and bridge construction are underestimated.

#### **Basis for Comment**

Appendix B presents the cost estimates for the Recommended Plan. As stated in Section B.1, the primary goal is to present a total project cost (i.e., construction and non-construction cost) for the Recommended Plan, in today's dollars, for project justification/authorization. Additionally, the total project cost summary sheet calculates a fully funded estimate (escalated for inflation through project completion) for budgeting purposes. The intent of these costing efforts is to produce a final product (i.e., cost estimate) that is reliable and accurate and that supports the definition of the government's and the non-federal sponsor's obligations based on the current design plan.

Appendix B.2.4 presents the contracting plan which breaks down the project into 8 separate construction contracts (Contract 1 through 8). Appendix B Attachment 1 – Quantity Take-offs includes quantity calculations currently developed for use in the estimate for all the contracts, sorted by proposed feature. These quantities include assumptions and sources of data used for the cost development (MCACES Summary Printout in Attachment 3 which includes all the unit costs). Under Structure PS-1: 1,500 CFS Diesel Electric Pump Station, the sheetpile dewatering assumes 20 ft deep for dewatering and 40 ft deep for the sheetpile. The number of dewatering pumps for the sheetpile dewatering is stated as TBD (interpreted as "to be determined"). The fuel unit cost used for off-road supply is \$3.89/gal. Based on our recent experience with Orlando International Airport and Brightline Highspeed Rail construction projects in 2019-2020 and Patrick Space Force Base in 2023, the above cited fuel unit cost is underestimated. Item 01 09 01 01 01 on Page 3 of Attachment 3 indicates a dewatering duration of 500 days, which translates into using 4-6" pumps for dewatering pumping and a fuel burn rate of approximately 0.5 gal/hr/pump, which is an underestimation of fuel consumption and thus the estimated fuel cost. The pump and hose rental cost of \$660/day may be fair but the estimate does not include any installation cost which is likely to be a significant factor. The above dewatering cost estimate is repeated for all other applicable Contracts. Therefore, the dewatering cost for the Recommended Plan is underestimated. This may be compounded with the long duration of the tentative project schedule spanning over 7 years (2024 to 2031).

In Appendix B Attachment 1 – Quantity Take-offs under Feature of Work: Bridges SFWMD has included what appears to be pages from a document titled Structures Design Guidelines Topic No. 625-020-018, Chapter 9 – BDR Cost Estimating from January 2023. This appears to be a Florida Department of Transportation document. Sections 9.3.1 through 9.3.5 within these pages present the unit cost for various types of bridges and slabs based on historical projects in the general geographical area. As listed in the tables in these sections, the letting dates of these projects vary from 1997 to 2012 with at least half of the projects' letting dates being more than 20 years old (1997 to 2002) and the other half having letting dates more than 10 years old (2007 to 2012). Even the cast-in-place flat slab projects in Section 9.3.5 had letting dates more than 10 years old. Currently, there is no explanation as to how this information was used or whether any sort of escalation due to inflation, etc. has been applied. Considering the age of these projects, the prepared estimated cost may be underestimated.

#### Significance - Medium

Some of the assumptions in planning level cost estimates for the construction phase are based on old data and likely underestimate the actual needs of the project during construction.

#### **Recommendation for Resolution**

- Adjust the fuel and operation cost upwards considering the extraneous conditions
  experienced in the recent past. Revisit the quantity takeoff for dewatering and quantify (to the
  best possible) more realistic dewatering cost.
- 2. Consider using unit costs from more recent projects and adjust for the extraneous conditions that were experienced in the recent past.

Evidence that supports multiplying the PM score by the acreage of the entire lake was not provided.

#### **Basis for Comment**

Appendix G Benefit Model, Section G.3.2 describes the Lake Okeechobee HU calculation stating "3) Calculate HUs—multiply the combined PM score by 450,000 acres, as lake stage conditions are considered to impact the entire lake" (page G-9).

When discussing the benefits of LOCAR to Lake Okeechobee, the discussion focuses on lake stages and how that impacts the vegetation in the lake's littoral zone and the wildlife that use this area. Other CERP projects that impact the lake also focus on changes in vegetation along the shoreline and how this affects wildlife. It is the lake's stage that is the primary factor related to the ecological functioning of the lake.

Calculating the PM score is based on lake stage, and lake stage is of most concern in the littoral zone. This is the habitat that matters when calculating HUs for the lake. To understand if changes to lake level in the open water portion have an impact on the species found in this area, some data and analysis of the data are needed. Appendix G does not provide evidence to support how lake stages are considered to impact the entire lake when calculating HUs.

#### Significance - Medium

If justification for using the entire lake area when calculating HUs is not provided, the HUs generated for the alternatives will need to be revised and potentially would result in significantly different outcomes.

#### **Recommendations for Resolution**

1. Provide evidence that lake stage conditions are considered to impact the entire lake, thus supporting using the lake's entire acreage when calculating HUs.

OR

2. Recalculate HUs for the lake based on using the acreage in the littoral zone.

The FS, Annexes, and Appendices do not identify if there are any minority or low-income populations present in the study area.

#### **Basis for Comment**

By not defining if there are recognized minority or low-income populations, the EJ analysis is incomplete. The FS states, "As displayed in Figure 4-3 and listed in Table 4-20 through Table 4-24, communities with people of color and low-income populations are in the Study Area." These tables provide information on the percentage of minority and low-income populations but never state if any Block Groups or Highlands County have minority or low-income populations based on the accepted definition of a minority or low-income population for an EJ analysis.

Two reports provide the best guidance on defining a minority and low-income population for an EJ analysis and how to determine if a minority or low-income population is present in a designated area. The 1997 Environmental Justice Guidance Under the National Environmental Policy Act (EJ Guidance, CEQ, 1997) report from the CEQ describes procedures for assessing if a minority or low-income population is present.

Guidance in the 1997 EJ report specifies that low-income populations are to be identified using the annual statistical poverty threshold from USCB Current Population Reports Series P-60 on Income and Poverty. Many agencies define a low-income population as twice the poverty rate using the poverty threshold. The FS does not articulate the difference between a low-income population and those living in poverty.

The 2016 report, Promising Practices for EJ Methodologies in NEPA Reviews (Promising Practices), prepared by the Federal Interagency Working Group on Environmental Justice & NEPA Committee (Working Group), recommends using multiple methods to determine if minority or low-income populations are present in the area being studied (Working Group, 2016). The report also provides specific guidance on how to conduct the analyses. Numerous federal agencies support using these reports when determining if minority or low-income populations are present in a project area.

Last, the text in Appendix C suggests that EPA's tool, EJScreen, was used in the EJ analysis. However, no explanation or details are provided in the text that explains the EJScreen or how it was used to identify minority or low-income populations. The only mention of EJScreen is as a reference in Appendix C.

#### Significance - Medium

Analysis of EJ issues is a requirement of NEPA that must be met for every project. A lack of an EJ assessment can result in an incomplete report determination.

#### **Recommendations for Resolution**

1. Implement the analyses described in the Promising Practices report to identify if there are any minority or low-income populations present that would require an EJ analysis.

2. To demonstrate that the proper methods were used to identify minority and low-income populations, include a discussion of EJScreen, how it was used in the EJ analysis, and the results of the EJScreen report.

#### **Literature Cited**

Council on Environmental Quality (CEQ). (1997). Environmental Justice. Guidance Under the National Environmental Policy Act. <a href="https://www.epa.gov/sites/default/files/2015-02/documents/ej\_guidance\_nepa\_ceq1297.pdf">https://www.epa.gov/sites/default/files/2015-02/documents/ej\_guidance\_nepa\_ceq1297.pdf</a>

Federal Interagency Working Group on Environmental Justice & NEPA Committee. (Working Group). (2016). Promising Practices for EJ Methodologies in NEPA reviews. <a href="https://www.epa.gov/sites/default/files/2016-08/documents/nepa">https://www.epa.gov/sites/default/files/2016-08/documents/nepa</a> promising practices document 2016.pdf

The FS, Annexes, and Appendices do not provide a plan for remediating the LOCAR Feature (reservoir) soils to reduce HTRW from entering the water column once the reservoir is constructed.

#### **Basis for Comment**

Table 2-7 of the FS recognizes that "Lands potentially used for this Project are likely to have a past or present agricultural land use. Activities conducted over the past 100 years will likely have resulted in HTRWs being present on some of this land. State and federal databases include information on known HTRW contamination sites." The FS project team confirmed that a Phase I Environmental Site Assessment has not been completed on any portion of the project site since 1999. The FS notes, "Phase I and II environmental site assessments will be used to identify unknown HTRW sites and test cultivated areas for the presence of residual agricultural chemicals." While this is the appropriate step before the LOCAR Feature is constructed, the FS and related documents do not describe how the project site will be remediated or what alternative plans may exist if the preferred site is too contaminated to use.

If the LOCAR feature is constructed and the contaminants in the soil are not removed before construction, these chemicals could become suspended in the water, where they could become available for organisms in the reservoir and possibly accumulate in species occupying higher trophic levels of the food web.

#### Significance - Medium

High levels of HTRWs could accumulate in species targeted by recreational fishermen and women, resulting in adverse health issues for some people and causing the issuance of "do not consume" warnings. Also, some federally listed species could accumulate elevated levels of HTRWs from feeding on species living in the reservoir.

#### **Recommendations for Resolution**

- 1. Conduct studies to identify the levels of HTRWs in the soil at the proposed project site and their potential to become suspended in the reservoir's water.
- 2. Determine the effort needed to remediate the soils to reduce HTRWs to a level that will not create potential health hazards for people or species.
- 3. Develop an alternative to the project site if it is unusable due to excessively high levels of HTRWs.

Use of the 1965 to 2016 period of record in the RSMBN modeling potentially biased the results towards drier weather conditions than what is likely to occur in the LOCAR project life.

#### Basis for Comment

The SFWMD RSMBN used a 52-year period (1965 to 2016) of climatological inputs (rainfall and evapotranspiration) to simulate in a regional setting the inflows to, outflows from, and operations of the LOCAR reservoir. The FS states "the period of simulation (i.e., 1965 to 2016) used for the LOCAR hydrologic modeling encompasses a wide range of historical climatologic and meteorologic conditions that are representative of central and south Florida hydrology" (FS, Page 5-19). However, the period of record from 1965 to 2016 contains a hydrologically much drier first 30 years from 1965 to 1994, than the next 22 years from 1995 to 2016. This later period had more precipitation, more tropical storms, and many more high-runoff years into Lake Okeechobee. In addition, FS Appendix H Annex H states that Florida experienced generally wetter normal conditions since the early 1990s (page H-26).

As the period of record is biased towards drier weather conditions, it is possible that large Lake Okeechobee water conveyances to the LOCAR reservoir and releases to the St. Lucie and Caloosahatchee estuaries may have been underestimated and water shortage cutbacks may have been overestimated in the RSMBN modeling of the alternatives. The FS does not provide how the 58% dry and 42% wet characteristics of the period of record affected benefits and cost estimates for the Recommended Plan. Also, the FS does not provide how a more evenly distributed period of record between dry and wet years would have affected flood control and water supply benefits for the alternatives. It might be possible that a RSMBN modeling using a period of record that evenly has dry and wet years will provide larger flood control and water supply benefits than the period 1965 to 2016.

The modeled period of record likely does not represent the future and long-term dry and wet year conditions during the life of the LOCAR reservoir project.

#### Significance - Medium

Using a model biased towards drier years than have been experienced in the last 25 years or more is a potential risk of the Recommended Plan not meeting the stated benefits.

#### **Recommendations for Resolution**

- 1. Document in the FS the potential effects of wetter years than modeled using the period of record (1965 to 2016) on:
  - a) Lake Okeechobee water conveyances to the LOCAR reservoir
  - b) releases to the St. Lucie and Caloosahatchee estuaries
  - c) water shortage cutbacks
  - d) flood control.

2. State in the FS how benefits for the Recommended Plan would change if a more evenly distributed period of record between dry and wet years was used instead of the period 1965 to 2016.

The constructability of the Recommended Plan needs to be analyzed and addressed.

#### **Basis for Comment**

Appendices A.7 through A.9 present the geotechnical considerations for construction including preliminary design parameters for LOCAR construction and seepage and stability analyses of the Recommended Plan. Sections A.8.3.2, A.8.4.2, A.8.4.3, and A.9 appropriately use the final design conditions which are essential to the analysis. However, an analysis of the intermediate conditions reaching the construction of the final design is missing.

In other words, constructability or practicality of constructing the design structures for the project is not presented. The constructability of the Recommended Plan needs to be analyzed and addressed for each of the eight contracts documented in the LOCAR FS. It needs a detailed discussion on the safety factors during the intermediate stages of the construction phase for each contract. This will provide not only credibility of the project design but also critical information to the potential contractors to better control the construction cost and implementation strategy.

It is important to note that intermediate stages during construction often create greater stress conditions and generate unsafe situations than the final design. It is therefore important to analyze and address the constructability of the Recommended Plan as presented in the FS.

#### Significance - Medium

Understanding the stress conditions and unsafe situations that may occur during the intermediate stages of construction will determine if there are any unexpected risks to final project completion.

#### **Recommendation for Resolution**

- 1. List the critical stages of the construction phase for each contract (sub-project) and perform engineering analyses of each stage of each contract.
- 2. Document the analyses and associated results demonstrating the constructability of the project.
- 3. Provide the constructability analyses results to each potential contractor during the construction bid process.

The cumulative effects analysis for listed species impacted by the construction of the reservoir, as described in Annex A, is not sufficiently developed.

#### **Basis for Comment**

Annex A describes the "Harm Resulting from Habitat Loss" for each listed species that is or may be found within the area for the proposed reservoir. This section of the Annex lists large tracts of habitat loss for several species (e.g., 7,567 acres for the caracara, 7,534 acres for the Florida grasshopper sparrow, and 9,502 acres for the Eastern indigo snake).

The cumulative effects analysis concludes that the cumulative effects will result in populations of listed species being maintained in the future and, for some species, increasing their habitat. While this may be correct, the cumulative effects analysis does not provide sufficient quantitative details to support the conclusions. Details of the acres of habitat lost/gained for listed species from past and present projects and predictions of habitat gained/lost for future projects listed in Annex A should be available.

Summarizing these acreages in a table would provide a realistic estimate of the cumulative habitat changes for listed species that the proposed action and past, present, and future projects will impact. This additional analysis could reveal currently unknown impacts (positive and negative) on the acres of habitat for the listed species.

# Significance - Medium/Low

Additional details are needed to increase confidence about the conclusion of the cumulative effects analysis.

## **Recommendations for Resolution**

- 1. Collect, analyze, and summarize quantitative data about the habitat lost/gained from the past, present, and known future projects.
- 2. Add additional discussion describing the net result of the past, present, and known future projects on the long-term impact on the listed species and, if necessary, revise the conclusions.

It is unclear whether the Recommended Plan meets the project objective of "increasing the availability of the water supply to existing legal water users of Lake Okeechobee commensurate with improving Lake Okeechobee ecology."

# **Basis for Comment**

The FS states one of the objectives of the LOCAR is to "increase the availability of the water supply to existing legal water users of Lake Okeechobee commensurate with improving Lake Okeechobee ecology" (FS, page 1-9). The FS Abstract states "The Recommended Plan creates additional water storage north of Lake Okeechobee to facilitate improved flexibility in the timing and distribution of water. Water can be drawn from Lake Okeechobee and stored during wet times to reduce damaging high lake stages and later be released back to the lake to reduce the impacts of low stages during dry times."

The water supply benefits come from LOCAR's contribution in keeping the Lake Okeechobee water levels within the ecologically preferred band. Thus, LOCAR provides the extra volume to store water when lake levels rise above water levels desirable for lake ecology. This stored water can be used for water supply, if needed.

However, throughout the FS, there are statements of Alternative 1 having negligible effects on water supply indicating that it only "maintains pre-Project levels of service" (FS Section 5.13.1, 5-19 and 5-20). This FS section also states "the effects from both increased volumes of water available and water shortages are influenced by the timing and routing of other projects. Therefore, the effects to water supply from Alternative 1 would be negligible."

The Recommended Plan is basically Alternative 1 with refinements for a reduced footprint to avoid environmentally sensitive uplands. However, based on the statement in Section 5.13.1, it appears that the Recommended Plan does not meet the objective of increasing the availability of the water supply to existing legal water users. The FS should be clarified as to whether the Recommended Plan meets the objective noted above or not.

# Significance - Medium/Low

Whether the Recommended Plan meets all of the project objectives needs to be clear throughout the FS.

# **Recommendation for Resolution**

- 1. Clarify in the FS if the Recommended Plan meets or does not meet the objective of increasing the availability of the water supply to existing legal water users.
- 2. If the Recommended Plan does not meet the objective of increasing the availability of the water supply to existing legal water users, please explain how the application of the period of record that is biased towards drier weather conditions contributed to the Recommended Plan not meeting its objective related to water supply.

An evaluation of the performance of reservoir geometry, dam geometry, and reservoir water levels against risk and uncertainty from seiche has not been assessed.

#### **Basis for Comment**

Seiche—a standing wave or oscillating water level in an enclosed or partially enclosed water body—can occur at the LOCAR during changes in atmospheric pressures, wind setup, or earthquakes. The Panel notes that seiche from changes in atmospheric pressure is unlikely to occur because the LOCAR is not large enough to experience substantial changes in atmospheric pressure. Appendix H Annex A-1 presents extensive evaluation of wind setup and the dam design already accounts for wind-induced water overtopping. Seiche from wind setup will likely not oscillate higher than the highwater elevation estimated for wind setup. Thus, wind-induced seiche will likely not cause overtopping of the dam. However, a seiche can occur in the reservoir compartments during earthquakes if the earthquake frequency is near the natural frequency of the reservoir compartment.

The FS Appendix A (Engineering Appendix) Section A.7.5 (Seismicity) states that although southern Florida is a low seismicity region, the possibility exists for earthquake imposed seismic loads on Project structures. Section A.8.4.4 states that pseudo-static analyses that simulate earthquake activity will be performed in the future pre-construction engineering and design (PED) phase of the Project. Thus, although very rare, earthquakes can occur in the LOCAR project area and the PED acknowledges the possibility of earthquake occurrence. An earthquake with a frequency near the natural frequency of any of the two LOCAR compartments when LOCAR is at its Normal Full Storage Level (i.e., at a time when the freeboard before dam overtopping occurs is smallest) can cause seiche-induced oscillations of the LOCAR water surface.

# Significance – Medium/Low

If seiche occurs when the LOCAR is at its Normal Full Storage Level, the water oscillations from a seiche can increase such that it can overtop the perimeter and/or internal dams. The dam overtopping can cause erosion and damage to the dam structure.

# Recommendations for Resolution

- 1. Estimate the highwater in each LOCAR compartment due to seiche-induced water surface oscillations during an earthquake.
- 2. Evaluate if dam overtopping can occur from water surface oscillations from seiche. If so, evaluate if there is a need to design the perimeter and internal dams to protect these from possible erosion/damage from seiche-induced water overtopping.

Documentation that the proposed 12-inch thick soil cement layer on the water side and crest of the dam embankment will withstand 10-foot wave heights was not provided.

# **Basis for Comment**

In Appendix A of the FS, Section A.8.10.2 describes a 12-inch thick soil cement layer as an appropriate erosion protection for the embankments. The proposed option includes shrinkage and crack control mechanisms along with a drainage layer beneath the soil cement to remove water from behind the system.

The 12-inch thick soil cement may provide adequate protection against wave erosion on the water side and crest of the dam embankment. However, the Panel did not see an investigation of the wave erosion and erosion protection design in the FS or the associated appendices. The proposed design may be conceptually sound but needs supporting analyses for design verification and acceptability.

# Significance - Medium/Low

Providing the details of the soil cement design allows understanding and confirmation of the adequacy of the design of the 12-inch thick soil cement against wave-induced erosion.

#### **Recommendations for Resolution**

- 1. Include the details of the soil cement design analyses to improve confidence in the conceptual design of the dam erosion protection.
- 2. Describe in the FS the maintenance of the soil cement to minimize cracking over time.

No explanation of the application of IWR Planning Suite CE/ICA is provided in the study documents.

# **Basis for Comment**

The Panel is not able to assess the adequacy and acceptability of the study analyses used to identify Best Buy alternatives or select the Recommended Plan. Appendix G LOCAR Benefit Model, Section G.3.3 Lake Okeechobee Alternative Performance, page G-16 states: "The AAHUs for Lake Okeechobee will be combined with the Northern Estuaries HUs for the storage cost effectiveness and incremental cost analysis (CE/ICA). The CE/ICA is evaluated in Section G.5.4." There is no Section G.5.4.

Section G.5 Summary of Alternative Performance, page G-28 presents Table G-13. Total Storage HUs for Each Storage Alternative and Table G-14. Cost-effectiveness and Incremental Cost Analysis Inputs along with Figure G-17. Annual average habitat units and Figure G-18. Annual average habitat units but no explanation of what they mean or how they are used to select the Recommended Plan is provided.

# Significance - Medium/Low

This missing or incomplete technical information affects the understanding and completeness of the study documents, and there is uncertainty whether the missing information will affect the Recommended Plan.

# **Recommendation for Resolution**

1. Include a narrative description of the CE/ICA analysis in Appendix G with references to support interpretation of the model output and selection of the Recommended Plan.

It is unclear why the sensitivity analysis of a previous version of the Recommended Plan is being used to evaluate the effects of changing pool elevation and the top of embankment elevation rather than the current version.

#### **Basis for Comment**

Appendix A Section A.8.9 presents a sensitivity analysis for various scenarios of the design alternative but does not present a sensitivity analysis of the proposed Recommended Plan. The section states "A sensitivity analysis was performed on a previous version of the analyses to evaluate the effects of changing pool elevation and the top of embankment elevation" (Appendix A, page A.8-12).

Without information on how the previous version differs from the proposed version, it is not possible to determine if the sensitivity analysis that was conducted accurately represents the effects of changing pool elevations and top of embankment elevations for the proposed Recommended Plan. Information on how the previous version differs from the current version should be included along with an explanation of why the PDT believes the sensitivity analysis accurately represents the proposed version of the Recommended Plan.

# Significance - Low

Clarifying the differences between the previous version and the proposed version of the Recommended Plan and documenting why the reported version accurately represents the current version allows for a complete understanding of why the previous version analysis was used.

## **Recommendation for Resolution**

1. Provide a detailed discussion clarifying the difference between the two versions of the Recommended Plan (previous and current) and any explanations as to why the previous version accurately represents the current version.

# 5. REFERENCES

Council on Environmental Quality (CEQ). (1997). Environmental Justice. Guidance Under the National Environmental Policy Act. <a href="https://www.epa.gov/sites/default/files/2015-02/documents/ejguidance-nepa-ceq1297.pdf">https://www.epa.gov/sites/default/files/2015-02/documents/ejguidance-nepa-ceq1297.pdf</a>

Federal Interagency Working Group on Environmental Justice & NEPA Committee. (Working Group). (2016). Promising Practices for EJ Methodologies in NEPA reviews. <a href="https://www.epa.gov/sites/default/files/2016-08/documents/nepa">https://www.epa.gov/sites/default/files/2016-08/documents/nepa</a> promising practices document 2016.pdf

OMB (2004). Final Information Quality Bulletin for Peer Review. Executive Office of the President, Office of Management and Budget, Washington, D.C. Memorandum M-05-03. December 16.

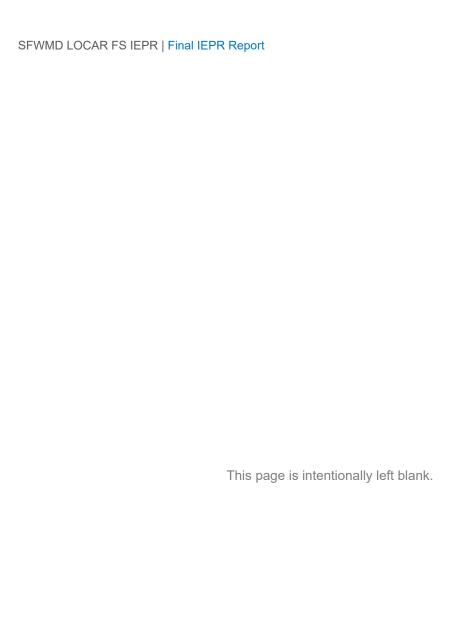
The National Academies (2003). Policy on Committee Composition and Balance and Conflicts of Interest for Committees Used in the Development of Reports. The National Academies (National Academy of Science, National Academy of Engineering, Institute of Medicine, National Research Council). May 12.

USACE (2000). Planning – Planning Guidance Notebook. Engineer Regulation (ER) 1105-2-100. Department of the Army, U.S. Army Corps of Engineers, Washington, D.C. April 22.

USACE (2021). Water Resources Policies and Authorities: Civil Works Review Policy. Engineer Regulation (ER) 1165-2-217. Department of the Army, U.S. Army Corps of Engineers, Washington, D.C. May 1.

# **APPENDIX A**

IEPR Process for the SFWMD LOCAR FS Project



# A.1 Planning and Conduct of the Independent External Peer Review (IEPR)

Table A-1 presents the major milestones and deliverables of the Independent External Peer Review (IEPR) of the North of Lake Okeechobee Storage Reservoir Section 203 Study Lake Okeechobee Component A Reservoir Feasibility Study (hereinafter: SFWMD LOCAR FS IEPR). Due dates for milestones and deliverables are based on the award/effective date listed in Table A-1. The review documents were provided by South Florida Water Management District (SFWMD) on August 18 and 21, 2023. Note that the actions listed under Task 6 occur after the submission of this report. Battelle anticipates submitting the final deliverable) on October 9, 2023. The actual date for contract end will depend on the date that all activities for this IEPR are conducted and subsequently completed.

Table A-1. Major Milestones and Deliverables of the SFWMD LOCAR FS IEPR

Task	Milestones and Deliverables	Completion Date
1	Award/Effective Date	6/14/2023
	Review documents available	8/21/2023
	Battelle submits draft Work Plan <sup>a</sup>	6/22/2023
	SFWMD provides comments on draft Work Plan	6/23/2023
	Battelle submits final Work Plan <sup>a</sup>	7/6/2023
	Battelle requests input from SFWMD on the conflict of interest (COI) questionnaire	6/19/2023
	SFWMD provides comments on COI questionnaire	6/19/2023
2	Battelle submits list of selected panel members <sup>a</sup>	6/28/2023
	SFWMD confirms the panel members have no COI	6/29/2023
	Battelle completes subcontracts for panel members	7/17/2023
	Battelle convenes kick-off meeting with SFWMD	6/20/2023
	Battelle sends review documents to panel members	8/21/2023
3	Battelle convenes kick-off meeting with panel members	8/17/2023
	Battelle convenes kick-off meeting with SFWMD and panel members	8/18/2023
	Battelle convenes mid-review teleconference for panel members to ask clarifying questions of SFWMD	8/28/2023
	Panel members complete their review of the documents	8/30/2023
	Battelle provides talking points to panel members for Panel Review Teleconference	8/31/2023
	Battelle convenes Panel Review Teleconference	8/31/2023
4	Battelle provides Final Panel Comment templates and instructions to panel members	8/31/2023
	Panel members provide draft Final Panel Comments to Battelle	9/5/2023
	Battelle provides feedback to panel members on draft Final Panel Comments; panel members revise Final Panel Comments	9/06/2023 - 9/07/2023
	Panel finalizes Final Panel Comments	9/8/2023

Table A-1. Major Milestones and Deliverables of the SFWMD LOCAR FS IEPR (continued)

Task	Milestones and Deliverables	Completion Date
	Battelle provides Final IEPR Report to panel members for review	9/8/2023
5	Panel members provide comments on Final IEPR Report	9/12/2023
	Battelle submits Final IEPR Report to SFWMD <sup>a</sup>	9/13/2023
	Battelle provides Final Panel Comment response template to SFWMD	9/13/2023
	Battelle convenes teleconference with SFWMD to review Comment Response process	9/14/2023
	Battelle convenes teleconference with Panel to review Comment Response process	9/14/2023
	SFWMD provides draft PDT Evaluator Responses to Battelle	9/20/2023
	Battelle provides draft Evaluator Responses to panel members	9/20/2023
	Panel members provide draft BackCheck Responses to Battelle	9/21/2023
6 <sup>b</sup>	Battelle convenes teleconference with panel members to discuss draft BackCheck Responses	9/22/2023
	Battelle convenes Comment Response Teleconference with panel members and SFWMD	9/25/2023
	SFWMD provides final Evaluator Responses	9/26/2023
	Battelle provides final Evaluator Responses to panel members	9/27/2023
	Panel members provide final BackCheck Responses to Battelle	9/29/2023
	Battelle compiles the panel members' final BackCheck Responses	10/6/2023
	Battelle submits final PDF project file to SFWMD <sup>a</sup>	10/9/2023
	Contract End/Delivery Date	12/29/2023

a Deliverable.

At the beginning of the Period of Performance for the SFWMD LOCAR FS IEPR, Battelle held a kick-off meeting with SFWMD to review the preliminary/suggested schedule, discuss the IEPR process, and address any questions regarding the scope (e.g., terminology to use etc.). Any revisions to the schedule were submitted as part of the final Work Plan. The final charge consisted of 12 charge questions provided by SFWMD, and two overview questions added by Battelle (all questions were included in the draft and final Work Plans), and general guidance for the Panel on the conduct of the peer review (provided in Appendix C of this final report).

Prior to beginning their review and after their subcontracts were finalized, all the members of the Panel attended a kick-off meeting via teleconference planned and facilitated by Battelle in order to review the IEPR process, the schedule, communication procedures, and other pertinent information for the Panel. Battelle planned and facilitated a second kick-off meeting via teleconference during which SFWMD presented project details to the Panel. Before the meetings, the IEPR Panel received an electronic version of the final charge, as well as the review documents and reference/supplemental materials listed in Table A-2.

<sup>&</sup>lt;sup>b</sup> Task 6 occurs after the submission of this report.

Table A-2. Documents to Be Reviewed and Provided as Reference/Supplemental Information

Review Documents	No. of Review Pages
Preliminary Draft EIS Lake Okeechobee Storage Reservoir Section 203 Study	210
Draft Lake Okeechobee Storage Reservoir Section 203 Feasibility Study and Report	212
Appendix A: Engineering Appendix	202
Appendix A Annex A-1 Hydraulic Design	291
Appendix B: Cost Engineering and Risk Analysis	320
Appendix C: Environmental & Cultural Resources	251
Appendix C Annex A: FWCA & ESA Compliance	123
Appendix C Annex B – Part 1: Analyses Required by WRDA	28
Appendix C Annex B – Part 2: State Compliance Report	74
Appendix C Annex C: Draft Project Operations Manual	28
Appendix C Annex D: Adaptive Management and Monitoring Plans	65
Appendix C Annex E: RECOVER Review	3
Appendix C Annex F: Invasive and Nuisance Species Management Plan	36
Appendix C Annex G: Hazardous, Toxic, and Radioactive Waste	169
Appendix C Annex H: Climate Change Assessment	64
Appendix C Annex I: PLSM Alternatives	9
Appendix D: Real Estate	14
Appendix E: Plan Formulation	52
Appendix F: Recreation	17
Appendix G: Benefit Model	70
2023_SFWMD Section 203 Study Prime Farmland Form AD-1006	6
Total # of pages to be reviewed	2244

In addition to the materials provided in Table A-2, the panel members were provided the following USACE guidance documents.

- Civil Works Review Policy (ER 1165-2-217, May 1, 2021)
- Office of Management and Budget's Final Information Quality Bulletin for Peer Review (December 16, 2004)
- Foundations of SMART Planning
- Feasibility Study Milestones (PB 2018-01, September 30, 2018 and PB 2018-01(S), June 20, 2019)

- SMART Planning Overview
- Planning Modernization Fact Sheet
- USACE Climate Change Adaptation Plan (2015)
- Procedures to Evaluate SLR Change Impacts Responses Adaptation (ETL 1100-2-1 June 30, 2014)
- Incorporating SLR Change in CW Programs (ER 1100-2-8162 December 31, 2013).

Throughout the review, the Panel developed 11 questions for SFWMD. These were provided to SFWMD by Battelle through email. SFWMD was able to provide responses to all of the questions prior to the end of the review.

In addition, throughout the review period, SFWMD provided documents at the request of panel members. These documents were provided to Battelle and then sent to the Panel as additional information only and were not part of the official review. A list of these additional documents requested by the Panel is provided below.

- 00\_Appendix A Annex LOCAR\_MDR\_20230725.pdf
- 20230811\_LOCAR\_Alt1\_PMF\_HECRASmodelfiles.zip
- 20230811\_LOCAR\_PMP\_HECMetVue\_modelfiles.zip
- LOCAR-Typical\_Cross\_Sections\_Alt-1\_Aug\_updt\_modtoe.gsz
- 20230814\_LOCAR\_3D\_Seepage\_Model\_Files.zip.

# A.2 Review of Individual Comments

The Panel was instructed to address the charge questions/discussion points within a charge question response form provided by Battelle. At the end of the review period, the Panel produced individual comments in response to the charge questions/discussion points. Battelle reviewed the comments to identify overall recurring themes, areas of potential conflict, and other overall impressions. At the end of the review, Battelle summarized the individual comments into a preliminary list of overall comments and discussion points. Each panel member's individual comments were shared with the full Panel.

#### A.3 IEPR Panel Teleconference

Battelle facilitated a teleconference with the Panel so that the panel members could exchange technical information. The main goal of the teleconference was to identify which issues should be carried forward as Final Panel Comments in the Final IEPR Report and decide which panel member should serve as the lead author for the development of each Final Panel Comment. This information exchange ensured that the Final IEPR Report would accurately represent the Panel's assessment of the project, including any conflicting opinions. The Panel engaged in a thorough discussion of the overall positive and negative comments, added any missing issues of significant importance to the findings, and merged any related individual comments. At the conclusion of the teleconference, Battelle reviewed each Final Panel Comment with the Panel, including the associated level of significance, and confirmed the lead author for each comment.

# A.4 Preparation of Final Panel Comments

Following the teleconference, Battelle distributed a summary memorandum for the Panel documenting each Final Panel Comment (organized by level of significance). The memorandum provided the following detailed guidance on the approach and format to be used to develop the Final Panel Comments for the SFWMD LOCAR FS IEPR:

- Lead Responsibility: For each Final Panel Comment, one panel member was identified as the
  lead author responsible for coordinating the development of the Final Panel Comment and
  submitting it to Battelle. Battelle modified lead assignments at the direction of the Panel. To assist
  each lead in the development of the Final Panel Comments, Battelle distributed a summary email
  detailing each draft final comment statement, an example Final Panel Comment following the
  four-part structure described below, and templates for the preparation of each Final Panel
  Comment.
- Directive to the Lead: Each lead was encouraged to communicate directly with the other panel members as needed and to contribute to a particular Final Panel Comment. If a significant comment was identified that was not covered by one of the original Final Panel Comments, the appropriate lead was instructed to draft a new Final Panel Comment.
- Format for Final Panel Comments: Each Final Panel Comment was presented as part of a fourpart structure:
  - 1. Comment Statement (succinct summary statement of concern)
  - 2. Basis for Comment (details regarding the concern)
  - 3. Significance (high, medium/high, medium, medium/low, and low; see description below)
  - 4. Recommendation(s) for Resolution (see description below).
- Criteria for Significance: The following were used as criteria for assigning a significance level to each Final Panel Comment:
  - High: There is a fundamental issue within study documents or data that will influence the technical or scientific basis for selection of, justification of, or ability to implement the recommended plan.
  - Medium/High: There is a fundamental issue within study documents or data that has a strong probability of influencing the technical or scientific basis for selection of, justification of, or ability to implement the recommended plan.
  - 3. Medium: There is a fundamental issue within study documents or data that has a low probability of influencing the technical or scientific basis for selection of, justification of, or ability to implement the recommended plan.
  - 4. Medium/Low: There is missing, incomplete, or inconsistent technical or scientific information that affects the clarity, understanding, or completeness of the study documents, and there is uncertainty whether the missing information will affect the selection of, justification of, or ability to implement the recommended plan.

- 5. Low: There is a minor technical or scientific discrepancy or inconsistency that affects the clarity, understanding, or completeness of the study documents but does not influence the selection of, justification of, or ability to implement the recommended plan.
- Guidelines for Developing Recommendations: The recommendation section was to include specific actions that USACE should consider to resolve the Final Panel Comment (e.g., suggestions on how and where to incorporate data into the analysis, how and where to address insufficiencies, areas where additional documentation is needed).

Battelle reviewed and edited the Final Panel Comments for clarity, consistency with the comment statement, and adherence to guidance on the Panel's overall charge, which included ensuring that there were no comments regarding either the appropriateness of the selected alternative or USACE policy. At the end of this process, 14 Final Panel Comments were prepared and assembled. There was no direct communication between the Panel and USACE during the preparation of the Final Panel Comments. The full text of the Final Panel Comments is presented in Section 4.2 of the main report.

# A.5 Final IEPR Report

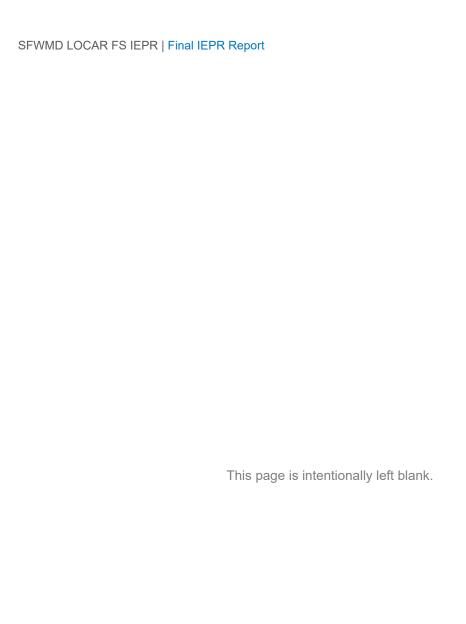
After concluding the review and preparation of the Final Panel Comments, Battelle prepared a final IEPR report (this document) on the overall IEPR process and the IEPR panel members' findings. Each panel member and Battelle technical and editorial reviewers reviewed the IEPR report prior to submission to USACE for acceptance.

# A.6 Comment Response Process

SFWMD will provide responses (Evaluator Responses) to the Final Panel Comments, and the Panel will respond (BackCheck Responses) to the Evaluator Responses. All SFWMD and Panel responses will be documented by Battelle. Battelle will provide SFWMD and the Panel with a pdf printout of all responses, as a final deliverable and record of the IEPR results.

# **APPENDIX B**

Identification and Selection of IEPR Panel Members for the SFWMD LOCAR FS Project



# **B.1 Panel Identification**

The candidates for the Independent External Peer Review (IEPR) of the North of Lake Okeechobee Storage Reservoir Section 203 Study Lake Okeechobee Component A Reservoir Feasibility Study (hereinafter: SFWMD LOCAR FS IEPR) Panel were evaluated based on their technical expertise in the following key areas: Civil Works planning/ economics, environmental/ecological evaluation, hydraulic engineering, and geotechnical engineering. These areas correspond to the technical content of the review documents and overall scope of the SFWMD LOCAR FS project.

To identify candidate panel members, Battelle reviewed the credentials of the experts in Battelle's Peer Reviewer Database, sought recommendations from colleagues, contacted former panel members, and conducted targeted Internet searches. Battelle evaluated these candidate panel members in terms of their technical expertise and potential conflicts of interest (COIs). Of these candidates, Battelle chose the most qualified individuals, confirmed their interest and availability, and ultimately selected four experts for the final Panel. The remaining candidates were not proposed for a variety of reasons, including lack of availability, disclosed COIs, or lack of the precise technical expertise required.

Candidates were screened for the following potential exclusion criteria or COIs. These COI questions were intended to serve as a means of disclosure in order to better characterize a candidate's employment history and background. Battelle evaluated whether scientists in universities and consulting firms that are receiving USACE-funding have sufficient independence from USACE to be appropriate peer reviewers. Guidance in OMB (2004, p. 18) states,

"...when a scientist is awarded a government research grant through an investigator-initiated, peer-reviewed competition, there generally should be no question as to that scientist's ability to offer independent scientific advice to the agency on other projects. This contrasts, for example, to a situation in which a scientist has a consulting or contractual arrangement with the agency or office sponsoring a peer review. Likewise, when the agency and a researcher work together (e.g., through a cooperative agreement) to design or implement a study, there is less independence from the agency. Furthermore, if a scientist has repeatedly served as a reviewer for the same agency, some may question whether that scientist is sufficiently independent from the agency to be employed as a peer reviewer on agency-sponsored projects."

The term "firm" in a screening question referred to any joint venture in which a firm was involved. It applied to any firm that serves in a joint venture, either as a prime or as a subcontractor to a prime. Candidates were asked to clarify the relationship in the screening questions.

Panel COI Screening Questionnaire for the IEPR of the North of Lake Okeechobee Storage Reservoir Section 203 Study Lake Okeechobee Component A Reservoir Feasibility Study

- Previous and/or current involvement by you or your firm in the North of Lake Okeechobee Storage Reservoir Section 203 Study Lake Okeechobee Component A Reservoir Feasibility Study (hereinafter: LOCAR FS) and related projects.
- 2. Previous and/or current involvement by you or your firm in water storage projects in the central Everglades region.

# Panel COI Screening Questionnaire for the IEPR of the North of Lake Okeechobee Storage Reservoir Section 203 Study Lake Okeechobee Component A Reservoir Feasibility Study

- 3. Previous and/or current involvement by you or your firm in the conceptual or actual design, construction, or operation and maintenance (O&M) of any projects related to the LOCAR FS.
- 4. Current employment by the SFWMD.
- 5. Previous and/or current involvement with paid or unpaid expert testimony related to the LOCAR FS or central Everglades region.
- 6. Previous and/or current employment or affiliation with the non-Federal sponsors or any of the following cooperating Federal, State, County, local and regional agencies, environmental organizations, and interested groups (for pay or pro bono):
  - South Florida Water Management District
  - Everglades National Park
  - Florida Department of Environmental Protection
  - U.S. Fish and Wildlife Service (USFWS)
  - U.S. Geological Survey
  - Florida Department of Agricultural and Consumer Services
  - Florida Wildlife Conservation Commission
  - Any Florida Counties or Municipalities around Lake Okeechobee
  - USACE
  - members of RECOVER.
- 7. Past, current, or future interests or involvements (financial or otherwise) by you, your spouse, or your children related to Lake Okeechobee or the central Everglades.
- 8. Current personal involvement with other USACE projects, including whether involvement was to author any manuals or guidance documents for USACE. If yes, provide titles of documents or description of project, dates, and location (USACE district, division, Headquarters, Engineer Research and Development Center [ERDC], etc.), and position/role. Please highlight and discuss in greater detail any projects that are specifically with the Jacksonville District.
- 9. Previous or current involvement with the development or testing of models that were used for, or in support of, the LOCAR FS project.
  - a. RSMBN (Regional Simulation Model BASINS)
- 10. Current firm involvement with other USACE projects, specifically those projects/contracts that are with the Jacksonville District. If yes, provide title/description, dates, and location (USACE district, division, Headquarters, ERDC, etc.), and position/role. Please also clearly delineate the percentage of work you personally are currently conducting for the Jacksonville District. Please explain.
- 11. Any previous employment by SFWMD or USACE Jacksonville District. If yes, provide title/description, dates employed, and place of employment (district, division, Headquarters, ERDC, etc.), and position/role.

# Panel COI Screening Questionnaire for the IEPR of the North of Lake Okeechobee Storage Reservoir Section 203 Study Lake Okeechobee Component A Reservoir Feasibility Study

- 12. Any previous employment by SFWMD as a contractor (either as an individual or through your firm) within the last 10 years. If yes, provide title/description, dates employed, and place of employment (district, division, Headquarters, ERDC, etc.), and position/role.
- 13. Previous experience conducting technical peer reviews. If yes, please highlight and discuss any technical reviews concerning the central Everglades region, and include the client/agency and duration of review (approximate dates).
- 14. Pending, current, or future financial interests in contracts/awards from SFWMD related to the LOCAR FS project.
- 15. Significant portion of your personal or office's revenues within the last three years came from SFWMD contracts.
- 16. Significant portion of your personal or office's revenues within the last three years came from USACE Jacksonville contracts.
- 17. Any publicly documented statement (including, for example, advocating for or discouraging against) related to the LOCAR FS project.
- 18. Participation in relevant prior and/or current Federal studies related to the LOCAR FS project.
- 19. Previous and/or current participation in prior non-Federal studies related to the LOCAR FS project.
- 20. Has your research or analysis been evaluated as part of the LOCAR FS project?
- 21. Is there any past, present, or future activity, relationship, or interest (financial or otherwise) that could make it appear that you would be unable to provide unbiased services on this project? If so, please describe.

Providing a positive response to a COI screening question did not automatically preclude a candidate from serving on the Panel. For example, participation in previous USACE technical peer review committees and other technical review panel experience was included as a COI screening question. A positive response to this question could be considered a benefit.

# **B.2 Panel Selection**

In selecting the final members of the Panel, Battelle chose experts who best fit the expertise areas and had no COIs. Table B-1 provides information on each panel member's affiliation, location, education, and overall years of experience. Battelle established subcontracts with the panel members when they indicated their willingness to participate and confirmed the absence of COIs through a signed COI form. USACE was given the list of candidate panel members, but Battelle selected the final Panel.

Table B-1. SFWMD LOCAR FS IEPR Panel: Summary of Panel Members

Name	Name Affiliation Loc		Education	P.E.	Exp. (yrs)		
Civil Works Planning / Economics (Dual Role)							
Don Ator	Independent Consultant	Baton Rouge, LA	M.S., Economics and Agriculture Economics; M.B.A., Concentration in Finance and Accounting	N/A	40+		
Environmental/Ecological Evaluation							
Kris Thoemke	Eolas Consultants, LLC	Daytona Beach, FL	Ph.D., Biology	No	44		
Hydraulic Engineering							
Michael Kabiling	Taylor Engineering, Inc.	Jacksonville, FL	Ph.D., Hydraulics and Coastal Engineering	Yes	30		
Geotechnical Engineering							
Bijay K. Panigrahi	AMCON, Inc.	Orlando, FL	Ph.D., Civil Engineering	Yes	40		

Table B-2 presents an overview of the credentials of the final four members of the Panel and their qualifications in relation to the technical evaluation criteria. More detailed biographical information on the panel members and their areas of technical expertise is given in Section B.3.

Table B-2. SFWMD LOCAR FS IEPR Panel: Technical Criteria and Areas of Expertise

	Ator	<b>Thoemke</b>	Kabiling	Panigrahi
Technical Criterion	¥	F	쪼	Ъ
Civil Works Planning / Economist (Dual Role)				
Minimum 10 years of demonstrated experience in public works planning	X			
Very familiar with USACE plan formulation process, procedures, and standards	X			
Familiar with evaluation of alternative plans for ecosystem restoration projects	X			
Experience with high public and interagency interests and may have nearby project impacted sensitive habitats	X			
Familiarity with USACE standards and procedures is required	X			
At least ten years of experience directly related to water resource economic evaluation or review	X			
Minimum M.S. degree or higher in economics	X			
Familiar with the USACE planning process, guidance, and economic evaluation techniques including cost-effectiveness-incremental cost analyses and procedures associated with identifying the National Ecosystem Restoration plan	x			
Environmental/ Ecological Evaluation				
At least 10 years of experience directly related to water resource environmental evaluation or review and National Environmental Policy Act (NEPA) compliance		X		
Minimum M.S. degree or higher in a related field		X		
Extensive experience working with wetlands and estuarine ecosystems		X		
Familiar with USACE calculation and application of environmental impacts and benefits		X		
Experience in the South Florida region is preferred but not required		X		
Hydraulic Engineer				
Registered professional engineer			Х	
Minimum of 10 years of experience in hydrologic and hydraulic engineering or as professors from academia with extensive background in hydrologic and hydraulic theory and practice			x	
Knowledge of south Florida hydrology and water management			X	
Minimum M.S. degree in engineering			X	
Familiar with the application of integrated surface water and groundwater models, including the capability to review typical data output from hydrologic models			X	

Table B-2. SFWMD LOCAR FS IEPR Panel: Technical Criteria and Areas of Expertise (continued)

Technical Criterion	Ator	Thoemke	Kabiling	Panigrahi
Prior experience with some of the hydrologic modeling tools selected for project application, including the RESOPS, LOOPS, RSMBN, SFWMM, RSMGL, DMSTA and HEC-RAS, is preferred but not required			x	
Active participation in related professional societies is encouraged			X	
Geotechnical Engineer				
At least 10 years of experience directly related to geologic processes in coastal environments				Х
Minimum M.S. degree in a related field				X
Extensive experience working with geomorphic processes in wetlands and coastal ecosystems				X
Experience in the South Florida region is preferred but not required				X

# **B.3 Panel Member Qualifications**

Detailed biographical information on each panel members' credentials, qualifications and areas of technical expertise is provided in the following paragraphs.

Name
Role
Civil Works Planning/Economist (Dual Role)
Independent Consultant

Mr. Ator is an independent consultant and serves as Research Associate, Professor, and Undergraduate Advisor in the Department of Agriculture Economics and Agribusiness at Louisiana State University. He earned his M.S. in economics and agriculture economics and his M.B.A. with a concentration in finance and accounting from Louisiana State University. His current research is in financial resiliency analysis and planning for local governments in Louisiana, Texas, Alabama, Mississippi, Florida, Georgia, Kentucky, and Nebraska.

Mr. Ator has 44 years of specialized experience conducting public works planning and water resource economic evaluations and technical reviews of USACE Civil Works Projects throughout the nation. His expertise includes planning, data assembly, analysis, and formulating and evaluating the economic feasibility of alternatives to identify a tentatively selected plan. Mr. Ator has performed technical analysis and reviews of project cost analyses, financial documentation for cost-sharing agreements, and risk and uncertainty analyses on hundreds of Civil Works projects. He has developed economic net benefits and benefit-cost ratios of alternatives for decision documents that authorize Congressional funding for civil works projects.

Mr. Ator's familiarity with the USACE plan formulation process is evidenced by his service as a team leader for the USACE New Orleans District while embedded in the Plan Formulation Branch. His responsibilities included directing the plan formulation activities of three plan formulators by providing project oversight and review to ensure compliance with USACE procedures and guidelines as set forth in ER 1105-2-100. Mr. Ator has experience directly dealing with the USACE SMART planning process as outlined in the Planning Manual Part II: Risk-Informed Planning and has worked closely with USACE since its implementation in 2015. Selected USACE project summaries are provided below.

- Caño Martín Peña (CMP) Ecosystem Restoration Feasibility Study and Integrated Environmental Impact Statement (EIS) in San Juan, Puerto Rico, USACE, Jacksonville District. Mr. Ator prepared the following sections of this report: recreation plan; the plan formulation; real estate plan; and economic analysis. He used the USACE IWR Planning Suite investment decision support tool to formulate and evaluate the monetary and non-monetary cost and benefits of the alternative plans to identify the Tentatively Selected Plan using Cost-Effectiveness and Incremental Cost Analysis (CE/ICA). In addition, he prepared the responses to comments from the District Quality Control, Agency Technical Review (ATR) and Independent External Peer Review (IEPR) comments for the report documents.
- Licking River Watershed and Dillon Lake Ecosystem Restoration Project, OH (Huntington District, USACE). For this project Mr. Ator was responsible for developing, evaluating, and recommending alternatives to restore the aquatic ecosystem of the Licking River Watershed and Dillon Lake. Trends in economic growth in the watershed had critically impaired the aquatic and riparian ecosystem and resulted in excessive sediment deposition in the reservoir. The IWR Planning Suite investment decision support tool was employed to formulate and evaluate the ecosystem restoration alternative plans involving monetary and non-monetary cost and benefits using CE/ICA.
- Grand and White Lakes Water Management Study, Southwest LA (New Orleans District, USACE). This project was conducted to assess the economic impacts of the quantity and quality of water under different management plans in the Grand and White Lakes system in the southwestern coastal area of Louisiana. The different management plans under consideration would affect water levels in the lakes and have economic impacts on coastal and shoreline erosion, commercial fisheries, wildlife (trapping industry), the quality of irrigation water (rice industry), and water levels in the Gulf Intracoastal Waterway (shipping industry). Over 160 surveys of farmers, navigation interests, irrigation companies, commercial fishers, hunters, trappers, and federal, state, and local government officials were conducted to collect information to assess the economic impacts of land loss due to erosion, factors causing erosion and water quality impacts (primarily salinity levels). Results of the project informed decision makers of the economic impacts of the alternative management plans under consideration for the lake system in identifying the Tentatively Selected Plan.

Mr. Ator has participated in the review of over two dozen water resource decision documents justifying construction efforts including Internal Technical Reviews, ATRs and IEPRs. Mr. Ator is actively involved in professional engineering and scientific societies, including the Society of American Military Engineers (SAME) and the American Society of Civil Engineers (ASCE).

Name Role Affiliation

Kris Thoemke, Ph.D. Environmental/ Ecological Evaluation Eolas Consultants, LLC

Dr. Thoemke is an independent consultant and part-time American Public University System faculty member. He received his Ph.D. in biology from the University of South Florida in 1979 and is a Certified

Environmental Professional. He has 44 years of experience as a professional ecologist in South Florida and has been a researcher and land manager for the State of Florida, a private ecological consultant, an environmental and outdoor communicator, and an Everglades project manager for a non-profit organization. He also teaches undergraduate- and graduate-level courses for the American Public University System.

His familiarity with water resource environmental evaluation is evident in his work with wetlands and estuarine ecosystems in South Florida and coastal Louisiana. Since 2005, Dr. Thoemke has been an environmental consultant working on freshwater, estuarine, and nearshore marine resources in Southwest Florida, emphasizing Lee, Collier, Charlotte, and Manatee Counties. His research focuses on evaluating the ecological performance of seagrasses and oyster communities from disturbances such as sedimentation, physical changes, and the impacts of excessive freshwater input.

Dr. Thoemke has assessed construction impacts on the marine and terrestrial ecology of coastal regions with emphasis on benthic invertebrates, seagrasses, shorebirds, and dune plant communities at Stump Pass, Big Carlos Pass, and Blind Pass, Florida. Dr. Thoemke has experience permitting and mitigating construction impacts resulting from coastal and upland development on seagrasses, beach and dune systems, nesting sea turtles, shorebirds, and upland species found in the coastal and beach/dune habitats. In addition, he has conducted post-storm analyses of beach and dune systems, completed Section 7 assessments for listed species under National Marine Fisheries Service jurisdiction, coordinated with the U.S. Fish and Wildlife Service (USFWS) on Biological Opinions, and conducted essential fish habitat (EFH) consultation for projects along the Gulf Coast in southwest and south central Florida.

He has experience with wetlands and estuarine ecosystems which are hydrologically connected to the Everglades. He was a member of the IEPR teams that reviewed the Lake Okeechobee System Operating Manual IEPR and Loxahatchee River Watershed Restoration Project, Draft Integrated Project Implementation Report and EIS. Dr. Thoemke also has 40 years of experience as an active recreational user of Lake Okeechobee, the Everglades and Big Cypress Swamp, and the coastal zone of Southwest Florida.

Dr. Thoemke is familiar with large, complex Civil Works projects with high public and interagency interests. His direct experience includes his work as a wetland scientist on the Florida Everglades restoration program, ongoing involvement as the environmental scientist for the Charlotte County Florida Erosion Control Project for Stump Pass, and participation on a team working on large Civil Works coastal restoration projects for the State of Louisiana in the Mississippi Delta region.

Before entering the consulting field, he was a professor and Program Chair of the Environmental Management MS program at Hodges University. For the past 11 years, he has taught undergraduate-and graduate-level courses in Environmental Policy, Regulation and Law, Conservation Biology, and Restoration Ecology. He instructs students on methods for evaluating ecological performance in various environments in these classes. The course material discusses temporal, spatial, and spatial—dynamic ecological models. Through teaching these classes, he has become conversant with the methods for evaluating ecological performance in upland, riverine, wetland, and estuarine ecosystems.

Dr. Thoemke is an active NEPA practitioner. He began preparing Environmental Assessments (EA) and EISs and assessing large, complex projects in 2012. Dr. Thoemke was the project manager on the Port Everglades Ocean Dredged Material Disposal Site EA, which included addressing Marine Mammals Protection Act listed species, preparing sections of the EIS for the Terrebonne Basin Barrier Island Shoreline Restoration Project, Louisiana, including the Endangered Species Act and EFH sections, and was the primary author of the West Grande Terre Beach Nourishment and Stabilization Project EA. He has also reviewed EISs and EAs for other coastal storm risk management projects in the Mississippi Delta and along the Gulf and Atlantic coasts.

He is familiar with all NEPA EA and EIS requirements. For the past 11 years, he has taught graduate-level classes in Environmental Impact Assessment, Environmental Policy, Regulation and Law, and NEPA. Through teaching these classes, he has read hundreds of EAs and EISs while working with students and reads extensively about NEPA in professional journals.

Specific to the LOCAR project, he is familiar with the Regional Simulation Model Basins (RSMBN) used on this project to calculate Habitat Units (HUs) based on performance measures for Lake Okeechobee and the Northern Estuaries. This model was used in the Lake Okeechobee System Operating Manual EIS that he reviewed as an IEPR member in 2022. He also has experience reviewing how HUs were developed and applied in the Loxahatchee River Watershed Restoration Project, Draft Integrated Project Implementation Report and Environmental Impact Statement; Central and Southern Florida Project, Comprehensive Everglades Restoration Plan, Lake Okeechobee Watershed Restoration Project; and Central Everglades Planning Project (CEPP) Draft Project Implementation Report and Environmental Impact Statement.

Dr. Thoemke is a member of the National Association of Environmental Professionals (NAEP) and the Academy of Board Certified Environmental Professionals. He presented papers on NEPA topics with his master's degree students at past annual NAEP conferences and, in 2019, was co-author of the paper, Implementing EO 13807 – Coordinating NEPA and Compliance with Other Federal Laws (Environmental Practice, 21:4, 159-170).

Name Role Affiliation Michael Kabiling, Ph.D., P.E., CFM Hydraulic Engineer Taylor Engineering, Inc.

Dr. Kabiling is a senior engineer with Taylor Engineering, Inc. in Jacksonville, Florida, an engineering consulting firm that specializes in hydrology, hydraulic, and coastal engineering. Dr. Kabiling has more than 30 years of experience with advanced expertise in water resources engineering, coastal engineering, numerical modeling, and climate change resiliency. He earned his Ph.D. in hydraulic and coastal engineering from the Yokohama National University, Japan, in 1994; is a professional engineer (PE) licensed in Florida, Georgia, South Carolina, and Washington; and is a Certified Floodplain Manager. Specifically, he has over 15 years of experience in hydrologic and hydraulic (H&H) engineering, flood risk management, and H&H modeling. Dr. Kabiling has a good knowledge of south Florida hydrology and water management; understands the water storage and conveyance in south Florida; is knowledgeable of associated H&H model applications related to wetland restoration; and is familiar with the application of integrated surface water and groundwater models, including the capability to review typical data output from hydrologic models through his (a) IEPR work on USACE's Modified Water Deliveries to Everglades National Park and Canal 111 South Dade Projects Combined Operational Plan in Palm Beach and Miami-Dade Counties, (b) IEPR work on USACE's Lake Okeechobee System Operating Manual (LOSOM), and (c) flood risk engineering work in USACE's Lake Okeechobee/Herbert Hoover Dam Breach/Dam-Break Analysis project. As a steering committee member in the Federal Emergency Management Agency's (FEMA) coastal surge flood studies along coastal Georgia and northeast Florida, east central Florida, and south Florida; and as IEPR hydraulic engineer reviewer in various central and south Florida studies, Dr. Kabiling is experienced in evaluating project effects in accordance with various assessments and guidance from FEMA, USACE, SFWMD, and other agencies. As the consulting flood engineer and IEPR reviewer in the three projects mentioned above, he has prior experience/knowledge in the application of hydrologic modeling tools including the LOOPS, RSMBN, RSMGL, DMSTA, and HEC-RAS.

As the consulting flood engineer in the Herbert Hoover Dam Breach Dam-Break Analysis project, he has knowledge in the application of risk analysis specific to design of high hazard impoundments and dam safety design criteria for high hazard impoundments. As part of the Jordan Creek Feasibility Study Report and Environmental Assessment, Springfield Greene County, MO peer review panel, Dr. Kabiling applied the USACE's evaluation of H&H modeling completed under SMART planning and principles in the review process.

In 2011, Dr. Kabiling was a water resources engineer, reviewed previous water supply studies and data, conducted field reconnaissance to inspect existing reservoir levees and dam structures, and evaluated different reservoir development schemes for the Wolf-Pennywash Creek Reservoir Water Supply Permitting Project, Osceola County, Florida. Dr. Kabiling is a member of the ASCE, Association of State Floodplain Managers, Association of State Dam Safety Officials, and International Association for Hydro-Environmental Engineering and Research.

Name Role Affiliation Bijay K. Panigrahi, Ph.D., P.E., P.G., D.WRE, BCEE, CUC Geotechnical Engineer AMCON, Inc.

Dr. Bijay K. Panigrahi is a Principal Engineer and President of AMCON, Inc. (formerly BPC Group). Dr Panigrahi is a licensed Professional Geologist (P.G.) in Florida and North Carolina, Certified Underground Utility and Excavation Contractor (CUC) in Florida, Board Certified Environmental Engineer (BCEE), Diplomate, Water Resources Engineering (D.WRE), and a registered Professional Engineer (P.E.) in Florida, Virginia, and Michigan. He received his Ph.D. in Civil Engineering from Drexel University in 1985 and an M.S. in Civil Engineering and Geology from Oklahoma State University in 1981.

He has more than 35 years of experience in projects involving civil infrastructures including design, evaluation and management of diversified geotechnical and geohydrological projects involving site investigations, feasibility studies, seepage evaluations, foundation analyses, slope stability analyses, soil stabilization, and construction specifications. His geotechnical experience includes soil suitability studies, slope stability analyses, foundation and settlement analyses including bridge foundations, sinkhole evaluation and mitigation, construction dewatering, sheet pile design, slurry wall design, and pavement and drainage system design. He has designed a number of roadways and flow control structures that include bridges, culverts, weirs, pump stations, stormwater retention ponds, infiltration basin, gypsum stacks, seepage control measures, canals, and levees/dikes. He has used statistical and geostatistical analyses in numerous modeling projects as a tool for accuracy assessments and data verification and validation.

Dr. Panigrahi has assessed and designed several canal conveyance systems and water resources control structures such as levees/dikes, culverts, reservoirs, and treatment systems. He has completed civil engineering infrastructure projects (Comprehensive Everglades Restoration Plan (CERP) and non-CERP) in Florida involving modeling and design of hydraulic structures (reservoirs/impoundments, canals, culverts, and pump stations) and hydraulic measurements and rating analyses.

He has also completed wave run analyses and scour evaluation for extreme hurricane conditions on Big Sand Lake to assist in the design of the Westgate Lakes resort in Orlando, Florida, developed high-level hydrologic restoration plan for a 92 sq-mi Yuca Pens watershed for SFWMD, and completed simulation of natural systems (pre-1950 conditions) and future conditions (2050 land use) for the Southwest Florida Feasibility Study area (> 5000 sq mi) for the SFWMD/USACE.

Dr. Panigrahi has worked on numerous planning, design, permitting, and construction projects. Most notably, they include gravity bypass, earthen cofferdam, dewatering and shoring, traffic control, erosion

control, environmental protection for C-44 Reservoir/STA System Discharge Project, SFWMD; feasibility study (hydrologic and hydraulic modeling, environmental and permitting issues, seepage and stability analyses, and retrofit alternatives) for replacement and/or retrofit of the coastal gated spillway structure S-46, SFWMD; and engineering services for design and construction of an 840 ft long temporary outer wall system in the ocean with more than 25 ft tidal head differential consisting of steel sheet pile cofferdam, shoring, and dewatering/rewatering system for WRA Land/Water Interface, Kings Bay Navy Submarine Base, US Navy.

His projects also include designs, plans, and permits for earthen cofferdams, sheet pile and shoring systems, dewatering, traffic control, erosion control, environmental protection for STA1W Expansion #2 project, SFWMD; design of seepage canal and reservoir impact evaluation on the surrounding community for the Site 1 Impoundment (Frein Reich Preserve) BODR project, SFWMD; civil and geotechnical engineering services (scour analysis, bank stabilization, erosion control, sheet piling and bridge foundations) for the Riverside Acres S/D Arch Pipe Replacement project for Orange County; and design of an optimal ground water recovery system and impact evaluation of the recovery system on Cone Ranch wellfield and the surrounding wetlands for the Plant City Phosphate Complex, CFI Industries (1200 ft deep, 282 sq mi).


Dr. Panigrahi has served on the Florida Board of Professional Engineers (Gubernatorial Appointment) from 2008 to 2012, and has authored more than 50 technical manuals, monographs, and peer-reviewed papers.



This page is intentionally left blank.

# **APPENDIX C**

Final Charge for the SFWMD LOCAR FS IEPR



Charge Questions and Guidance to the Panel Members for the Independent External Peer Review (IEPR) of the North of Lake Okeechobee Storage Reservoir Section 203 Study Lake Okeechobee Component A Reservoir Feasibility Study

This is the final Charge to the Panel for the SFWMD LOCAR FS IEPR. This final Charge was submitted to USACE as part of the final Work Plan, originally submitted on July 6, 2023. The dates and page counts in this document have not been updated to match actual changes made throughout the project.

## **BACKGROUND**

Overview of the Comprehensive Everglades Restoration Plan. The south Florida ecosystem includes the Everglades, which encompasses 18,000 square miles from Orlando to the Florida Reef Tract. Everglades National Park (the largest national park east of the Mississippi River, comprising a significant portion of the greater Everglades Ecosystem) is a World Heritage Site, an International Biosphere Preserve and a Wetland of International Importance. The Everglades and the south Florida ecosystem are affected by many factors such as competing demands for recreation, development, and natural and commercial resources and include 68 federally listed threatened and endangered plants and animals.

The Central and Southern Florida (C&SF) project, authorized by Congress in 1948 expanded the existing network of canals, levees, water storage areas and water control structures in south Florida. Project objectives include flood control, regional water supply, prevention of saltwater intrusion, water supply to Everglades National Park, preservation of fish and wildlife, recreation and navigation. While fulfilling these objectives, the project has had unintended adverse effects on the natural environment by disrupting the pre-existing hydrologic regime of the Everglades and south Florida ecosystem. As a result, in 1996, the U.S. Army Corps of Engineers (USACE) in conjunction with the South Florida Water Management District (SFWMD) was directed to develop a comprehensive plan to restore, preserve and protect the south Florida ecosystem while providing for other water-related needs of the region such as water quality and flood protection. The resulting plan was submitted to Congress on July 1, 1999 and consists of proposed structural and operational modifications to the C&SF project.

The recommended plan, identified as the Comprehensive Everglades Restoration Plan (CERP), was approved to provide a framework for the restoration of the natural system under Section 601 of the Water Resources Development Act of 2000. The plan, as documented in the Comprehensive Review Study (Yellow Book), consists of 68 different components that work together, to restore, preserve and protect the south Florida ecosystem while providing for other water related needs of the region. The CERP components will be implemented over an approximate 40-year period. Together, these components will benefit the ecological function of more than 2.4 million acres of the south Florida ecosystem by improving and/or restoring the proper quantity, quality, timing and distribution of water in the natural system while also addressing other concerns such as urban and agricultural water supply and maintaining existing levels of flood protection. The CERP intends to achieve more natural flows by re-directing current flows that go straight to tide, to a more restored flow of water that is distributed throughout the system similar to the pre-drainage conditions (Figure 1).

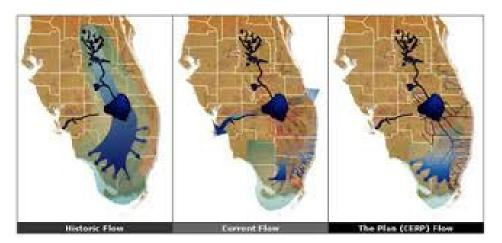


Figure 1. Pre-drainage, current and restored flows to illustrate CERP restoration

Since 2000, much progress has been made. Construction has begun on the first generation of CERP projects authorized by Congress. These include the Picayune Strand Restoration, Indian River Lagoon South, and C-44 Reservoir and Stormwater Treatment projects. Congressional authorization has been received for the second generation of CERP projects, including Biscayne Bay Coastal Wetlands-Phase 1, Caloosahatchee River (C-43) West Basin Storage Reservoir, and C-111 Spreader Canal Western Project, which are already under construction or are operational, and the Broward County Water Preserve Areas project, which is currently being designed. The Central Everglades Planning Project (CEPP) was authorized in 2016 and construction of the Everglades Agriculture Area Reservoir began in February 2023. All these CERP projects contribute significant ecological benefits to the system and specific regional habitats in which they are located. Although substantial progress has been made through the previously authorized projects, additional storage features north of Lake Okeechobee are needed to achieve CERP goals.

CERP Component A. The LOCAR, or Component A in the Yellow Book, is included in CERP, which was approved by Congress as a framework for the restoration of the natural system under Section 601 of WRDA 2000. CERP, as documented in the 1999 Restudy, consists of 68 components. The purpose of Component A is to detain water in a 200,000 acre-foot aboveground storage reservoir during wet periods for later use during dry periods to Lake Okeechobee. Increased storage capacity, north of Lake Okeechobee, would reduce the duration and frequency of both high and low water levels in Lake Okeechobee that are stressful to the lake's littoral ecosystems and cause large discharges from the lake that are damaging to the downstream estuary ecosystems.

The Integrated Delivery Schedule (IDS) provides an overall strategy for project planning, design, and construction of federal projects that are cost-shared with local sponsors as part of the South Florida Ecosystem Restoration Program. The IDS, required as part of the CERP Programmatic Regulations, is based on ecosystem needs, benefits, costs, and available funding. It helps restoration planners, stakeholders, and public focus on priorities, opportunities, and challenges, and provides a path forward to complete construction on previously authorized projects while outlining the next projects to undergo planning and design. The current project planning and anticipated benefits for LOCAR are consistent with the sequencing of projects in the IDS and included in the next generation of CERP project features to provide restoration benefits.

Section 203 Feasibility Study. South Florida Water Management District (SFWMD), as local sponsor to CERP, has prepared this LOCAR Feasibility Study and Environmental Impact Statement. The SFWMD initiated the LOCAR Feasibility Study in 2023 as the non-federal interest in response to Florida Governor's Executive Order 23-06. The goal of LOCAR is to construct Component A of CERP. Similar aboveground storage reservoirs are being constructed to the east, south, and west of Lake Okeechobee.

The SFWMD is preparing this Feasibility Study pursuant to Section 203 of the Water Resources Development Act (WRDA) of 1986, as amended, for submission to the Assistant Secretary of the Army for Civil Works (ASA[CW]). The Jacksonville District, U.S. Army Corps of Engineers (Corps) is the federal agency, acting on the District's behalf, and intends to prepare a National Environmental Policy Act (NEPA, Title 40 of the Code of Federal Regulations, Chapter V, Parts 1500 through 1508) Environmental Impact Statement to support the ASA(CW) review of the Feasibility Study. Section 203 authorizes non-federal interests to undertake feasibility studies of proposed water resources development projects for submission to the ASA(CW). Upon approval of the LOCAR Feasibility Study by the Governing Board of the SFWMD and the ASA(CW), the recommended plan will be submitted to Congress for authorization.

LOCAR expands upon previously authorized projects and ongoing studies to continue progress towards achievement of the level of restoration envisioned for CERP. LOCAR is focused on aboveground water storage north of Lake Okeechobee. Since the original CERP planning was completed in 1999, new studies, policy guidance, data collection, pilot projects, and improvements in hydrologic systems modeling capabilities allowed for refining the knowledge base and approach in ecosystem restoration. This refined approach is used to maximize project benefits and reduce costs and risks to achieve the CERP goals.

The project area covers a portion of the Lake Okeechobee Watershed in Florida including Glades and Highlands counties, along with the Seminole Tribe of Florida Brighton Reservation (Figure 2). The study area includes the project area in the Indian Prairie Basin, along with Lake Okeechobee and the Caloosahatchee and St. Lucie estuaries.

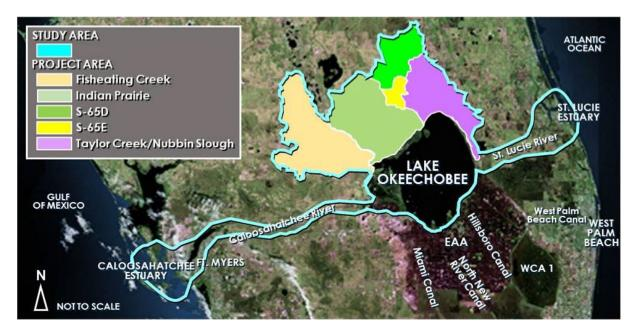


Figure 2. Project and study areas.

#### **OBJECTIVES**

The objective of this work is to conduct an independent external peer review (IEPR) of the North of Lake Okeechobee Storage Reservoir Section 203 Study Lake Okeechobee Component A Reservoir Feasibility Study (hereinafter: LOCAR FS IEPR) in accordance with the Department of the Army, U.S. Army Corps of Engineers (USACE), Water Resources Policies and Authorities' *Review Policy for Civil Works* (Engineer Circular [EC] 1165-2-217, May 1, 2021), and the Office of Management and Budget's (OMB's) *Final Information Quality Bulletin for Peer Review* (December 16, 2004). Peer review is one of the important procedures used to ensure that the quality of published information meets the standards of the scientific and technical community. Peer review typically evaluates the clarity of hypotheses, validity of the research design, quality of data collection procedures, robustness of the methods employed, appropriateness of the methods for the hypotheses being tested, extent to which the conclusions follow from the analysis, and strengths and limitations of the overall product.

The purpose of the IEPR is to "assess the adequacy and acceptability of the economic and environmental assumptions and projections, project evaluation data, economic analyses, environmental analyses, engineering analyses, formulation of alternative plans, methods for integrating risk and uncertainty, models used in evaluation of economic or environmental impacts, and any biological opinions" (EC 1165-2-217; p. 39) for the decision documents. The IEPR will be limited to technical review and will not involve policy review. The IEPR will be conducted by subject matter experts (i.e., IEPR panel members) who meet the technical criteria and areas of expertise required for and relevant to the project.

The Panel will be "charged" with responding to specific technical questions as well as providing a broad technical evaluation of the overall project. Per EC 1165-2-217 (p.41), review panels should identify, explain, and comment upon assumptions that underlie all the analyses, as well as evaluate the soundness of models, surveys, investigations, and methods. Review panels should be able to evaluate whether the interpretations of analysis and the conclusions based on analysis are reasonable. Reviews should focus on assumptions, data, methods, and models. The panel members may offer their opinions as to whether there are sufficient analyses upon which to base a recommendation.

#### **DOCUMENTS PROVIDED**

The following is a list of documents, supporting information, and reference materials that will be provided for the review. The review assignments for the panel members may vary slightly according to discipline.

			Subject Matter Experts			
Review Documents	No. of Review Pages	Civil Works Planner/ Economics	Environmental /Ecological Evaluation	Hydraulic Engineer	Geotechnical Engineering	
Feasibility Study	300	300	300	300	300	
Hydrology and Hydraulics Appendix	100			100		
Engineering Appendix	200			200		
Geotechnical Appendix	200				200	
Cost Engineering Appendix	50				50	
Real Estate Appendix	30	30				
Recreation Appendix	30	30	30			
Environmental, Cultural, and NEPA Appendix	300		300			
Plan Formulation Appendix	90	90	90	90	90	
HTRW and Agricultural Chemicals Appendix	170		170			
Adaptive Management and Monitoring Appendix	190		190			
Environmental Benefits Model Appendix	140		140			
Invasive Species Management Plan Appendix	40		40			
Total Number of Review Pages	1,840	450	1260	690	640	

# **Documents for Reference**

- USACE, Water Resources Policies and Authorities' Review Policy for Civil Works (Engineer Circular [EC] 1165-2-217, May 1, 2021)
- Office of Management and Budget's Final Information Quality Bulletin for Peer Review (December 16, 2004)

# **SCHEDULE & DELIVERABLES**

This schedule is based on the receipt date of the final review documents and may be revised if review document availability changes. This schedule may also change due to circumstances out of Battelle's control such as changes to SFWMD's project schedule and unforeseen changes to panel member and SFWMD availability. As part of each task, the panel member will prepare deliverables by the dates indicated in the table (or as directed by Battelle). All deliverables will be submitted in an electronic format compatible with Microsoft® Word (Office 2003).

Task	Action	Due Date
Meetings	Battelle sends review documents to panel members	7/21/2023
	Battelle convenes kick-off meeting with panel members	7/18/2023
	Battelle convenes kick-off meeting with SFWMD and panel members	7/21/2023
	Battelle convenes mid-review teleconference for panel members to ask clarifying questions of SFWMD	7/28/2023
Review	Panel members complete their individual reviews	8/1/2023
	Battelle provides talking points for Panel Review Teleconference to panel members	8/2/2023
	Battelle convenes Panel Review Teleconference	8/2/2023
	Battelle provides Final Panel Comment templates and instructions to panel members	8/2/2023
	Panel members provide draft Final Panel Comments to Battelle	8/4/2023
	Battelle provides feedback to panel members on draft Final Panel Comments; panel members revise Final Panel Comments	8/05/2023 - 8/08/2023
	Panel finalizes Final Panel Comments	8/9/2023
Final Report	Battelle provides Final IEPR Report to panel members for review	8/11/2023
	Panel members provide comments on Final IEPR Report	8/14/2023
	*Battelle submits Final IEPR Report to SFWMD	8/15/2023
Comment Response	Battelle provides Final Panel Comment response template to SFWMD	8/17/2023
Process	Battelle convenes teleconference with Panel to review the Comment Response process	8/18/2023
	SFWMD provides draft PDT Evaluator Responses to Battelle	8/21/2023
	Battelle provides draft PDT Evaluator Responses to panel members	8/21/2023
	Panel members provide draft BackCheck Responses to Battelle	8/22/2023
	Battelle convenes teleconference with panel members to discuss draft BackCheck Responses	8/23/2023
	Battelle convenes Comment Response Teleconference with panel members and SFWMD	8/24/2023
	SFWMD provides final Evaluator Responses	8/25/2023
	Battelle provides final Evaluator Responses to panel members	8/28/2023
	Panel members provide final BackCheck Responses to Battelle	8/30/2023
	Battelle compiles the panel members' final BackCheck Responses	9/7/2023
	Battelle submits final PDF project file to SFWMD*	9/8/2023

Task	Action	Due Date
	Contract End/Delivery Date	12/29/2023

<sup>\*</sup> Deliverables

### **CHARGE FOR PEER REVIEW**

Members of this IEPR Panel are asked to determine whether the technical approach and scientific rationale presented in the decision documents are credible and whether the conclusions are valid. The Panel is asked to determine whether the technical work is adequate, competently performed, and properly documented; satisfies established quality requirements; and yields scientifically credible conclusions. The Panel is being asked to provide feedback on the economic, engineering, environmental resources, and plan formulation. The panel members are not being asked whether they would have conducted the work in a similar manner.

Specific questions for the Panel (by report section or appendix) are included in the general charge guidance, which is provided below.

### **General Charge Guidance**

Please answer the scientific and technical questions listed below and conduct a broad overview of the decision documents. Please focus your review on the review materials assigned to your discipline/area of expertise and technical knowledge. Some sections have no questions associated with them; however, you may still comment on them. Please feel free to make any relevant and appropriate comment on any of the sections and appendices you were asked to review. In addition, please note that the Panel will be asked to provide an overall statement related to 2 and 3 below per USACE guidance (EC 1165-2-217).

- 1. Your response to the charge questions should not be limited to a "yes" or "no." Please provide complete answers to fully explain your response.
- 2. Assess the adequacy and acceptability of the economic and environmental assumptions and projections, project evaluation data, and any biological opinions of the project study.
- Assess the adequacy and acceptability of the economic analyses, environmental analyses, engineering analyses, formulation of alternative plans, methods for integrating risk and uncertainty, and models used in evaluating economic or environmental impacts of the proposed project.
- 4. If appropriate, offer opinions as to whether there are sufficient analyses upon which to base a recommendation.
- 5. Identify, explain, and comment upon assumptions that underlie all the analyses, as well as evaluate the soundness of models, surveys, investigations, and methods.
- 6. Evaluate whether the interpretations of analysis and the conclusions based on analysis are reasonable.
- 7. Please focus the review on assumptions, data, methods, and models.

Please **do not** make recommendations on whether a particular alternative should be implemented, or whether you would have conducted the work in a similar manner. Also, please **do not** comment on or make recommendations on policy issues and decision making. Comments should be provided based on your professional judgment, **not** the legality of the document.

- 1. If desired, panel members can contact one another. However, panel members **should not** contact anyone who is or was involved in the project, or prepared the subject documents.
- 2. Please contact the Battelle Project Manager Lynn McLeod (<u>mcleod@battelle.org</u>) for requests or additional information.
- 3. In case of media contact, notify the Battelle Project Manager, Lynn McLeod (<a href="mailto:mcleod@battelle.org">mcleod@battelle.org</a>) immediately.
- 4. Your name will appear as one of the panel members in the peer review. Your comments will be included in the Final IEPR Report but will remain anonymous.

Please submit your comments in electronic form to the Project Manager, no later than 10 pm ET by the date listed in the schedule above.

### Independent External Peer Review of the North of Lake Okeechobee Storage Reservoir Section 203 Study Lake Okeechobee Component A Reservoir Feasibility Study

### Charge Questions and Relevant Sections as Supplied by SFWMD

The following Review Charge to Reviewers outlines the objectives of the Independent External Peer Review (IEPR) for the subject study and identifies specific items for consideration for the IEPR Panel.

The objective of the IEPR is to obtain an independent evaluation of whether the interpretations of analysis and conclusions based on analysis are reasonable for the subject study. The IEPR Panel is requested to offer a broad evaluation of the overall study decision document in addition to addressing the specific technical and scientific questions included in the Review Charge. The Panel has the flexibility to bring important issues to the attention of decision makers, including positive feedback or issues outside those specific areas outlined in the Review Charge. The Panel can use all available information to determine what scientific and technical issues related to the decision document may be important to raise to decision makers.

The Panel review is to focus on scientific and technical matters, leaving policy determinations for the SFWMD, and subsequently to USACE and the Army, following submittal of the report to the Assistant Secretary of the Army (Civil Works) in accordance with section 203 of the Water Resources Development Act of 1986, as amended. The Panel should not make recommendations on whether a particular alternative should be implemented or present findings that become "directives" in that they call for modifications or additional studies or suggest new conclusions and recommendations. In such circumstances, the Panel would have assumed the role of advisors as well as reviewers, thus introducing bias and potential conflict in their ability to provide objective review.

Panel review comments are to be structured to fully communicate the Panel's intent by including the comment, why it is important, any potential consequences of failure to address, and suggestions on how to address the comment.

The Panel is asked to consider the following items as part of its review of the decision document and supporting materials.

### **Broad Evaluation Review Charge Questions**

- 1. Is the need for, and intent of, the decision document clear?
- 2. Does the decision document adequately address the stated need and intent relative to scientific and technical issues?
- 3. Assess the adequacy and acceptability of the <u>project evaluation data</u> used in the study analyses.
- 4. Assess the adequacy and acceptability of the <u>economic</u>, <u>environmental</u>, <u>and engineering</u> <u>assumptions</u> that underlie the study analyses.
- 5. Assess the adequacy and acceptability of the <u>economic</u>, <u>environmental</u>, <u>and engineering</u> methodologies, analyses, and projections.

- 6. Assess the adequacy and acceptability of the <u>models used in the evaluation of existing and</u> future without-project conditions and of economic or environmental impacts of alternatives.
- 7. Assess the adequacy and acceptability of the methods for integrating risk and uncertainty.
- 8. Assess the adequacy and acceptability of the <u>formulation of alternative plans and the range of alternative plans</u> considered.
- 9. Assess the adequacy and acceptability of the <u>quality and quantity of the surveys</u>, investigations, and engineering sufficient for conceptual design of alternative plans.
- 10. Assess the adequacy and acceptability of the <u>overall assessment of significant environmental</u> impacts and any biological analyses.
- 11. Evaluate whether the <u>interpretations of analysis and the conclusions based on analysis are</u> reasonable.
- 12. Assess the considered and tentatively selected alternatives from the perspective of systems, including systemic aspects being considered from a temporal perspective, including the potential effects of climate change.

### Battelle Summary Charge Questions to the Panel Members<sup>1</sup>

### **Summary Questions**

13. Please identify the most critical concerns (up to five) you have with the project and/or review documents. These concerns can be (but do not need to be) new ideas or issues that have not been raised previously.

					4.1				
14	Please	provide r	ositive	teedback	on the	project	and/or	review d	ocuments

<sup>&</sup>lt;sup>1</sup> Questions 13 and 14 are Battelle-supplied questions and should not be construed or considered part of the list of USACE-supplied questions. These questions were delineated in a separate appendix in the final Work Plan submitted to USACE.



This page is intentionally left blank.

# BATTELLE

It can be done

Comment Response Record for the Independent External Peer Review (IEPR) of the North of Lake Okeechobee Storage Reservoir Section 203 Study Lake Okeechobee Component A Reservoir Feasibility Study

# Final Evaluator Responses and Final Panel BackCheck Responses

Prepared by Battelle Memorial Institute 505 King Avenue Columbus, Ohio 43201

Prepared for South Florida Water Management District 3301 Gun Club Road West Palm Beach, FL 33406

Purchase Order No. 4500142609

September 27, 2023

The FS is unclear whether the Recommended Plan is actionable given that the acreage needed for this project is owned by a single corporate landowner that has indicated they are not willing to sell.

### **Basis for Comment**

The FS and Appendix E Plan Formulation Screening repeatedly state that SFWMD sought willing sellers for the purchase of the required acreage to implement the Recommended Plan. These statements can be found in FS Sections 4.1.2 Acceptability, 4.3.4 Other Social Effects Table 4-26, and Section 7.4 Compliance with Florida Statutes. In Appendix E Section E.4.2.7 Private Property, it states "The presence of privately owned land was not a reservoir siting constraint. However, public scoping response did highlight concerns about private property ownership. The SFWMD identified willing landowners for potential reservoir locations to minimize concerns" (page E-14).

However, Appendix D Real Estate Section D.22 Attitude of Landowners states

As the single landowner of the acreage needed for this project, the corporate owner has indicated that they are not willing to sell this portion of their much larger contiguous land holdings at market value. Therefore, condemnation proceedings will likely be required to acquire the lands.

The statements throughout the FS and Appendix E contradict the statement within Appendix D and raise concerns as to whether the Recommended Plan is actionable as currently proposed.

### Significance - Medium/High

A single landowner holding all of the acreage required for the project not being willing to sell is a major issue that has a strong probability of influencing the ability to implement the Recommended Plan.

### **Recommendations for Resolution**

- 1. Please clarify throughout the FS and Appendices whether the Recommended Plan relies solely on property that will not be sold willingly by landowners.
- 2. Initiate legal condemnation proceedings to determine cost and schedule impacts to the project.

### **SFWMD Final Evaluator Response (FPC #1)**

### Concur X Non-Concur

Explanation: The District considers this comment non-concur because the single owner has indicated they are willing to see the planning process through and is interested in exploring options that may result in the land acquisition being higher than market value. It is not that they are not a willing seller, we are in negotiations with them. It is possible that the landowner may be willing to sell at a significant premium over market value to avoid a lengthy legal process of condemnation by the non-federal sponsor. South Florida Water Management District policy as the non-federal sponsor is to wait until the project receives congressional authorization. Once the project has been authorized, we begin land

### **SFWMD Final Evaluator Response (FPC #1)**

acquisition proceedings. This policy is to reduce the risk the District would acquire land for a project that may not be realized if for some reason it is not congressionally authorized.

### Recommendation 1: X Adopt Not Adopt

Explanation: Additional language has been added to Appendix D Real Estate Section D.22 Attitude of Landowners to clarify the position of the landowner and to more clearly articulate the SFWMD policy position of waiting for a project to be congressionally authorized prior to proceeding with land acquisition. Given the land ownership and location of the project, it is expected that the existing landowner would not be a willing seller at the appraised value because the project would bifurcate their property with a large reservoir. Therefore, an additional 30 percent incremental cost factor to resolve a condemnation proceeding for the acquisition cost of the real estate interest is added to the estimate of value for the Project lands.

### Recommendation 2: Adopt X Not Adopt

Explanation: Upon receiving congressional authorization, we would begin with land acquisition. In the event the landowner remains an unwilling seller, SFWMD has condemnation authority that is outlined in Florida Statute that we would invoke and go down the condemnation route. As a SFWMD policy for CERP projects we typically wait until the project receives congressional authorization before proceeding with land acquisition to reduce the risk on expending funds on lands for a project that has not been federally authorized.

### Panel Final BackCheck Response (FPC #1)

### X Concur Non-Concur

Explanation: While the scenario where a single landowner owning the required acreage for the project might be open to selling at a substantial premium above market value, to circumvent the protracted legal process of condemnation by the non-federal sponsor, is a significant obstacle to implementing for the Recommended Plan, the Panel's charge does not include making recommendations on policy issues and decision making.

The effects of changes to the habitats at the proposed project and alternative sites were not included in calculating the alternative's contribution to the NER plan.

### **Basis for Comment**

As stated in ER 1105-2-100, the USACE uses NER benefits to compare alternatives and select plans for ecosystem restoration projects. Using HUs to demonstrate the benefits of taking no action and the three alternatives, the FS provides a detailed description and justification for selecting the NER Plan. However, the effect of converting uplands to an aquatic environment at the sites of the proposed reservoir described in the alternatives should be a factor in selecting the NER Plan.

The conversion of 13,000 acres (Alternative 1), 20,500 acres of land (Alternative 2), or 14,900 acres (Alternative 3) from uplands to an aquatic environment represents a significant land use change. The importance of this change is due, in part, to the loss of habitat for federal- and state-listed species that will result from implementing any of the LOCAR alternatives. Neither the FS nor Appendix G addressed the effect of converting such a large area of uplands to an aquatic environment when selecting a NER Plan.

The impacts on the habitats at the proposed reservoir sites can be expressed in terms of HUs. The HUs lost or gained can be added to the values in the FS to provide a more complete picture of the net HUs created from each alternative.

### Significance - Medium

The results of including the HUs gained/lost from constructing the reservoir could result in a different alternative being selected and/or determining that additional alternatives should be considered.

### Recommendations for Resolution

- 1. Calculate the HUs lost/gained at the proposed project site for each alternative and update the FS, Annexes, and Appendices.
- 2. Reevaluate the alternatives to determine if Alternative 1 should remain the NER Plan.

### **Literature Cited**

USACE (2000). Planning – Planning Guidance Notebook. Engineer Regulation (ER) 1105-2-100. Department of the Army, U.S. Army Corps of Engineers, Washington, D.C. April 22.

### **SFWMD Final Evaluator Response (FPC #2)**

### Concur X Non-Concur

Explanation: The NER Plan requires consideration of the plan that meets planning objectives and constraints and maximizes environmental benefits while also being cost effective, and meeting the criteria for acceptability, completeness, efficiency, and effectiveness. The HUs are a metric to predict environmental benefits that are calculated based on the project performance measures and are used to compare alternatives, not determine the NER Plan. Overall, the alternatives performed similarly with

### **SFWMD Final Evaluator Response (FPC #2)**

comparable benefits and Habitat Units (See Table 4.7). However, Alternative 1 was the most cost effective due to a smaller footprint requiring less land acquisition and infrastructure. The selected alternative impacts the lowest number of acres in a mosaic of habitats in the region, therefore the lowest conversion of acres to aquatic habitat.

Typically, when a wetland feature is under consideration, the upland conversation to an aquatic habitat is accounted for, but this is not the case for a reservoir or impoundment. For example, with UMAM you would include a risk factor and greater time lag. It is unlikely the HUs would change for the alternatives since they are based on performance measures and not acreages lost/gained.

Recommendation 1: Adopt X Not Adopt

Explanation: Habitat units are calculated based on the project performance measures and are not shown as a loss or anything less than zero. Zero represents a fully degraded ecosystem.

Recommendation 2: Adopt X Not Adopt

Explanation: The NER Plan is based on a selection criterion outlined in Table 4-26. All of the alternatives were compared, and no further analysis is recommended.

### Panel Final BackCheck Response (FPC #2)

X Concur Non-Concur

Explanation: Additional information provided by the SFWMD resolves the panel's concerns.

Construction associated costs related to sheetpile dewatering and bridge construction are underestimated.

### **Basis for Comment**

Appendix B presents the cost estimates for the Recommended Plan. As stated in Section B.1, the primary goal is to present a total project cost (i.e., construction and non-construction cost) for the Recommended Plan, in today's dollars, for project justification/authorization. Additionally, the total project cost summary sheet calculates a fully funded estimate (escalated for inflation through project completion) for budgeting purposes. The intent of these costing efforts is to produce a final product (i.e., cost estimate) that is reliable and accurate and that supports the definition of the government's and the non-federal sponsor's obligations based on the current design plan.

Appendix B.2.4 presents the contracting plan which breaks down the project into 8 separate construction contracts (Contract 1 through 8). Appendix B Attachment 1 – Quantity Take-offs includes quantity calculations currently developed for use in the estimate for all the contracts, sorted by proposed feature. These quantities include assumptions and sources of data used for the cost development (MCACES Summary Printout in Attachment 3 which includes all the unit costs). Under Structure PS-1: 1,500 CFS Diesel Electric Pump Station, the sheetpile dewatering assumes 20 ft deep for dewatering and 40 ft deep for the sheetpile. The number of dewatering pumps for the sheetpile dewatering is stated as TBD (interpreted as "to be determined"). The fuel unit cost used for off-road supply is \$3.89/gal. Based on our recent experience with Orlando International Airport and Brightline Highspeed Rail construction projects in 2019-2020 and Patrick Space Force Base in 2023, the above cited fuel unit cost is underestimated. Item 01 09 01 01 01 on Page 3 of Attachment 3 indicates a dewatering duration of 500 days, which translates into using 4-6" pumps for dewatering pumping and a fuel burn rate of approximately 0.5 gal/hr/pump, which is an underestimation of fuel consumption and thus the estimated fuel cost. The pump and hose rental cost of \$660/day may be fair but the estimate does not include any installation cost which is likely to be a significant factor. The above dewatering cost estimate is repeated for all other applicable Contracts. Therefore, the dewatering cost for the Recommended Plan is underestimated. This may be compounded with the long duration of the tentative project schedule spanning over 7 years (2024 to 2031).

In Appendix B Attachment 1 – Quantity Take-offs under Feature of Work: Bridges SFWMD has included what appears to be pages from a document titled Structures Design Guidelines Topic No. 625-020-018, Chapter 9 – BDR Cost Estimating from January 2023. This appears to be a Florida Department of Transportation document. Sections 9.3.1 through 9.3.5 within these pages present the unit cost for various types of bridges and slabs based on historical projects in the general geographical area. As listed in the tables in these sections, the letting dates of these projects vary from 1997 to 2012 with at least half of the projects' letting dates being more than 20 years old (1997 to 2002) and the other half having letting dates more than 10 years old (2007 to 2012). Even the cast-in-place flat slab projects in Section 9.3.5 had letting dates more than 10 years old. Currently, there is no explanation as to how this information was used or whether any sort of escalation due to inflation, etc. has been applied. Considering the age of these projects, the prepared estimated cost may be underestimated.

### Significance - Medium

Some of the assumptions in planning level cost estimates for the construction phase are based on old data and likely underestimate the actual needs of the project during construction.

### Recommendation for Resolution

- Adjust the fuel and operation cost upwards considering the extraneous conditions
  experienced in the recent past. Revisit the quantity takeoff for dewatering and quantify (to the
  best possible) more realistic dewatering cost.
- 2. Consider using unit costs from more recent projects and adjust for the extraneous conditions that were experienced in the recent past.

# X Concur Non-Concur Explanation: Appendix B will be undeted between

Explanation: Appendix B will be updated between the Draft and Final FS Report to address cost of sheet pile wall, dewatering, and quantity take offs are being checked. Cost estimates were prepared using the most recent project information from ongoing large scale water resource and CERP projects in Florida.

Recommendation 1:	X	Adopt		Not Adopt
Explanation: The fuel and	ope	rations costs	. s	sheet pile wall, dewatering, and quantity take offs will be

re-checked. Annex B will be updated between draft and final FS report based on this check.

Recommendation 2: Adopt X Not Adopt

Explanation: Re-affirming cost estimates were prepared using the most recent project information for CERP projects and other larger regional water resource projects in Florida.

### Panel Final BackCheck Response (FPC #3)

X Concur Non-Concur

Evidence that supports multiplying the PM score by the acreage of the entire lake was not provided.

### **Basis for Comment**

Appendix G Benefit Model, Section G.3.2 describes the Lake Okeechobee HU calculation stating "3) Calculate HUs—multiply the combined PM score by 450,000 acres, as lake stage conditions are considered to impact the entire lake" (page G-9).

When discussing the benefits of LOCAR to Lake Okeechobee, the discussion focuses on lake stages and how that impacts the vegetation in the lake's littoral zone and the wildlife that use this area. Other CERP projects that impact the lake also focus on changes in vegetation along the shoreline and how this affects wildlife. It is the lake's stage that is the primary factor related to the ecological functioning of the lake.

Calculating the PM score is based on lake stage, and lake stage is of most concern in the littoral zone. This is the habitat that matters when calculating HUs for the lake. To understand if changes to lake level in the open water portion have an impact on the species found in this area, some data and analysis of the data are needed. Appendix G does not provide evidence to support how lake stages are considered to impact the entire lake when calculating HUs.

### Significance - Medium

If justification for using the entire lake area when calculating HUs is not provided, the HUs generated for the alternatives will need to be revised and potentially would result in significantly different outcomes.

### **Recommendations for Resolution**

1. Provide evidence that lake stage conditions are considered to impact the entire lake, thus supporting using the lake's entire acreage when calculating HUs.

OR

2. Recalculate HUs for the lake based on using the acreage in the littoral zone.

### SFWMD Final Evaluator Response (FPC #4)

### Concur X Non-Concur

Explanation: Appendix G has been revised with additional citations and a paragraph clarifying how lake stages impact the entirety of the lake and not just the littoral zone. The most recent version of the performance metric graphics for Lake Okeechobee were used in the FS study for the benefits analysis which includes how lake stage conditions affect the entire lake. Pasted here is the new text:

While the littoral shelf occupies roughly only 100,000 acres, there is a transitional area between the center limnetic portion of the lake and the littoral shelf, which is often referred to as the "nearshore zone" (also approximately 100,000 acres). Water quality in either offshore region (nearshore or

### **SFWMD Final Evaluator Response (FPC #4)**

limnetic) can be affected by lake stage, either through changes in things like horizontal transport of nutrients and suspended material (Maceina 1993; Havens and Gawlik 2005) or through wind-induced resuspension or thermal stratification effects on sediment (Havens 1997, James and Havens 2005). In addition, fish distribution offshore can be profoundly affected by lake stage, as the 2006 FFWCC report showed a nearly 200 percent increase in biomass when lake stages dropped (FFWCC 2007), and important limnetic species of game fish like black crappie depend on littoral areas for reproduction. Because lake stage affects all portions of the lake, from the deepwater mud sediments to the highest elevation communities near the levee, SFWMD used the entire 450,000-acre footprint of the lake to calculate HUs.

Recommendation 1: Adopt X Not Adopt

Explanation: The revised performance metric was done in collaboration with the science group of CERP called RECOVER. The new revised PM considers various lake stage conditions and how this affects the entire lake ecology.

Recommendation 2: Adopt X Not Adopt

Explanation: The HU calculation was done correctly and is the same performance metric that will be and is used in other CERP projects.

### Panel Final BackCheck Response (FPC #4)

X Concur Non-Concur

Explanation: The revision to Appendix G addresses the panel's concerns.

The FS, Annexes, and Appendices do not identify if there are any minority or low-income populations present in the study area.

### **Basis for Comment**

By not defining if there are recognized minority or low-income populations, the EJ analysis is incomplete. The FS states, "As displayed in Figure 4-3 and listed in Table 4-20 through Table 4-24, communities with people of color and low-income populations are in the Study Area." These tables provide information on the percentage of minority and low-income populations but never state if any Block Groups or Highlands County have minority or low-income populations based on the accepted definition of a minority or low-income population for an EJ analysis.

Two reports provide the best guidance on defining a minority and low-income population for an EJ analysis and how to determine if a minority or low-income population is present in a designated area. The 1997 Environmental Justice Guidance Under the National Environmental Policy Act (EJ Guidance, CEQ, 1997) report from the CEQ describes procedures for assessing if a minority or low-income population is present.

Guidance in the 1997 EJ report specifies that low-income populations are to be identified using the annual statistical poverty threshold from USCB Current Population Reports Series P-60 on Income and Poverty. Many agencies define a low-income population as twice the poverty rate using the poverty threshold. The FS does not articulate the difference between a low-income population and those living in poverty.

The 2016 report, Promising Practices for EJ Methodologies in NEPA Reviews (Promising Practices), prepared by the Federal Interagency Working Group on Environmental Justice & NEPA Committee (Working Group), recommends using multiple methods to determine if minority or low-income populations are present in the area being studied (Working Group, 2016). The report also provides specific guidance on how to conduct the analyses. Numerous federal agencies support using these reports when determining if minority or low-income populations are present in a project area.

Last, the text in Appendix C suggests that EPA's tool, EJScreen, was used in the EJ analysis. However, no explanation or details are provided in the text that explains the EJScreen or how it was used to identify minority or low-income populations. The only mention of EJScreen is as a reference in Appendix C.

### Significance – Medium

Analysis of EJ issues is a requirement of NEPA that must be met for every project. A lack of an EJ assessment can result in an incomplete report determination.

### **Recommendations for Resolution**

1. Implement the analyses described in the Promising Practices report to identify if there are any minority or low-income populations present that would require an EJ analysis.

2. To demonstrate that the proper methods were used to identify minority and low-income populations, include a discussion of EJScreen, how it was used in the EJ analysis, and the results of the EJScreen report.

### **Literature Cited**

Council on Environmental Quality (CEQ). (1997). Environmental Justice. Guidance Under the National Environmental Policy Act. <a href="https://www.epa.gov/sites/default/files/2015-02/documents/ej\_guidance\_nepa\_ceq1297.pdf">https://www.epa.gov/sites/default/files/2015-02/documents/ej\_guidance\_nepa\_ceq1297.pdf</a>

Federal Interagency Working Group on Environmental Justice & NEPA Committee. (Working Group). (2016). Promising Practices for EJ Methodologies in NEPA reviews. https://www.epa.gov/sites/default/files/2016-

08/documents/nepa promising practices document 2016.pdf

SFWMD Final Evaluator Response (FPC #5)								
X	Concur	Non-	Non-Concur					
Explanation: All EJ sections in the FS will be edited to explicitly state if there are recognized minority or low-income populations. The edits will state that we used accepted definitions of minority and low-income populations contained in CEQ's <i>Environmental Justice Guidance under the National Environmental Policy Act</i> document. Where appropriate, EJ sections will also be edited to describe EJ Screen, discuss how it was used, and to identify EJ Screen results.								
Re	Recommendation 1: X Adopt Not Adopt				Not Adopt			
Explanation: All EJ sections in the FS will be revised as described above.								
Re	Recommendation 2: X Adopt Not Adopt							
Explanation: All EJ sections in the FS will be revised as described above.								
Panel Final BackCheck Response (FPC #5)								
X	X Concur Non-Concur							
Explanation: Conducting the additional work addresses the panel's concerns.								

The FS, Annexes, and Appendices do not provide a plan for remediating the LOCAR Feature (reservoir) soils to reduce HTRW from entering the water column once the reservoir is constructed.

### **Basis for Comment**

Table 2-7 of the FS recognizes that "Lands potentially used for this Project are likely to have a past or present agricultural land use. Activities conducted over the past 100 years will likely have resulted in HTRWs being present on some of this land. State and federal databases include information on known HTRW contamination sites." The FS project team confirmed that a Phase I Environmental Site Assessment has not been completed on any portion of the project site since 1999. The FS notes, "Phase I and II environmental site assessments will be used to identify unknown HTRW sites and test cultivated areas for the presence of residual agricultural chemicals." While this is the appropriate step before the LOCAR Feature is constructed, the FS and related documents do not describe how the project site will be remediated or what alternative plans may exist if the preferred site is too contaminated to use.

If the LOCAR feature is constructed and the contaminants in the soil are not removed before construction, these chemicals could become suspended in the water, where they could become available for organisms in the reservoir and possibly accumulate in species occupying higher trophic levels of the food web.

### Significance - Medium

High levels of HTRWs could accumulate in species targeted by recreational fishermen and women, resulting in adverse health issues for some people and causing the issuance of "do not consume" warnings. Also, some federally listed species could accumulate elevated levels of HTRWs from feeding on species living in the reservoir.

### **Recommendations for Resolution**

- 1. Conduct studies to identify the levels of HTRWs in the soil at the proposed project site and their potential to become suspended in the reservoir's water.
- 2. Determine the effort needed to remediate the soils to reduce HTRWs to a level that will not create potential health hazards for people or species.
- 3. Develop an alternative to the project site if it is unusable due to excessively high levels of HTRWs.

### **SFWMD Final Evaluator Response (FPC #6)**

### X Concur

Non-Concur

Explanation: The property will be assessed and remediated in accordance with the "Protocol for Assessment, Remediation and Post-Remediation Monitoring for Environmental Contaminants on Everglades Restoration Projects" (Protocol). Based on the historical environmental assessment completed and a desktop survey of the area, there are no reported contaminated sites or Formerly Used Defense Sites within ½ mile of the project. The level of HTRW is expected to be consistent with the historical agricultural use of the property and will be addressed using the Protocol.

### **Recommendation 1:**

Adopt

X Not Adopt

Explanation: A phase II assessment would need to be performed prior to the District committing to a sediment study. There may not be any environmental impacts.

### **Recommendation 2:**

Adopt

X Not Adopt

Explanation: A phase II assessment would provide baseline data for soils within the project footprint. The District cannot determine the effort to remediate soils since there may not be any environmental impacts. This would be determined at a later stage during the project.

### **Recommendation 3:**

Adopt

X Not Adopt

Explanation: On other comparable ecosystem restoration projects, the District mitigates or remediates environmental impacts prior to implementing construction activities.

### Panel Final BackCheck Response (FPC #6)

X Concur

**Non-Concur** 

Explanation: The additional work proposed in the response will address the panel's concerns.

Use of the 1965 to 2016 period of record in the RSMBN modeling potentially biased the results towards drier weather conditions than what is likely to occur in the LOCAR project life.

### **Basis for Comment**

The SFWMD RSMBN used a 52-year period (1965 to 2016) of climatological inputs (rainfall and evapotranspiration) to simulate in a regional setting the inflows to, outflows from, and operations of the LOCAR reservoir. The FS states "the period of simulation (i.e., 1965 to 2016) used for the LOCAR hydrologic modeling encompasses a wide range of historical climatologic and meteorologic conditions that are representative of central and south Florida hydrology" (FS, Page 5-19). However, the period of record from 1965 to 2016 contains a hydrologically much drier first 30 years from 1965 to 1994, than the next 22 years from 1995 to 2016. This later period had more precipitation, more tropical storms, and many more high-runoff years into Lake Okeechobee. In addition, FS Appendix H Annex H states that Florida experienced generally wetter normal conditions since the early 1990s (page H-26).

As the period of record is biased towards drier weather conditions, it is possible that large Lake Okeechobee water conveyances to the LOCAR reservoir and releases to the St. Lucie and Caloosahatchee estuaries may have been underestimated and water shortage cutbacks may have been overestimated in the RSMBN modeling of the alternatives. The FS does not provide how the 58% dry and 42% wet characteristics of the period of record affected benefits and cost estimates for the Recommended Plan. Also, the FS does not provide how a more evenly distributed period of record between dry and wet years would have affected flood control and water supply benefits for the alternatives. It might be possible that a RSMBN modeling using a period of record that evenly has dry and wet years will provide larger flood control and water supply benefits than the period 1965 to 2016.

The modeled period of record likely does not represent the future and long-term dry and wet year conditions during the life of the LOCAR reservoir project.

### Significance - Medium

Using a model biased towards drier years than have been experienced in the last 25 years or more is a potential risk of the Recommended Plan not meeting the stated benefits.

### **Recommendations for Resolution**

- 1. Document in the FS the potential effects of wetter years than modeled using the period of record (1965 to 2016) on:
  - a) Lake Okeechobee water conveyances to the LOCAR reservoir
  - b) releases to the St. Lucie and Caloosahatchee estuaries
  - c) water shortage cutbacks
  - d) flood control.
- 2. State in the FS how benefits for the Recommended Plan would change if a more evenly distributed period of record between dry and wet years was used instead of the period 1965 to 2016.

### **SFWMD Final Evaluator Response (FPC #7)**

### Concur X Non-Concur

Explanation: The long-term period of climate data encompasses almost an equal number of "wet regime" years (~1965-1969 & ~1995 to 2016 representing 27 years) to "dry regime" years (~1970-1994 representing 25 years) as categorized by sea surface temperature indicators (e.g. Atlantic Multi-decadal Oscillation). Furthermore, the general regime does not preclude extreme conditions as indicated by the realized drought periods of 2001, 2007 & 2011 occurring within the "wetter regime". The use of long-term climate scenario modeling in CERP is well-established (every CERP plan to date has used a similar long-term regional simulation approach) and the RSM application for this project is appropriate given that the model has been scientifically peer reviewed (twice) and certified as "approved for use" by the USACE for CERP decision making.

Recommendation 1: Adopt X Not Adopt

Explanation: The report will not be modified based on the explanation provided above.

Recommendation 2: Adopt X Not Adopt

Explanation: The report will not be modified based on the explanation provided above.

### Panel Final BackCheck Response (FPC #7)

### X Concur Non-Concur

Explanation: The SFWMD indicated that the period 1965 to 2016 has 27 wet and 25 dry regime years—an almost equal number of dry and wet years. Considering the drought periods of 2001, 2007, and 2011 in the wet year regime provides a more equal number of dry and wet years in the period 1965 to 2016.

The constructability of the Recommended Plan needs to be analyzed and addressed.

### **Basis for Comment**

Appendices A.7 through A.9 present the geotechnical considerations for construction including preliminary design parameters for LOCAR construction and seepage and stability analyses of the Recommended Plan. Sections A.8.3.2, A.8.4.2, A.8.4.3, and A.9 appropriately use the final design conditions which are essential to the analysis. However, an analysis of the intermediate conditions reaching the construction of the final design is missing.

In other words, constructability or practicality of constructing the design structures for the project is not presented. The constructability of the Recommended Plan needs to be analyzed and addressed for each of the eight contracts documented in the LOCAR FS. It needs a detailed discussion on the safety factors during the intermediate stages of the construction phase for each contract. This will provide not only credibility of the project design but also critical information to the potential contractors to better control the construction cost and implementation strategy.

It is important to note that intermediate stages during construction often create greater stress conditions and generate unsafe situations than the final design. It is therefore important to analyze and address the constructability of the Recommended Plan as presented in the FS.

### Significance - Medium

Understanding the stress conditions and unsafe situations that may occur during the intermediate stages of construction will determine if there are any unexpected risks to final project completion.

### Recommendation for Resolution

- 1. List the critical stages of the construction phase for each contract (sub-project) and perform engineering analyses of each stage of each contract.
- 2. Document the analyses and associated results demonstrating the constructability of the project.
- 3. Provide the constructability analyses results to each potential contractor during the construction bid process.

### **SFWMD Final Evaluator Response (FPC #8)**

### Concur X Non-Concur

Explanation: Based on experience with the construction of the C-43 Reservoir, the LOCAR Reservoir project has very similar soil materials, weather conditions, agricultural land setting and associated water control structures. Lessons learned from construction related issues from C-43 Reservoir were applied in the development of the LOCAR Recommended Plan and will be carried through the PED phase of the LOCAR project.

Recommendation 1: Adopt X Not Adopt

### **SFWMD Final Evaluator Response (FPC #8)**

Explanation: Additional constructability analysis and details will be applied in the PED phase of the project.

Recommendation 2: Adopt X Not Adopt

Explanation: Additional constructability analysis and details will be applied in the PED phase of the project.

Recommendation 3: Adopt X Not Adopt

Explanation: Additional constructability analysis and details will be applied in the PED phase of the project.

### Panel Final BackCheck Response (FPC #8)

X Concur Non-Concur

Explanation: The explanation to Non-Concur states that the constructability issues "will be carried through the PED phase of the LOCAR project." This is an acceptable practice to perform the constructability analyses during engineering design phase (PED phase) prior to preparation of the bid document. Similar responses to all three recommendations.

The cumulative effects analysis for listed species impacted by the construction of the reservoir, as described in Annex A, is not sufficiently developed.

### **Basis for Comment**

Annex A describes the "Harm Resulting from Habitat Loss" for each listed species that is or may be found within the area for the proposed reservoir. This section of the Annex lists large tracts of habitat loss for several species (e.g., 7,567 acres for the caracara, 7,534 acres for the Florida grasshopper sparrow, and 9,502 acres for the Eastern indigo snake).

The cumulative effects analysis concludes that the cumulative effects will result in populations of listed species being maintained in the future and, for some species, increasing their habitat. While this may be correct, the cumulative effects analysis does not provide sufficient quantitative details to support the conclusions. Details of the acres of habitat lost/gained for listed species from past and present projects and predictions of habitat gained/lost for future projects listed in Annex A should be available.

Summarizing these acreages in a table would provide a realistic estimate of the cumulative habitat changes for listed species that the proposed action and past, present, and future projects will impact. This additional analysis could reveal currently unknown impacts (positive and negative) on the acres of habitat for the listed species.

### Significance - Medium/Low

Additional details are needed to increase confidence about the conclusion of the cumulative effects analysis.

### **Recommendations for Resolution**

- 1. Collect, analyze, and summarize quantitative data about the habitat lost/gained from the past, present, and known future projects.
- 2. Add additional discussion describing the net result of the past, present, and known future projects on the long-term impact on the listed species and, if necessary, revise the conclusions.

### **SFWMD Final Evaluator Response (FPC #9)**

### Concur X Non-Concur

Explanation: The draft BA was submitted to the USACE and USFWS and all comments incorporated. The final BA has been submitted to the USFWS with all their comments addressed which is the basis for the draft Coordination Act Report recently received. Section 8 of the Final BA (page 46) includes a detailed cumulative effects analysis. Any comments to the cumulative effects analysis from USACE or USFWS have been addressed. At the present time no additional language beyond what has already been written or revised is planned to be included. Additionally, Section 6.3.3 of the EIS includes a cumulative effects write-up and a Table summarizing the effects for multiple resources including vegetation, T&E species, and Fish/Wildlife.

### **SFWMD Final Evaluator Response (FPC #9)**

Recommendation 1: Adopt X Not Adopt

Explanation: From the draft CAR received from the USFWS the cumulative effects analysis seems to be sufficient.

Recommendation 2: Adopt X Not Adopt

Explanation: From the draft CAR received from the USFWS the cumulative effects analysis seems to be sufficient.

### Panel Final BackCheck Response (FPC #9)

X Concur Non-Concur

Explanation: The Draft Fish and Wildlife Coordination Act Report, provides information that resolves this concern.

It is unclear whether the Recommended Plan meets the project objective of "increasing the availability of the water supply to existing legal water users of Lake Okeechobee commensurate with improving Lake Okeechobee ecology."

### **Basis for Comment**

The FS states one of the objectives of the LOCAR is to "increase the availability of the water supply to existing legal water users of Lake Okeechobee commensurate with improving Lake Okeechobee ecology" (FS, page 1-9). The FS Abstract states "The Recommended Plan creates additional water storage north of Lake Okeechobee to facilitate improved flexibility in the timing and distribution of water. Water can be drawn from Lake Okeechobee and stored during wet times to reduce damaging high lake stages and later be released back to the lake to reduce the impacts of low stages during dry times."

The water supply benefits come from LOCAR's contribution in keeping the Lake Okeechobee water levels within the ecologically preferred band. Thus, LOCAR provides the extra volume to store water when lake levels rise above water levels desirable for lake ecology. This stored water can be used for water supply, if needed.

However, throughout the FS, there are statements of Alternative 1 having negligible effects on water supply indicating that it only "maintains pre-Project levels of service" (FS Section 5.13.1, 5-19 and 5-20). This FS section also states "the effects from both increased volumes of water available and water shortages are influenced by the timing and routing of other projects. Therefore, the effects to water supply from Alternative 1 would be negligible."

The Recommended Plan is basically Alternative 1 with refinements for a reduced footprint to avoid environmentally sensitive uplands. However, based on the statement in Section 5.13.1, it appears that the Recommended Plan does not meet the objective of increasing the availability of the water supply to existing legal water users. The FS should be clarified as to whether the Recommended Plan meets the objective noted above or not.

### Significance – Medium/Low

Whether the Recommended Plan meets all of the project objectives needs to be clear throughout the FS.

### **Recommendation for Resolution**

- 1. Clarify in the FS if the Recommended Plan meets or does not meet the objective of increasing the availability of the water supply to existing legal water users.
- If the Recommended Plan does not meet the objective of increasing the availability of the water supply to existing legal water users, please explain how the application of the period of record that is biased towards drier weather conditions contributed to the Recommended Plan not meeting its objective related to water supply.

### **SFWMD Final Evaluator Response (FPC #10)**

X Concur

Non-Concur

Explanation: The project does meet the objective of increasing the availability of the water supply to existing legal water users. The FS will be updated to include more details about the modeling results related to water supply and the benefits observed from the project.

**Recommendation 1:** 

X Adopt

Not Adopt

Explanation: The FS will be updated to include more details about the modeling results related to water supply and the benefits observed from the project.

Recommendation 2:

Adopt

X Not Adopt

Explanation: The FS will include additional details clarifying the recommend plan meeting the objective of increasing the availability of water supply to existing legal users by being able to return water to the lake when lake levels are low and reducing the frequency the lake enters water supply cutbacks.

### Panel Final BackCheck Response (FPC #10)

X Concur

Non-Concur

An evaluation of the performance of reservoir geometry, dam geometry, and reservoir water levels against risk and uncertainty from seiche has not been assessed.

### **Basis for Comment**

Seiche—a standing wave or oscillating water level in an enclosed or partially enclosed water body—can occur at the LOCAR during changes in atmospheric pressures, wind setup, or earthquakes. The Panel notes that seiche from changes in atmospheric pressure is unlikely to occur because the LOCAR is not large enough to experience substantial changes in atmospheric pressure. Appendix H Annex A-1 presents extensive evaluation of wind setup and the dam design already accounts for wind-induced water overtopping. Seiche from wind setup will likely not oscillate higher than the highwater elevation estimated for wind setup. Thus, wind-induced seiche will likely not cause overtopping of the dam. However, a seiche can occur in the reservoir compartments during earthquakes if the earthquake frequency is near the natural frequency of the reservoir compartment.

The FS Appendix A (Engineering Appendix) Section A.7.5 (Seismicity) states that although southern Florida is a low seismicity region, the possibility exists for earthquake imposed seismic loads on Project structures. Section A.8.4.4 states that pseudo-static analyses that simulate earthquake activity will be performed in the future pre-construction engineering and design (PED) phase of the Project. Thus, although very rare, earthquakes can occur in the LOCAR project area and the PED acknowledges the possibility of earthquake occurrence. An earthquake with a frequency near the natural frequency of any of the two LOCAR compartments when LOCAR is at its Normal Full Storage Level (i.e., at a time when the freeboard before dam overtopping occurs is smallest) can cause seiche-induced oscillations of the LOCAR water surface.

### Significance - Medium/Low

If seiche occurs when the LOCAR is at its Normal Full Storage Level, the water oscillations from a seiche can increase such that it can overtop the perimeter and/or internal dams. The dam overtopping can cause erosion and damage to the dam structure.

### **Recommendations for Resolution**

- 1. Estimate the highwater in each LOCAR compartment due to seiche-induced water surface oscillations during an earthquake.
- 2. Evaluate if dam overtopping can occur from water surface oscillations from seiche. If so, evaluate if there is a need to design the perimeter and internal dams to protect these from possible erosion/damage from seiche-induced water overtopping.

### **SFWMD Final Evaluator Response (FPC #11)**

### Concur X Non-Concur

Explanation: Design Criteria Memorandum: DCM-6 Geotechnical Seismic Evaluation of CERP Dam Foundations (DCM-6) governs the seismic evaluation of high hazard CERP Dam foundations. Seiche due to earthquake activity is not likely to occur and was not identified in the U.S. Army Corps. of Engineers' Risk Assessment Probably Failure Mode Analysis for the LOCAR project.

However, seiche analysis of the reservoir will be performed. The methodology and results of this analysis will be presented in Section A.5.6 (existing Section A.5.6 References will become A.5.7 References) of Appendix A of the LOCAR Feasibility Study Report to be published in early December 2023.

Wind generated waves and oscillation are much more likely to occur in the reservoir; and are covered in detail in the wind/wave modeling sections of the LOCAR feasibility study report (Section A.5 and Annexes A-2.2 and A-2.3 of Appendix A).

Recommendation 1: X Adopt Not Adopt

Explanation: Seiche analysis will be performed as described above.

Recommendation 2: X Adopt Not Adopt

Explanation: Seiche analysis will be performed as described above.

### Panel Final BackCheck Response (FPC #11)

### X Concur Non-Concur

Explanation: The Panel concurs because the SFWMD has indicated in its response that it will perform the seiche analysis and will adopt the two recommendations. The Panel thinks these future actions by the SFWMD will evaluate the presently unknown risks due to seiche.

Documentation that the proposed 12-inch thick soil cement layer on the water side and crest of the dam embankment will withstand 10-foot wave heights was not provided.

### **Basis for Comment**

In Appendix A of the FS, Section A.8.10.2 describes a 12-inch thick soil cement layer as an appropriate erosion protection for the embankments. The proposed option includes shrinkage and crack control mechanisms along with a drainage layer beneath the soil cement to remove water from behind the system.

The 12-inch thick soil cement may provide adequate protection against wave erosion on the water side and crest of the dam embankment. However, the Panel did not see an investigation of the wave erosion and erosion protection design in the FS or the associated appendices. The proposed design may be conceptually sound but needs supporting analyses for design verification and acceptability.

### Significance - Medium/Low

Providing the details of the soil cement design allows understanding and confirmation of the adequacy of the design of the 12-inch thick soil cement against wave-induced erosion.

### **Recommendations for Resolution**

- 1. Include the details of the soil cement design analyses to improve confidence in the conceptual design of the dam erosion protection.
- 2. Describe in the FS the maintenance of the soil cement to minimize cracking over time.

### **SFWMD Final Evaluator Response (FPC #12)**

### Concur X Non-Concur

Explanation: The thickness of the proposed soil-cement revetment for the LOCAR perimeter and divider dams will be further refined in the PED phase of the project. A 12-inch thickness was selected based on previous experience concerning soil-cement revetment for similar reservoirs, using similar soil properties, wave height and storage level drawdown conditions.

### Recommendation 1: Adopt X Not Adopt

Explanation: Design of the perimeter and divider dams will be further refined in PED phase of the project.

### Recommendation 2: Adopt X Not Adopt

Explanation: The design is too preliminary at this phase and the maintenance will be described during the PED phase.

### Panel Final BackCheck Response (FPC #12)

### X Concur

Non-Concur

Explanation: The explanation to Non-Concur states that the design is too preliminary at this phase and that "The thickness of the proposed soil-cement revetment for the LOCAR perimeter and divider dams will be further refined in the PED phase of the project." This is acceptable as long as they are addressed during engineering design phase (PED phase) prior to preparation of the bid document. Similar responses to all two recommendations.

No explanation of the application of IWR Planning Suite CE/ICA is provided in the study documents.

### **Basis for Comment**

The Panel is not able to assess the adequacy and acceptability of the study analyses used to identify Best Buy alternatives or select the Recommended Plan. Appendix G LOCAR Benefit Model, Section G.3.3 Lake Okeechobee Alternative Performance, page G-16 states: "The AAHUs for Lake Okeechobee will be combined with the Northern Estuaries HUs for the storage cost effectiveness and incremental cost analysis (CE/ICA). The CE/ICA is evaluated in Section G.5.4." There is no Section G.5.4.

Section G.5 Summary of Alternative Performance, page G-28 presents Table G-13. Total Storage HUs for Each Storage Alternative and Table G-14. Cost-effectiveness and Incremental Cost Analysis Inputs along with Figure G-17. Annual average habitat units and Figure G-18. Annual average habitat units but no explanation of what they mean or how they are used to select the Recommended Plan is provided.

### Significance - Medium/Low

This missing or incomplete technical information affects the understanding and completeness of the study documents, and there is uncertainty whether the missing information will affect the Recommended Plan.

### **Recommendation for Resolution**

1. Include a narrative description of the CE/ICA analysis in Appendix G with references to support interpretation of the model output and selection of the Recommended Plan.

# SFWMD Final Evaluator Response (FPC #13) X Concur Non-Concur Explanation: Additional details will be added to the report to include a narrative description of CE/ICA Analysis in Appendix G. Recommendation 1: X Adopt Not Adopt Explanation: Report revisions will be made as described above. Panel Final BackCheck Response (FPC #13) X Concur Non-Concur

It is unclear why the sensitivity analysis of a previous version of the Recommended Plan is being used to evaluate the effects of changing pool elevation and the top of embankment elevation rather than the current version.

### **Basis for Comment**

Appendix A Section A.8.9 presents a sensitivity analysis for various scenarios of the design alternative but does not present a sensitivity analysis of the proposed Recommended Plan. The section states "A sensitivity analysis was performed on a previous version of the analyses to evaluate the effects of changing pool elevation and the top of embankment elevation" (Appendix A, page A.8-12).

Without information on how the previous version differs from the proposed version, it is not possible to determine if the sensitivity analysis that was conducted accurately represents the effects of changing pool elevations and top of embankment elevations for the proposed Recommended Plan. Information on how the previous version differs from the current version should be included along with an explanation of why the PDT believes the sensitivity analysis accurately represents the proposed version of the Recommended Plan.

### Significance - Low

Clarifying the differences between the previous version and the proposed version of the Recommended Plan and documenting why the reported version accurately represents the current version allows for a complete understanding of why the previous version analysis was used.

### **Recommendation for Resolution**

1. Provide a detailed discussion clarifying the difference between the two versions of the Recommended Plan (previous and current) and any explanations as to why the previous version accurately represents the current version.

### SFWMD Final Evaluator Response (FPC #14)

X Concur Non-Concur

Explanation: In the upcoming Final LOCAR Feasibility Study Report (scheduled to be completed in early December 2023), the sensitivity analysis presented in Appendix A, Section A.8.9 will be updated to be consistent with the design of the Recommended Plan as presented in the Final LOCAR Feasibility Study report.

Recommendation 1: X Adopt Not Adopt

Explanation: If warranted for clarification purposes, the description between the two analyses will be described in detail for the Final LOCAR FS.

### Panel Final BackCheck Response (FPC #14)

X Concur Non-Concur

**December 2023 IEPR** 



January 10, 2024

Elizabeth Caneja South Florida Water Management District 3301 Gun Club Road MS 8410 West Palm Beach, FL 33406

Purchase Order No. 4500142609
SUBMITTAL OF DELIVERABLE: Independent External Peer Review (IEPR) of the North of Lake Okeechobee
Storage Reservoir Section 203 Study Lake Okeechobee Component A Reservoir Feasibility Study: Revised Final Report

Dear Ms. Caneja:

This letter accompanies the submission of the Revised Final Report for the Independent External Peer Review (IEPR) of the North of Lake Okeechobee Storage Reservoir Section 203 Study Lake Okeechobee Component A Reservoir Feasibility Study. The final report has been updated to include information on the Supplemental Review that was conducted in December 2023/January 2024.

Battelle assures that this report is compliant with the requirements of ER 1165-2-217. Following this submission, Battelle will supply through a separate email a Word file in which the Project Team can develop Draft Evaluator Responses following the normal requirements of USACE DrChecks program along with guidance on the next steps.

Please contact me at 781-681-5510 if you have any technical questions regarding this submittal.

Sincerely,

Lynn A. McLeod, CEP, PMP


Lynn a M'Leod


**Project Manager** 

encl.

# Revised Final Independent External Peer Review Report

North of Lake Okeechobee Storage Reservoir Section 203 Study Lake Okeechobee Component A Reservoir Feasibility Study





# Revised Final Independent External Peer Review Report

North of Lake Okeechobee Storage Reservoir Section 203 Study Lake Okeechobee Component A Reservoir Feasibility Study


Prepared by

Battelle 505 King Avenue Columbus, Ohio 43201

for

South Florida Water Management District 3301 Gun Club Road West Palm Beach, FL 33406

January 10, 2024



# Revised Final Independent External Peer Review Report North of Lake Okeechobee Storage Reservoir Section 203 Study Lake Okeechobee Component A Reservoir Feasibility Study

## **Executive Summary**

#### **Project Background and Purpose**

The south Florida ecosystem includes the Everglades, which encompasses 18,000 square miles from Orlando to the Florida Reef Tract. Everglades National Park (the largest national park east of the Mississippi River, comprising a significant portion of the greater Everglades Ecosystem) is a World Heritage Site, an International Biosphere Preserve and a Wetland of International Importance. The Everglades and the south Florida ecosystem are affected by many factors such as competing demands for recreation, development, and natural and commercial resources and include 68 federally listed threatened and endangered plants and animals.

The Central and Southern Florida (C&SF) project, authorized by Congress in 1948, expanded the existing network of canals, levees, water storage areas and water control structures in south Florida. Project objectives include flood control, regional water supply, prevention of saltwater intrusion, water supply to Everglades National Park, preservation of fish and wildlife, recreation and navigation. While fulfilling these objectives, the project has had unintended adverse effects on the natural environment by disrupting the pre-existing hydrologic regime of the Everglades and south Florida ecosystem. As a result, in 1996, the U.S. Army Corps of Engineers (USACE), in conjunction with the South Florida Water Management District (SFWMD), was directed to develop a comprehensive plan to restore, preserve and protect the south Florida ecosystem while providing for other water-related needs of the region such as water quality and flood protection. The resulting plan was submitted to Congress on July 1, 1999, and consists of proposed structural and operational modifications to the C&SF project.

The recommended plan, identified as the Comprehensive Everglades Restoration Plan (CERP), was approved to provide a framework for the restoration of the natural system under Section 601 of the Water Resources Development Act of 2000. The plan, as documented in the Comprehensive Review Study (Yellow Book), consists of 68 different components that work together, to restore, preserve and protect the south Florida ecosystem while providing for other water-related needs of the region. The CERP components will be implemented over an approximate 40-year period. Together, these components will benefit the ecological function of more than 2.4 million acres of the south Florida ecosystem by improving and/or restoring the proper quantity, quality, timing and distribution of water in the natural system while also addressing other concerns such as urban and agricultural water supply and maintaining existing levels of flood protection. The CERP intends to achieve more natural flows by re-directing current flows that go straight to tide, to a more restored flow of water that is distributed throughout the system similar to the pre-drainage conditions.

Since 2000, much progress has been made. Construction has begun on the first generation of CERP projects authorized by Congress. These include the Picayune Strand Restoration, Indian River Lagoon South, and C-44 Reservoir and Stormwater Treatment Area projects. Congressional authorization has been received for the second generation of CERP projects, including Biscayne Bay Coastal Wetlands-Phase 1, Caloosahatchee River (C-43) West Basin Storage Reservoir, and C-111 Spreader Canal Western Project, which are already under construction or are operational, and the Broward County Water Preserve Areas project, which is currently being designed. The Central Everglades Planning Project (CEPP) was authorized in 2016 and construction of the Everglades Agriculture Area Reservoir began in February 2023. All of these CERP projects contribute significant ecological benefits to the system and specific regional habitats in which they are located. Although substantial progress has been made through the previously authorized projects, additional storage features north of Lake Okeechobee are needed to achieve CERP goals.

CERP Component A. The Lake Okeechobee Component A Reservoir (LOCAR) Feasibility Study (FS), or Component A in the Yellow Book, is included in CERP, which was approved by Congress as a framework for the restoration of the natural system under Section 601 of the Water Resources Development Act (WRDA) of 2000. CERP, as documented in the 1999 Restudy, consists of 68 components. The purpose of Component A is to detain water in a 200,000 acre-foot aboveground storage reservoir during wet periods for later use during dry periods to Lake Okeechobee. Increased storage capacity, north of Lake Okeechobee, would reduce the duration and frequency of both high and low water levels in Lake Okeechobee that are stressful to the lake's littoral ecosystems and cause large discharges from the lake that are damaging to the downstream estuary ecosystems.

The Integrated Delivery Schedule (IDS) provides an overall strategy for project planning, design, and construction of federal projects that are cost-shared with local sponsors as part of the South Florida Ecosystem Restoration Program. The IDS, required as part of the CERP Programmatic Regulations, is based on ecosystem needs, benefits, costs, and available funding. It helps restoration planners, stakeholders, and public focus on priorities, opportunities, and challenges, and provides a path forward to complete construction on previously authorized projects while outlining the next projects to undergo planning and design. The current project planning and anticipated benefits for LOCAR are consistent with the sequencing of projects in the IDS and included in the next generation of CERP project features to provide restoration benefits.

**Section 203 Feasibility Study.** SFWMD, as local sponsor to CERP, has prepared this LOCAR FS and Environmental Impact Statement (EIS). The SFWMD initiated the LOCAR FS in 2023 as the non-federal interest in response to Florida Governor's Executive Order 23-06. The goal of LOCAR is to construct Component A of CERP. Similar aboveground storage reservoirs are being constructed to the east, south, and west of Lake Okeechobee.

The SFWMD is preparing this FS pursuant to Section 203 of the WRDA of 1986, as amended, for submission to the Assistant Secretary of the Army for Civil Works (ASA[CW]). The Jacksonville District, USACE is the federal agency, acting on the SFWMD's behalf, and intends to prepare a National Environmental Policy Act (NEPA, Title 40 of the Code of Federal Regulations, Chapter V, Parts 1500 through 1508) EIS to support the ASA(CW) review of the FS. Section 203 authorizes non-federal interests to undertake FSs of proposed water resources development projects for submission to the ASA(CW). Upon approval of the SFWMD LOCAR FS by the Governing Board of the SFWMD and the ASA(CW), the recommended plan will be submitted to Congress for authorization.

LOCAR expands upon previously authorized projects and ongoing studies to continue progress towards achievement of the level of restoration envisioned for CERP. LOCAR is focused on aboveground water storage north of Lake Okeechobee. Since the original CERP planning was completed in 1999, new studies, policy guidance, data collection, pilot projects, and improvements in hydrologic systems modeling capabilities allowed for refining the knowledge base and approach in ecosystem restoration. This refined approach is used to maximize project benefits and reduce costs and risks to achieve the CERP goals.

The project area covers a portion of the Lake Okeechobee Watershed in Florida including Glades and Highlands Counties, along with the Seminole Tribe of Florida Brighton Reservation. The study area includes the project area in the Indian Prairie Basin, along with Lake Okeechobee and the Caloosahatchee and St. Lucie estuaries.

#### **Independent External Peer Review Process**

Independent, objective peer review is regarded as a critical element in ensuring the reliability of scientific analysis. SFWMD is conducting an Independent External Peer Review (IEPR) of the North of Lake Okeechobee Storage Reservoir Section 203 Study LOCAR FS (hereinafter: SFWMD LOCAR FS IEPR) which is being prepared for the USACE under the authority granted by Section 203 of the WRDA of 1986 (P.L. 99-662). As a 501(c)(3) non-profit science and technology organization, Battelle is independent, free from conflicts of interest (COIs), and meets the requirements for an Outside Eligible Organization (OEO) described in USACE (2021). Battelle has experience in establishing and administering peer review panels for USACE and was engaged to coordinate this SFWMD LOCAR IEPR. The IEPR was conducted following USACE and Office of Management and Budget (OMB) guidance described in USACE (2021) and OMB (2004). This final report presents the Final Panel Comments of the IEPR Panel (the Panel). Details regarding the IEPR (including the process for selecting panel members, the panel members' biographical information and expertise, and the charge submitted to the Panel to guide its review) are presented in appendices.

Based on the technical content of the decision documents and the overall scope of the project, Battelle identified potential candidates for the Panel in the following key technical areas: Civil Works planning/economics, environmental/ecological evaluation, hydraulic engineering, and geotechnical engineering. Battelle screened the candidates to identify those most closely meeting the selection criteria and evaluated them for COIs and availability. SFWMD was given the list of final candidates to independently confirm that they had no COIs, and Battelle made the final selection of the four-person Panel.

The Panel received electronic versions of the decision documents (2,244 pages in total), along with a charge that solicited comments on specific sections of the documents to be reviewed. Following guidance provided in USACE (2021) and OMB (2004), SFWMD provided the charge questions, which were included in the draft and final Work Plans.

The SFWMD Project Delivery Team (PDT) briefed the Panel and Battelle during a kick-off meeting held via teleconference at the start of the review to provide the Panel an opportunity to ask questions of SFWMD and clarify uncertainties. Other than Battelle-facilitated teleconferences, there was no direct communication between the Panel and SFWMD during the peer review process. The Panel produced individual comments in response to the charge questions.

IEPR panel members reviewed the decision documents individually and produced individual comments in response to the charge questions. The panel members then met via teleconference with Battelle to review

key technical comments and reach agreement on the Final Panel Comments to be provided to SFWMD. Each Final Panel Comment was documented using a four-part format consisting of (1) a comment statement; (2) the basis for the comment; (3) the significance of the comment (high, medium/high, medium, medium/low, or low); and (4) recommendations on how to resolve the comment.

During this review, 14 Final Panel Comments were identified and documented. Of these, one has been identified as medium/high significance, seven have medium significance, five have medium/low significance, and one has low significance.

After completion of the original review, design changes were made to the project that impacted portions of the engineering plan and associated cost assessment. At USACE's request, a supplemental review of the changes was conducted. Based on the information that was updated throughout the document, it was determined by Battelle and the panel members that only the hydraulic engineer and geotechnical engineer would need to review the changes. The two engineers reviewed the updated documents and determined that no additional Final Panel Comments were necessary.

#### **Results of the Independent External Peer Review**

The panel members agreed on their "assessment of the adequacy and acceptability of the economic, engineering, and environmental methods, models, and analyses used" (USACE, 2021) in the SFWMD LOCAR FS review documents. Table ES-1 lists the Final Panel Comment statements by level of significance. The full text of the Final Panel Comments is presented in Section 4.2 of this report. The following summarizes the Panel's findings.

Based on the Panel's review, the report is well-written, comprehensive, and presents well supported engineering and environmental analysis and plan formulation. The report provided a balanced assessment of the economic, engineering, and environmental issues of the overall project; however, the Panel identified several elements of the project where additional analysis is warranted and places where clarification of project findings, objectives, and assumptions need to be documented or revised.

**Plan Formulation/Economics:** While the plan formulation process generally followed normal procedures of identifying a variety of alternatives and assessing them against the project objectives, the Panel is concerned whether the Recommended Plan will actually be actionable. Throughout the FS and Appendix E, there are repeated statements that SFWMD sought willing sellers for the purchase of the required acreage to implement the Recommended Plan. However, Appendix D indicates that there is a single corporate landowner who has indicated that they are not willing to sell. Without the property to build the reservoir on, the Recommended Plan will not be actionable as currently proposed. Given the time and cost it takes to go through other actions such as legal condemnation, the Panel is concerned about the ability of this plan to move forward.

Although stated as being a part of Appendix G LOCAR Benefit Model, the cost effectiveness and incremental cost analysis (CE/ICA) was not provided in the document. Therefore, the Panel could not assess the CE/ICA for risk, uncertainty, or accuracy during this review.

**Environmental:** The positive and negative effects of implementing LOCAR on the natural resources in Lake Okeechobee were thoroughly detailed, well documented, and consistent with the analyses used in other CERP projects. The Panel noted that the conversion of uplands to aquatic environment in each of the Alternatives represents a significant land use change that has not been accounted for during selection

of the National Ecosystem Restoration (NER) Plan. The impacts on the habitats at the proposed reservoir sites should be expressed in terms of habitat units (HUs) lost or gained and should be added to the values in the FS to provide a more complete picture of the net HUs created from each alternative.

The Panel is also concerned about how the HUs are currently calculated. Appendix G states the combined performance measure (PM) score is multiplied "by 450,000 acres, as lake state conditions are considered to impact the entire lake" (page G-9). However, when discussing the benefits of LOCAR to Lake Okeechobee within the FS, the discussion focuses on lake stages and how that impacts the vegetation in the lake's littoral zone and the wildlife that use this area. What is unclear is if changes to lake levels really impact the entire lake, therefore supporting the use of the entire 450,000 acres in the calculation of HUs or whether only the littoral zone should be used in that calculation.

Two additional topics that the Panel believes need further discussion in the EIS are environmental justice (EJ) and planning for identification and cleanup of hazardous, toxic, and radioactive wastes (HTRW). Appendix C states the project does not adversely affect any minority or low-income population. However, the EJ analysis does not appear to be based on currently accepted methodology for determining if an EJ population is present. The Panel also noted that activities conducted over the past 100 years in this area will likely have resulted in HTRWs being present in at least some of this land. Based on regional limitations on fish consumption, if left in the soil there is a likelihood of these chemicals ending up bioaccumulating in species targeted by recreational fishermen as has been experienced in other local areas including Lake Okeechobee.

**Engineering:** The hydraulic analysis and modeling done for the preliminary conceptual design of the perimeter and interior dams used the latest science, guidance, and state-of-the-art models. The Panel also noted that the seepage and stability analysis modeling is comprehensive. However, there were several instances where the Panel was concerned that assumptions used in the analysis of alternatives could be incorrect and potentially will result in an underestimation of costs or an inability to meet the expected benefits.

The Panel is concerned that some of the construction costs are underestimated. For example, based on real world experiences over the past several years, the fuel costs are underestimated. In another instance, bridge construction costs from 10 to 20 years ago have been presented but it is unclear how they have been used or adjusted to reflect current market costs. If not properly escalated, these costs could be a lot lower than incurred.

When reviewing the Regional Simulation Model BASINS (RSMBN) modeling the Panel identified that approximately 58% of the data used were from dry years while the more recent wet conditions represented only 42% of the data. As the period of record is biased towards drier weather conditions, it is possible that large Lake Okeechobee water conveyances to the LOCAR reservoir and releases to the St. Lucie and Caloosahatchee estuaries may have been underestimated and water shortage cutbacks may have been overestimated in the RSMBN modeling of the alternatives.

The Panel also noted that additional analyses of the constructability of the Recommended Plan should be conducted that are focused on the intermediate stages during construction. These intermediate stages often create greater stress conditions than the final design and generate unsafe situations. Therefore, it is important to analyze and address the constructability of the Recommended Plan as presented in the FS.

Table ES-1. Overview of 14 Final Panel Comments Identified by the SFWMD LOCAR FS IEPR Panel

No.	Final Panel Comment					
Sign	Significance – Medium/High					
1	The FS is unclear whether the Recommended Plan is actionable given that the acreage needed for this project is owned by a single corporate landowner who has indicated they are not willing to sell.					
Sign	Significance – Medium					
2	The effects of changes to the habitats at the proposed project and alternative sites were not included in calculating the alternative's contribution to the NER plan.					
3	Construction-associated costs related to sheetpile dewatering and bridge construction are underestimated.					
4	Evidence that supports multiplying the PM score by the acreage of the entire lake was not provided.					
5	The FS, Annexes, and Appendices do not identify if there are any minority or low-income populations present in the study area.					
6	The FS, Annexes, and Appendices do not provide a plan for remediating the LOCAR Feature (reservoir) soils to reduce HTRW from entering the water column once the reservoir is constructed.					
7	Use of the 1965 to 2016 period of record in the RSMBN modeling potentially biased the results towards drier weather conditions than what is likely to occur in the LOCAR project life.					
8	The constructability of the Recommended Plan needs to be analyzed and addressed.					
Significance – Medium/Low						
9	The cumulative effects analysis for listed species impacted by the construction of the reservoir, as described in Annex A, is not sufficiently developed.					
10	It is unclear whether the Recommended Plan meets the project objective of "increasing the availability of the water supply to existing legal water users of Lake Okeechobee commensurate with improving Lake Okeechobee ecology."					

Table ES-1. Overview of 14 Final Panel Comments Identified by the SFWMD LOCAR FS IEPR Panel (continued)

No.	Final Panel Comment			
11	An evaluation of the performance of reservoir geometry, dam geometry, and reservoir water levels against risk and uncertainty from seiche has not been assessed.			
12	Documentation that the proposed 12-inch thick soil cement layer on the water side and crest of the dam embankment will withstand 10-foot wave heights was not provided.			
13	No explanation of the application of USACE Institute for Water Resources (IWR) Planning Suite CE/ICA is provided in the study documents.			
Significance – Low				
14	It is unclear why the sensitivity analysis of a previous version of the Recommended Plan is being used to evaluate the effects of changing pool elevation and the top of embankment elevation rather than the current version.			



This page is intentionally left blank.

## **Table of Contents**

		F	Page
Exe	cutive Su	ımmary	i
1.	INTROE	DUCTION	1
2.	PURPO	SE OF THE IEPR	3
3.	МЕТНО	DS FOR CONDUCTING THE IEPR	4
4.	RESUL	TS OF THE IEPR	4
	4.1 Su	mmary of Final Panel Comments	4
		nal Panel Comments	
5.	REFERI	ENCES	24
Арр	endix A.	IEPR Process for the SFWMD LOCAR FS Project	
Appendix B.		Identification and Selection of IEPR Panel Members for the SFWMD LOCAR FS Projec	t
App	endix C.	Final Charge for the SFWMD LOCAR FS IEPR	
List	of Tabl	les	
		F	Page
Tabl	e ES-1.	Overview of 14 Final Panel Comments Identified by the SEWMD LOCAR ES IEPR Panel	vi

### LIST OF ACRONYMS

ASA(CW) Assistant Secretary of the Army for Civil Works

ATR Agency Technical Review

BDR Bridge Development Report

**C&SF** Central and Southern Florida

CE/ICA Cost Effectiveness/Incremental Cost Analysis

**CEPP** Central Everglades Planning Project

CEQ Council on Environmental Quality

**CERP** Comprehensive Everglades Restoration Plan

CFS Cubic Feet Per Second

COI Conflict of Interest

**EA** Environmental Assessment

EFH Essential Fish Habitat
EJ Environmental Justice

ElS Environmental Impact Statement

**EPA** U.S. Environmental Protection Agency

ER Engineer Regulation

**ERDC** Engineer Research and Development Center

FEMA Federal Emergency Management Agency

FS Feasibility Study

**H&H** Hydrologic and Hydraulic

HTRW Hazardous, Toxic, and Radioactive Wastes

HU Habitat Unit

IDS Integrated Delivery Schedule

IEPR Independent External Peer Review

IWR Institute for Water Resources

Locar Lake Okeechobee Component A Reservoir

MCACES Micro-Computer Aided Cost Estimating System

NEPA National Environmental Policy Act

NER National Ecosystem Restoration

O&M Operation and Maintenance

#### SFWMD LOCAR FS IEPR | Revised Final IEPR Report

OEO Outside Eligible Organization

OMB Office of Management and Budget

PED Pre-Construction Engineering and Design

PDT Project Delivery Team

PM Performance Measure

**RSMBN** Regional Simulation Model BASINS

SFWMD South Florida Water Management District

TBD To Be Determined

**USACE** United States Army Corps of Engineers

**USFWS** United States Fish and Wildlife Service

WRDA Water Resources Development Act



This page is intentionally left blank.

#### 1. INTRODUCTION

The south Florida ecosystem includes the Everglades, which encompasses 18,000 square miles from Orlando to the Florida Reef Tract. Everglades National Park (the largest national park east of the Mississippi River, comprising a significant portion of the greater Everglades Ecosystem) is a World Heritage Site, an International Biosphere Preserve and a Wetland of International Importance. The Everglades and the south Florida ecosystem are affected by many factors such as competing demands for recreation, development, and natural and commercial resources and include 68 federally listed threatened and endangered plants and animals.

The Central and Southern Florida (C&SF) project, authorized by Congress in 1948, expanded the existing network of canals, levees, water storage areas and water control structures in south Florida. Project objectives include flood control, regional water supply, prevention of saltwater intrusion, water supply to Everglades National Park, preservation of fish and wildlife, recreation and navigation. While fulfilling these objectives, the project has had unintended adverse effects on the natural environment by disrupting the pre-existing hydrologic regime of the Everglades and south Florida ecosystem. As a result, in 1996, the U.S. Army Corps of Engineers (USACE), in conjunction with the South Florida Water Management District (SFWMD), was directed to develop a comprehensive plan to restore, preserve and protect the south Florida ecosystem while providing for other water-related needs of the region such as water quality and flood protection. The resulting plan was submitted to Congress on July 1, 1999, and consists of proposed structural and operational modifications to the C&SF project.

The recommended plan, identified as the Comprehensive Everglades Restoration Plan (CERP), was approved to provide a framework for the restoration of the natural system under Section 601 of the Water Resources Development Act of 2000. The plan, as documented in the Comprehensive Review Study (Yellow Book), consists of 68 different components that work together, to restore, preserve and protect the south Florida ecosystem while providing for other water-related needs of the region. The CERP components will be implemented over an approximate 40-year period. Together, these components will benefit the ecological function of more than 2.4 million acres of the south Florida ecosystem by improving and/or restoring the proper quantity, quality, timing and distribution of water in the natural system while also addressing other concerns such as urban and agricultural water supply and maintaining existing levels of flood protection. The CERP intends to achieve more natural flows by re-directing current flows that go straight to tide, to a more restored flow of water that is distributed throughout the system similar to the pre-drainage conditions.

Since 2000, much progress has been made. Construction has begun on the first generation of CERP projects authorized by Congress. These include the Picayune Strand Restoration, Indian River Lagoon South, and C-44 Reservoir and Stormwater Treatment Area projects. Congressional authorization has been received for the second generation of CERP projects, including Biscayne Bay Coastal Wetlands-Phase 1, Caloosahatchee River (C-43) West Basin Storage Reservoir, and C-111 Spreader Canal Western Project, which are already under construction or are operational, and the Broward County Water Preserve Areas project, which is currently being designed. The Central Everglades Planning Project (CEPP) was authorized in 2016 and construction of the Everglades Agriculture Area Reservoir began in February 2023. All of these CERP projects contribute significant ecological benefits to the system and specific regional habitats in which they are located. Although substantial progress has been made through the previously authorized projects, additional storage features north of Lake Okeechobee are needed to achieve CERP goals.

CERP Component A. The Lake Okeechobee Component A Reservoir Feasibility Study (LOCAR FS), or Component A in the Yellow Book, is included in CERP, which was approved by Congress as a framework for the restoration of the natural system under Section 601 of Water Resources Development Act (WRDA) of 2000. CERP, as documented in the 1999 Restudy, consists of 68 components. The purpose of Component A is to detain water in a 200,000 acre-foot aboveground storage reservoir during wet periods for later use during dry periods to Lake Okeechobee. Increased storage capacity, north of Lake Okeechobee, would reduce the duration and frequency of both high and low water levels in Lake Okeechobee that are stressful to the lake's littoral ecosystems and cause large discharges from the lake that are damaging to the downstream estuary ecosystems.

The Integrated Delivery Schedule (IDS) provides an overall strategy for project planning, design, and construction of federal projects that are cost-shared with local sponsors as part of the South Florida Ecosystem Restoration Program. The IDS, required as part of the CERP Programmatic Regulations, is based on ecosystem needs, benefits, costs, and available funding. It helps restoration planners, stakeholders, and public focus on priorities, opportunities, and challenges, and provides a path forward to complete construction on previously authorized projects while outlining the next projects to undergo planning and design. The current project planning and anticipated benefits for LOCAR are consistent with the sequencing of projects in the IDS and included in the next generation of CERP project features to provide restoration benefits.

Section 203 Feasibility Study. SFWMD, as local sponsor to CERP, has prepared this LOCAR FS and Environmental Impact Statement (EIS). The SFWMD initiated the LOCAR FS in 2023 as the non-federal interest in response to Florida Governor's Executive Order 23-06. The goal of LOCAR is to construct Component A of CERP. Similar aboveground storage reservoirs are being constructed to the east, south, and west of Lake Okeechobee.

The SFWMD is preparing this FS pursuant to Section 203 of the WRDA of 1986, as amended, for submission to the Assistant Secretary of the Army for Civil Works (ASA[CW]). The Jacksonville District, USACE is the federal agency, acting on the SFWMD's behalf, and intends to prepare a National Environmental Policy Act (NEPA, Title 40 of the Code of Federal Regulations, Chapter V, Parts 1500 through 1508) EIS to support the ASA(CW) review of the FS. Section 203 authorizes non-federal interests to undertake feasibility studies of proposed water resources development projects for submission to the ASA(CW). Upon approval of the SFWMD LOCAR FS by the Governing Board of the SFWMD and the ASA(CW), the recommended plan will be submitted to Congress for authorization.

LOCAR expands upon previously authorized projects and ongoing studies to continue progress towards achievement of the level of restoration envisioned for CERP. LOCAR is focused on aboveground water storage north of Lake Okeechobee. Since the original CERP planning was completed in 1999, new studies, policy guidance, data collection, pilot projects, and improvements in hydrologic systems modeling capabilities allowed for refining the knowledge base and approach in ecosystem restoration. This refined approach is used to maximize project benefits and reduce costs and risks to achieve the CERP goals.

The project area covers a portion of the Lake Okeechobee Watershed in Florida including Glades and Highlands Counties, along with the Seminole Tribe of Florida Brighton Reservation. The study area includes the project area in the Indian Prairie Basin, along with Lake Okeechobee and the Caloosahatchee and St. Lucie estuaries.

Independent, objective peer review is regarded as a critical element in ensuring the reliability of scientific analysis. The objective of the work described here was to conduct an Independent External Peer Review (IEPR) of the North of Lake Okeechobee Storage Reservoir Section 203 Study LOCAR FS (hereinafter: SFWMD LOCAR FS IEPR) in accordance with procedures described in the Department of the Army, USACE, Engineer Regulation (ER) *Civil Works Review Policy* (ER 1165-2-217) (USACE, 2021) and the Office of Management and Budget (OMB), *Final Information Quality Bulletin for Peer Review* (OMB, 2004). Supplemental guidance on evaluation for conflicts of interest (COIs) was obtained from the *Policy on Committee Composition and Balance and Conflicts of Interest for Committees Used in the Development of Reports* (The National Academies, 2003).

For this project, an initial IEPR was conducted on the publicly released draft version of the project documents and, at USACE's request, a supplemental review was conducted on changes made to the project documents after the release. The entire Panel reviewed the initial documents. The supplemental review was performed by the hydraulic engineer and the geotechnical engineer as the only portions that changed were related to the engineering of the impoundment area and cost changes associated with the change in construction.

This final report presents the Final Panel Comments of the IEPR Panel (the Panel) on the existing engineering, economic, environmental, and plan formulation analyses contained in the SFWMD LOCAR FS review documents (see Appendix A for a listing of the initial documents reviewed and the supplemental documents reviewed). Appendix A describes in detail how the IEPR was planned and conducted, including the schedule followed in executing the IEPR. Appendix B provides biographical information on the IEPR panel members and describes the method Battelle followed to select them. Appendix C presents the final charge to the IEPR panel members for their use during the review; the final charge was submitted to SFWMD in the final Work Plan according to the schedule listed in Table A-1.

#### 2. PURPOSE OF THE IEPR

To ensure that documents USACE relies upon to make decisions are supported by the best scientific and technical information, USACE has implemented a peer review process that uses IEPR to complement the Agency Technical Review, as described in USACE (2021). This process is also required to be implemented to project documents prepared under authorization of Section 203 of the WRDA.

In general, the purpose of peer review is to strengthen the quality and credibility of the SFWMD-developed decision documents for water resource projects in support of the USACE Civil Works program. IEPR provides an independent assessment of the engineering, economic, environmental, and plan formulation analyses of a project study. In particular, IEPR addresses the technical soundness of the project study's assumptions, methods, analyses, and calculations and identifies the need for additional data or analyses to make a good decision regarding implementation of alternatives and recommendations.

In this case, the IEPR of the SFWMD LOCAR FS was conducted and managed using contract support from Battelle, which is an Outside Eligible Organization (OEO) (as defined by ER 1165-2-217). Battelle, a 501(c)(3) organization under the U.S. Internal Revenue Code, has experience conducting IEPRs for USACE, for state and local agencies, and for industrial clients. Prior to contracting for the SFWMD LOCAR IEPR, Battelle completed an internal organizational COI screening to ensure that Battelle was free from COIs before conducting the IEPR.

#### 3. METHODS FOR CONDUCTING THE IEPR

The methods used to conduct the IEPR are briefly described in this section; a detailed description can be found in Appendix A. The original IEPR was completed in accordance with established due dates for milestones and deliverables as part of the final Work Plan; the due dates are based on the award/effective date and the receipt of review documents. The supplemental review was conducted based upon receipt of the updated review documents.

Battelle identified, screened, and selected four panel members to participate in the IEPR based on their expertise in the following disciplines: Civil Works planning/economics, environmental/ecological evaluation, hydraulic engineering, and geotechnical engineering. As noted above only the hydraulic engineer and geotechnical engineer participated in the supplemental document review. During the original IEPR, the Panel reviewed the SFWMD LOCAR FS documents and produced 14 Final Panel Comments in response to 12 charge questions provided by SFWMD for the review. This charge also included two overview questions added by Battelle, for a total of 14 questions. For the supplemental review, the two engineers used the same set of charge questions. No additional Final Panel Comments were identified during this review.

Battelle instructed the Panel to develop the Final Panel Comments using a standardized four-part structure:

- 1. Comment Statement (succinct summary statement of concern)
- 2. Basis for Comment (details regarding the concern)
- 3. Significance (high, medium/high, medium, medium/low, or low; in accordance with specific criteria for determining level of significance)
- 4. Recommendation(s) for Resolution (at least one implementable action that could be taken to address the Final Panel Comment).

Battelle reviewed all Final Panel Comments for accuracy, adherence to USACE regulations (ER 1165-2-217), and completeness prior to determining that they were final and suitable for inclusion in the Final IEPR Report. There was no direct communication between the Panel and SFWMD during the preparation of the Final Panel Comments. The Panel's findings are summarized in Section 4.1; the Final Panel Comments are presented in full in Section 4.2.

#### 4. RESULTS OF THE IEPR

This section presents the results of the IEPR and the supplemental review. A summary of the Panel's findings and the full text of the Final Panel Comments are provided.

#### 4.1 Summary of Final Panel Comments

The panel members agreed on their "assessment of the adequacy and acceptability of the economic, engineering, and environmental methods, models, and analyses used" (USACE, 2021) in the SFWMD LOCAR FS review documents. The following summarizes the Panel's findings.

Based on the Panel's review, the report is well-written, comprehensive, and presents well supported engineering and environmental analysis and plan formulation. The report provided a balanced assessment of the economic, engineering, and environmental issues of the overall project; however, the

Panel identified several elements of the project where additional analysis is warranted and places where clarification of project findings, objectives, and assumptions need to be documented or revised.

Plan Formulation/Economics: While the plan formulation process generally followed normal procedures of identifying a variety of alternatives and assessing them against the project objectives, the Panel is concerned whether the Recommended Plan will actually be actionable. Throughout the FS and Appendix E, there are repeated statements that SFWMD sought willing sellers for the purchase of the required acreage to implement the Recommended Plan. However, Appendix D indicates that there is a single corporate landowner who has indicated that they are not willing to sell. Without the property to build the reservoir on, the Recommended Plan will not be actionable as currently proposed. Given the time and cost it takes to go through other actions such as legal condemnation, the Panel is concerned about the ability of this plan to move forward.

Although stated as being a part of Appendix G LOCAR Benefit Model, the cost effectiveness and incremental cost analysis (CE/ICA) was not provided in the document. Therefore the Panel could not assess the CE/ICA for risk, uncertainty, or accuracy during this review.

Environmental: The positive and negative effects of implementing LOCAR on the natural resources in Lake Okeechobee were thoroughly detailed, well documented, and consistent with the analyses used in other CERP projects. The Panel noted that the conversion of uplands to aquatic environment in each of the Alternatives represents a significant land use change that has not been accounted for during selection of the National Ecosystem Restoration (NER) Plan. The impacts on the habitats at the proposed reservoir sites should be expressed in terms of habitat units (HUs) lost or gained and should be added to the values in the FS to provide a more complete picture of the net HUs created from each alternative.

The Panel is also concerned about how the HUs are currently calculated. Appendix G states the combined performance measure (PM) score is multiplied "by 450,000 acres, as lake state conditions are considered to impact the entire lake" (page G-9). However, when discussing the benefits of LOCAR to Lake Okeechobee within the FS, the discussion focuses on lake stages and how that impacts the vegetation in the lake's littoral zone and the wildlife that use this area. What is unclear is if changes to lake levels really impact the entire lake therefore supporting the use of the entire 450,000 acres in the calculation of HUs or whether only the littoral zone should be used in that calculation.

Two additional topics that the Panel believes need further discussion in the EIS are environmental justice (EJ) and planning for identification and cleanup of hazardous, toxic, and radioactive wastes (HTRW). Appendix C states the project does not adversely affect any minority or low-income population. However, the EJ analysis does not appear to be based on currently accepted methodology for determining if an EJ population is present. The Panel also noted that activities conducted over the past 100 years in this area will likely have resulted in HTRWs being present in at least some of this land. Based on regional limitations on fish consumption, if left in the soil there is a likelihood of these chemicals ending up bioaccumulating in species targeted by recreational fishermen as has been experienced in other local areas including Lake Okeechobee.

Engineering: The hydraulic analysis and modeling done for the preliminary conceptual design of the perimeter and interior dams used the latest science, guidance, and state-of-the-art models. The Panel also noted that the seepage and stability analysis modeling is comprehensive. However, there were several instances where the Panel was concerned that assumptions used in the analysis of alternatives

could be incorrect and potentially will result in an underestimation of costs or an inability to meet the expected benefits.

The Panel is concerned that some of the construction costs are underestimated. For example, based on real world experiences over the past several years, the fuel costs are underestimated. In another instance, bridge construction costs from 10 to 20 years ago have been presented but it is unclear how they have been used or adjusted to reflect current market costs. If not properly escalated, these costs could be a lot lower than incurred.

When reviewing the Regional Simulation Model BASINS (RSMBN) modeling the Panel identified that approximately 58% of the data used were from dry years while the more recent wet conditions represented only 42% of the data. As the period of record is biased towards drier weather conditions, it is possible that large Lake Okeechobee water conveyances to the LOCAR reservoir and releases to the St. Lucie and Caloosahatchee estuaries may have been underestimated and water shortage cutbacks may have been overestimated in the RSMBN modeling of the alternatives.

The Panel also noted that additional analyses of the constructability of the Recommended Plan should be conducted that are focused on the intermediate stages during construction. These intermediate stages often create greater stress conditions than the final design and generate unsafe situations. Therefore, it is important to analyze and address the constructability of the Recommended Plan as presented in the FS.

#### 4.2 Final Panel Comments

This section presents the full text of the Final Panel Comments prepared by the IEPR panel members.

The FS is unclear whether the Recommended Plan is actionable given that the acreage needed for this project is owned by a single corporate landowner that has indicated they are not willing to sell.

#### **Basis for Comment**

The FS and Appendix E Plan Formulation Screening repeatedly state that SFWMD sought willing sellers for the purchase of the required acreage to implement the Recommended Plan. These statements can be found in FS Sections 4.1.2 Acceptability, 4.3.4 Other Social Effects Table 4-26, and Section 7.4 Compliance with Florida Statutes. In Appendix E Section E.4.2.7 Private Property, it states "The presence of privately owned land was not a reservoir siting constraint. However, public scoping response did highlight concerns about private property ownership. The SFWMD identified willing landowners for potential reservoir locations to minimize concerns" (page E-14).

However, Appendix D Real Estate Section D.22 Attitude of Landowners states

As the single landowner of the acreage needed for this project, the corporate owner has indicated that they are not willing to sell this portion of their much larger contiguous land holdings at market value. Therefore, condemnation proceedings will likely be required to acquire the lands.

The statements throughout the FS and Appendix E contradict the statement within Appendix D and raise concerns as to whether the Recommended Plan is actionable as currently proposed.

#### Significance – Medium/High

A single landowner holding all of the acreage required for the project not being willing to sell is a major issue that has a strong probability of influencing the ability to implement the Recommended Plan.

#### **Recommendations for Resolution**

- 1. Please clarify throughout the FS and Appendices whether the Recommended Plan relies solely on property that will not be sold willingly by landowners.
- 2. Initiate legal condemnation proceedings to determine cost and schedule impacts to the project.

The effects of changes to the habitats at the proposed project and alternative sites were not included in calculating the alternative's contribution to the NER plan.

#### **Basis for Comment**

As stated in ER 1105-2-100, the USACE uses NER benefits to compare alternatives and select plans for ecosystem restoration projects. Using HUs to demonstrate the benefits of taking no action and the three alternatives, the FS provides a detailed description and justification for selecting the NER Plan. However, the effect of converting uplands to an aquatic environment at the sites of the proposed reservoir described in the alternatives should be a factor in selecting the NER Plan.

The conversion of 13,000 acres (Alternative 1), 20,500 acres of land (Alternative 2), or 14,900 acres (Alternative 3) from uplands to an aquatic environment represents a significant land use change. The importance of this change is due, in part, to the loss of habitat for federal- and state-listed species that will result from implementing any of the LOCAR alternatives. Neither the FS nor Appendix G addressed the effect of converting such a large area of uplands to an aquatic environment when selecting a NER Plan.

The impacts on the habitats at the proposed reservoir sites can be expressed in terms of HUs. The HUs lost or gained can be added to the values in the FS to provide a more complete picture of the net HUs created from each alternative.

#### Significance - Medium

The results of including the HUs gained/lost from constructing the reservoir could result in a different alternative being selected and/or determining that additional alternatives should be considered.

#### **Recommendations for Resolution**

- 1. Calculate the HUs lost/gained at the proposed project site for each alternative and update the FS, Annexes, and Appendices.
- 2. Reevaluate the alternatives to determine if Alternative 1 should remain the NER Plan.

#### **Literature Cited**

USACE (2000). Planning – Planning Guidance Notebook. Engineer Regulation (ER) 1105-2-100. Department of the Army, U.S. Army Corps of Engineers, Washington, D.C. April 22.

Construction associated costs related to sheetpile dewatering and bridge construction are underestimated.

#### **Basis for Comment**

Appendix B presents the cost estimates for the Recommended Plan. As stated in Section B.1, the primary goal is to present a total project cost (i.e., construction and non-construction cost) for the Recommended Plan, in today's dollars, for project justification/authorization. Additionally, the total project cost summary sheet calculates a fully funded estimate (escalated for inflation through project completion) for budgeting purposes. The intent of these costing efforts is to produce a final product (i.e., cost estimate) that is reliable and accurate and that supports the definition of the government's and the non-federal sponsor's obligations based on the current design plan.

Appendix B.2.4 presents the contracting plan which breaks down the project into 8 separate construction contracts (Contract 1 through 8). Appendix B Attachment 1 – Quantity Take-offs includes quantity calculations currently developed for use in the estimate for all the contracts, sorted by proposed feature. These quantities include assumptions and sources of data used for the cost development (MCACES Summary Printout in Attachment 3 which includes all the unit costs). Under Structure PS-1: 1,500 CFS Diesel Electric Pump Station, the sheetpile dewatering assumes 20 ft deep for dewatering and 40 ft deep for the sheetpile. The number of dewatering pumps for the sheetpile dewatering is stated as TBD (interpreted as "to be determined"). The fuel unit cost used for off-road supply is \$3.89/gal. Based on our recent experience with Orlando International Airport and Brightline Highspeed Rail construction projects in 2019-2020 and Patrick Space Force Base in 2023, the above cited fuel unit cost is underestimated. Item 01 09 01 01 01 on Page 3 of Attachment 3 indicates a dewatering duration of 500 days, which translates into using 4-6" pumps for dewatering pumping and a fuel burn rate of approximately 0.5 gal/hr/pump, which is an underestimation of fuel consumption and thus the estimated fuel cost. The pump and hose rental cost of \$660/day may be fair but the estimate does not include any installation cost which is likely to be a significant factor. The above dewatering cost estimate is repeated for all other applicable Contracts. Therefore, the dewatering cost for the Recommended Plan is underestimated. This may be compounded with the long duration of the tentative project schedule spanning over 7 years (2024 to 2031).

In Appendix B Attachment 1 – Quantity Take-offs under Feature of Work: Bridges SFWMD has included what appears to be pages from a document titled Structures Design Guidelines Topic No. 625-020-018, Chapter 9 – BDR Cost Estimating from January 2023. This appears to be a Florida Department of Transportation document. Sections 9.3.1 through 9.3.5 within these pages present the unit cost for various types of bridges and slabs based on historical projects in the general geographical area. As listed in the tables in these sections, the letting dates of these projects vary from 1997 to 2012 with at least half of the projects' letting dates being more than 20 years old (1997 to 2002) and the other half having letting dates more than 10 years old (2007 to 2012). Even the cast-in-place flat slab projects in Section 9.3.5 had letting dates more than 10 years old. Currently, there is no explanation as to how this information was used or whether any sort of escalation due to inflation, etc. has been applied. Considering the age of these projects, the prepared estimated cost may be underestimated.

#### Significance - Medium

Some of the assumptions in planning level cost estimates for the construction phase are based on old data and likely underestimate the actual needs of the project during construction.

#### **Recommendation for Resolution**

- Adjust the fuel and operation cost upwards considering the extraneous conditions
  experienced in the recent past. Revisit the quantity takeoff for dewatering and quantify (to the
  best possible) more realistic dewatering cost.
- 2. Consider using unit costs from more recent projects and adjust for the extraneous conditions that were experienced in the recent past.

Evidence that supports multiplying the PM score by the acreage of the entire lake was not provided.

#### **Basis for Comment**

Appendix G Benefit Model, Section G.3.2 describes the Lake Okeechobee HU calculation stating "3) Calculate HUs—multiply the combined PM score by 450,000 acres, as lake stage conditions are considered to impact the entire lake" (page G-9).

When discussing the benefits of LOCAR to Lake Okeechobee, the discussion focuses on lake stages and how that impacts the vegetation in the lake's littoral zone and the wildlife that use this area. Other CERP projects that impact the lake also focus on changes in vegetation along the shoreline and how this affects wildlife. It is the lake's stage that is the primary factor related to the ecological functioning of the lake.

Calculating the PM score is based on lake stage, and lake stage is of most concern in the littoral zone. This is the habitat that matters when calculating HUs for the lake. To understand if changes to lake level in the open water portion have an impact on the species found in this area, some data and analysis of the data are needed. Appendix G does not provide evidence to support how lake stages are considered to impact the entire lake when calculating HUs.

#### Significance - Medium

If justification for using the entire lake area when calculating HUs is not provided, the HUs generated for the alternatives will need to be revised and potentially would result in significantly different outcomes.

#### **Recommendations for Resolution**

1. Provide evidence that lake stage conditions are considered to impact the entire lake, thus supporting using the lake's entire acreage when calculating HUs.

OR

2. Recalculate HUs for the lake based on using the acreage in the littoral zone.

The FS, Annexes, and Appendices do not identify if there are any minority or low-income populations present in the study area.

#### **Basis for Comment**

By not defining if there are recognized minority or low-income populations, the EJ analysis is incomplete. The FS states, "As displayed in Figure 4-3 and listed in Table 4-20 through Table 4-24, communities with people of color and low-income populations are in the Study Area." These tables provide information on the percentage of minority and low-income populations but never state if any Block Groups or Highlands County have minority or low-income populations based on the accepted definition of a minority or low-income population for an EJ analysis.

Two reports provide the best guidance on defining a minority and low-income population for an EJ analysis and how to determine if a minority or low-income population is present in a designated area. The 1997 Environmental Justice Guidance Under the National Environmental Policy Act (EJ Guidance, CEQ, 1997) report from the CEQ describes procedures for assessing if a minority or low-income population is present.

Guidance in the 1997 EJ report specifies that low-income populations are to be identified using the annual statistical poverty threshold from USCB Current Population Reports Series P-60 on Income and Poverty. Many agencies define a low-income population as twice the poverty rate using the poverty threshold. The FS does not articulate the difference between a low-income population and those living in poverty.

The 2016 report, Promising Practices for EJ Methodologies in NEPA Reviews (Promising Practices), prepared by the Federal Interagency Working Group on Environmental Justice & NEPA Committee (Working Group), recommends using multiple methods to determine if minority or low-income populations are present in the area being studied (Working Group, 2016). The report also provides specific guidance on how to conduct the analyses. Numerous federal agencies support using these reports when determining if minority or low-income populations are present in a project area.

Last, the text in Appendix C suggests that EPA's tool, EJScreen, was used in the EJ analysis. However, no explanation or details are provided in the text that explains the EJScreen or how it was used to identify minority or low-income populations. The only mention of EJScreen is as a reference in Appendix C.

#### Significance - Medium

Analysis of EJ issues is a requirement of NEPA that must be met for every project. A lack of an EJ assessment can result in an incomplete report determination.

#### **Recommendations for Resolution**

1. Implement the analyses described in the Promising Practices report to identify if there are any minority or low-income populations present that would require an EJ analysis.

2. To demonstrate that the proper methods were used to identify minority and low-income populations, include a discussion of EJScreen, how it was used in the EJ analysis, and the results of the EJScreen report.

#### **Literature Cited**

Council on Environmental Quality (CEQ). (1997). Environmental Justice. Guidance Under the National Environmental Policy Act. <a href="https://www.epa.gov/sites/default/files/2015-02/documents/ej\_guidance\_nepa\_ceq1297.pdf">https://www.epa.gov/sites/default/files/2015-02/documents/ej\_guidance\_nepa\_ceq1297.pdf</a>

Federal Interagency Working Group on Environmental Justice & NEPA Committee. (Working Group). (2016). Promising Practices for EJ Methodologies in NEPA reviews. <a href="https://www.epa.gov/sites/default/files/2016-08/documents/nepa">https://www.epa.gov/sites/default/files/2016-08/documents/nepa</a> promising practices document 2016.pdf

The FS, Annexes, and Appendices do not provide a plan for remediating the LOCAR Feature (reservoir) soils to reduce HTRW from entering the water column once the reservoir is constructed.

#### **Basis for Comment**

Table 2-7 of the FS recognizes that "Lands potentially used for this Project are likely to have a past or present agricultural land use. Activities conducted over the past 100 years will likely have resulted in HTRWs being present on some of this land. State and federal databases include information on known HTRW contamination sites." The FS project team confirmed that a Phase I Environmental Site Assessment has not been completed on any portion of the project site since 1999. The FS notes, "Phase I and II environmental site assessments will be used to identify unknown HTRW sites and test cultivated areas for the presence of residual agricultural chemicals." While this is the appropriate step before the LOCAR Feature is constructed, the FS and related documents do not describe how the project site will be remediated or what alternative plans may exist if the preferred site is too contaminated to use.

If the LOCAR feature is constructed and the contaminants in the soil are not removed before construction, these chemicals could become suspended in the water, where they could become available for organisms in the reservoir and possibly accumulate in species occupying higher trophic levels of the food web.

#### Significance - Medium

High levels of HTRWs could accumulate in species targeted by recreational fishermen and women, resulting in adverse health issues for some people and causing the issuance of "do not consume" warnings. Also, some federally listed species could accumulate elevated levels of HTRWs from feeding on species living in the reservoir.

#### **Recommendations for Resolution**

- 1. Conduct studies to identify the levels of HTRWs in the soil at the proposed project site and their potential to become suspended in the reservoir's water.
- 2. Determine the effort needed to remediate the soils to reduce HTRWs to a level that will not create potential health hazards for people or species.
- 3. Develop an alternative to the project site if it is unusable due to excessively high levels of HTRWs.

Use of the 1965 to 2016 period of record in the RSMBN modeling potentially biased the results towards drier weather conditions than what is likely to occur in the LOCAR project life.

#### Basis for Comment

The SFWMD RSMBN used a 52-year period (1965 to 2016) of climatological inputs (rainfall and evapotranspiration) to simulate in a regional setting the inflows to, outflows from, and operations of the LOCAR reservoir. The FS states "the period of simulation (i.e., 1965 to 2016) used for the LOCAR hydrologic modeling encompasses a wide range of historical climatologic and meteorologic conditions that are representative of central and south Florida hydrology" (FS, Page 5-19). However, the period of record from 1965 to 2016 contains a hydrologically much drier first 30 years from 1965 to 1994, than the next 22 years from 1995 to 2016. This later period had more precipitation, more tropical storms, and many more high-runoff years into Lake Okeechobee. In addition, FS Appendix H Annex H states that Florida experienced generally wetter normal conditions since the early 1990s (page H-26).

As the period of record is biased towards drier weather conditions, it is possible that large Lake Okeechobee water conveyances to the LOCAR reservoir and releases to the St. Lucie and Caloosahatchee estuaries may have been underestimated and water shortage cutbacks may have been overestimated in the RSMBN modeling of the alternatives. The FS does not provide how the 58% dry and 42% wet characteristics of the period of record affected benefits and cost estimates for the Recommended Plan. Also, the FS does not provide how a more evenly distributed period of record between dry and wet years would have affected flood control and water supply benefits for the alternatives. It might be possible that a RSMBN modeling using a period of record that evenly has dry and wet years will provide larger flood control and water supply benefits than the period 1965 to 2016.

The modeled period of record likely does not represent the future and long-term dry and wet year conditions during the life of the LOCAR reservoir project.

#### Significance - Medium

Using a model biased towards drier years than have been experienced in the last 25 years or more is a potential risk of the Recommended Plan not meeting the stated benefits.

#### **Recommendations for Resolution**

- 1. Document in the FS the potential effects of wetter years than modeled using the period of record (1965 to 2016) on:
  - a) Lake Okeechobee water conveyances to the LOCAR reservoir
  - b) releases to the St. Lucie and Caloosahatchee estuaries
  - c) water shortage cutbacks
  - d) flood control.

2. State in the FS how benefits for the Recommended Plan would change if a more evenly distributed period of record between dry and wet years was used instead of the period 1965 to 2016.

The constructability of the Recommended Plan needs to be analyzed and addressed.

#### **Basis for Comment**

Appendices A.7 through A.9 present the geotechnical considerations for construction including preliminary design parameters for LOCAR construction and seepage and stability analyses of the Recommended Plan. Sections A.8.3.2, A.8.4.2, A.8.4.3, and A.9 appropriately use the final design conditions which are essential to the analysis. However, an analysis of the intermediate conditions reaching the construction of the final design is missing.

In other words, constructability or practicality of constructing the design structures for the project is not presented. The constructability of the Recommended Plan needs to be analyzed and addressed for each of the eight contracts documented in the LOCAR FS. It needs a detailed discussion on the safety factors during the intermediate stages of the construction phase for each contract. This will provide not only credibility of the project design but also critical information to the potential contractors to better control the construction cost and implementation strategy.

It is important to note that intermediate stages during construction often create greater stress conditions and generate unsafe situations than the final design. It is therefore important to analyze and address the constructability of the Recommended Plan as presented in the FS.

#### Significance - Medium

Understanding the stress conditions and unsafe situations that may occur during the intermediate stages of construction will determine if there are any unexpected risks to final project completion.

#### **Recommendation for Resolution**

- 1. List the critical stages of the construction phase for each contract (sub-project) and perform engineering analyses of each stage of each contract.
- 2. Document the analyses and associated results demonstrating the constructability of the project.
- 3. Provide the constructability analyses results to each potential contractor during the construction bid process.

The cumulative effects analysis for listed species impacted by the construction of the reservoir, as described in Annex A, is not sufficiently developed.

#### **Basis for Comment**

Annex A describes the "Harm Resulting from Habitat Loss" for each listed species that is or may be found within the area for the proposed reservoir. This section of the Annex lists large tracts of habitat loss for several species (e.g., 7,567 acres for the caracara, 7,534 acres for the Florida grasshopper sparrow, and 9,502 acres for the Eastern indigo snake).

The cumulative effects analysis concludes that the cumulative effects will result in populations of listed species being maintained in the future and, for some species, increasing their habitat. While this may be correct, the cumulative effects analysis does not provide sufficient quantitative details to support the conclusions. Details of the acres of habitat lost/gained for listed species from past and present projects and predictions of habitat gained/lost for future projects listed in Annex A should be available.

Summarizing these acreages in a table would provide a realistic estimate of the cumulative habitat changes for listed species that the proposed action and past, present, and future projects will impact. This additional analysis could reveal currently unknown impacts (positive and negative) on the acres of habitat for the listed species.

#### Significance - Medium/Low

Additional details are needed to increase confidence about the conclusion of the cumulative effects analysis.

#### **Recommendations for Resolution**

- 1. Collect, analyze, and summarize quantitative data about the habitat lost/gained from the past, present, and known future projects.
- 2. Add additional discussion describing the net result of the past, present, and known future projects on the long-term impact on the listed species and, if necessary, revise the conclusions.

It is unclear whether the Recommended Plan meets the project objective of "increasing the availability of the water supply to existing legal water users of Lake Okeechobee commensurate with improving Lake Okeechobee ecology."

#### **Basis for Comment**

The FS states one of the objectives of the LOCAR is to "increase the availability of the water supply to existing legal water users of Lake Okeechobee commensurate with improving Lake Okeechobee ecology" (FS, page 1-9). The FS Abstract states "The Recommended Plan creates additional water storage north of Lake Okeechobee to facilitate improved flexibility in the timing and distribution of water. Water can be drawn from Lake Okeechobee and stored during wet times to reduce damaging high lake stages and later be released back to the lake to reduce the impacts of low stages during dry times."

The water supply benefits come from LOCAR's contribution in keeping the Lake Okeechobee water levels within the ecologically preferred band. Thus, LOCAR provides the extra volume to store water when lake levels rise above water levels desirable for lake ecology. This stored water can be used for water supply, if needed.

However, throughout the FS, there are statements of Alternative 1 having negligible effects on water supply indicating that it only "maintains pre-Project levels of service" (FS Section 5.13.1, 5-19 and 5-20). This FS section also states "the effects from both increased volumes of water available and water shortages are influenced by the timing and routing of other projects. Therefore, the effects to water supply from Alternative 1 would be negligible."

The Recommended Plan is basically Alternative 1 with refinements for a reduced footprint to avoid environmentally sensitive uplands. However, based on the statement in Section 5.13.1, it appears that the Recommended Plan does not meet the objective of increasing the availability of the water supply to existing legal water users. The FS should be clarified as to whether the Recommended Plan meets the objective noted above or not.

#### Significance - Medium/Low

Whether the Recommended Plan meets all of the project objectives needs to be clear throughout the FS.

#### **Recommendation for Resolution**

- 1. Clarify in the FS if the Recommended Plan meets or does not meet the objective of increasing the availability of the water supply to existing legal water users.
- 2. If the Recommended Plan does not meet the objective of increasing the availability of the water supply to existing legal water users, please explain how the application of the period of record that is biased towards drier weather conditions contributed to the Recommended Plan not meeting its objective related to water supply.

An evaluation of the performance of reservoir geometry, dam geometry, and reservoir water levels against risk and uncertainty from seiche has not been assessed.

#### **Basis for Comment**

Seiche—a standing wave or oscillating water level in an enclosed or partially enclosed water body—can occur at the LOCAR during changes in atmospheric pressures, wind setup, or earthquakes. The Panel notes that seiche from changes in atmospheric pressure is unlikely to occur because the LOCAR is not large enough to experience substantial changes in atmospheric pressure. Appendix H Annex A-1 presents extensive evaluation of wind setup and the dam design already accounts for wind-induced water overtopping. Seiche from wind setup will likely not oscillate higher than the highwater elevation estimated for wind setup. Thus, wind-induced seiche will likely not cause overtopping of the dam. However, a seiche can occur in the reservoir compartments during earthquakes if the earthquake frequency is near the natural frequency of the reservoir compartment.

The FS Appendix A (Engineering Appendix) Section A.7.5 (Seismicity) states that although southern Florida is a low seismicity region, the possibility exists for earthquake imposed seismic loads on Project structures. Section A.8.4.4 states that pseudo-static analyses that simulate earthquake activity will be performed in the future pre-construction engineering and design (PED) phase of the Project. Thus, although very rare, earthquakes can occur in the LOCAR project area and the PED acknowledges the possibility of earthquake occurrence. An earthquake with a frequency near the natural frequency of any of the two LOCAR compartments when LOCAR is at its Normal Full Storage Level (i.e., at a time when the freeboard before dam overtopping occurs is smallest) can cause seiche-induced oscillations of the LOCAR water surface.

#### Significance – Medium/Low

If seiche occurs when the LOCAR is at its Normal Full Storage Level, the water oscillations from a seiche can increase such that it can overtop the perimeter and/or internal dams. The dam overtopping can cause erosion and damage to the dam structure.

#### Recommendations for Resolution

- 1. Estimate the highwater in each LOCAR compartment due to seiche-induced water surface oscillations during an earthquake.
- 2. Evaluate if dam overtopping can occur from water surface oscillations from seiche. If so, evaluate if there is a need to design the perimeter and internal dams to protect these from possible erosion/damage from seiche-induced water overtopping.

#### **Final Panel Comment 12**

Documentation that the proposed 12-inch thick soil cement layer on the water side and crest of the dam embankment will withstand 10-foot wave heights was not provided.

# **Basis for Comment**

In Appendix A of the FS, Section A.8.10.2 describes a 12-inch thick soil cement layer as an appropriate erosion protection for the embankments. The proposed option includes shrinkage and crack control mechanisms along with a drainage layer beneath the soil cement to remove water from behind the system.

The 12-inch thick soil cement may provide adequate protection against wave erosion on the water side and crest of the dam embankment. However, the Panel did not see an investigation of the wave erosion and erosion protection design in the FS or the associated appendices. The proposed design may be conceptually sound but needs supporting analyses for design verification and acceptability.

# Significance - Medium/Low

Providing the details of the soil cement design allows understanding and confirmation of the adequacy of the design of the 12-inch thick soil cement against wave-induced erosion.

#### **Recommendations for Resolution**

- 1. Include the details of the soil cement design analyses to improve confidence in the conceptual design of the dam erosion protection.
- 2. Describe in the FS the maintenance of the soil cement to minimize cracking over time.

#### **Final Panel Comment 13**

No explanation of the application of IWR Planning Suite CE/ICA is provided in the study documents.

#### **Basis for Comment**

The Panel is not able to assess the adequacy and acceptability of the study analyses used to identify Best Buy alternatives or select the Recommended Plan. Appendix G LOCAR Benefit Model, Section G.3.3 Lake Okeechobee Alternative Performance, page G-16 states: "The AAHUs for Lake Okeechobee will be combined with the Northern Estuaries HUs for the storage cost effectiveness and incremental cost analysis (CE/ICA). The CE/ICA is evaluated in Section G.5.4." There is no Section G.5.4.

Section G.5 Summary of Alternative Performance, page G-28 presents Table G-13. Total Storage HUs for Each Storage Alternative and Table G-14. Cost-effectiveness and Incremental Cost Analysis Inputs along with Figure G-17. Annual average habitat units and Figure G-18. Annual average habitat units but no explanation of what they mean or how they are used to select the Recommended Plan is provided.

# Significance - Medium/Low

This missing or incomplete technical information affects the understanding and completeness of the study documents, and there is uncertainty whether the missing information will affect the Recommended Plan.

# **Recommendation for Resolution**

1. Include a narrative description of the CE/ICA analysis in Appendix G with references to support interpretation of the model output and selection of the Recommended Plan.

#### **Final Panel Comment 14**

It is unclear why the sensitivity analysis of a previous version of the Recommended Plan is being used to evaluate the effects of changing pool elevation and the top of embankment elevation rather than the current version.

# **Basis for Comment**

Appendix A Section A.8.9 presents a sensitivity analysis for various scenarios of the design alternative but does not present a sensitivity analysis of the proposed Recommended Plan. The section states "A sensitivity analysis was performed on a previous version of the analyses to evaluate the effects of changing pool elevation and the top of embankment elevation" (Appendix A, page A.8-12).

Without information on how the previous version differs from the proposed version, it is not possible to determine if the sensitivity analysis that was conducted accurately represents the effects of changing pool elevations and top of embankment elevations for the proposed Recommended Plan. Information on how the previous version differs from the current version should be included along with an explanation of why the PDT believes the sensitivity analysis accurately represents the proposed version of the Recommended Plan.

# Significance - Low

Clarifying the differences between the previous version and the proposed version of the Recommended Plan and documenting why the reported version accurately represents the current version allows for a complete understanding of why the previous version analysis was used.

# Recommendation for Resolution

1. Provide a detailed discussion clarifying the difference between the two versions of the Recommended Plan (previous and current) and any explanations as to why the previous version accurately represents the current version.

#### 5. REFERENCES

Council on Environmental Quality (CEQ). (1997). Environmental Justice. Guidance Under the National Environmental Policy Act. <a href="https://www.epa.gov/sites/default/files/2015-02/documents/ej\_guidance\_nepa\_ceq1297.pdf">https://www.epa.gov/sites/default/files/2015-02/documents/ej\_guidance\_nepa\_ceq1297.pdf</a>

Federal Interagency Working Group on Environmental Justice & NEPA Committee. (Working Group). (2016). Promising Practices for EJ Methodologies in NEPA reviews. <a href="https://www.epa.gov/sites/default/files/2016-08/documents/nepa">https://www.epa.gov/sites/default/files/2016-08/documents/nepa</a> promising practices document 2016.pdf

OMB (2004). Final Information Quality Bulletin for Peer Review. Executive Office of the President, Office of Management and Budget, Washington, D.C. Memorandum M-05-03. December 16.

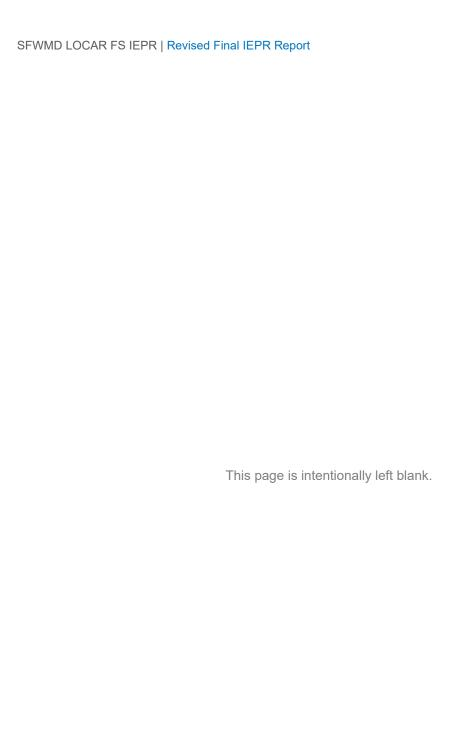
The National Academies (2003). Policy on Committee Composition and Balance and Conflicts of Interest for Committees Used in the Development of Reports. The National Academies (National Academy of Science, National Academy of Engineering, Institute of Medicine, National Research Council). May 12.

USACE (2000). Planning – Planning Guidance Notebook. Engineer Regulation (ER) 1105-2-100. Department of the Army, U.S. Army Corps of Engineers, Washington, D.C. April 22.

USACE (2021). Water Resources Policies and Authorities: Civil Works Review Policy. Engineer Regulation (ER) 1165-2-217. Department of the Army, U.S. Army Corps of Engineers, Washington, D.C. May 1.

# **APPENDIX A**

IEPR Process for the SFWMD LOCAR FS Project



# A.1 Planning and Conduct of the Independent External Peer Review (IEPR)

Table A-1 presents the major milestones and deliverables of the Independent External Peer Review (IEPR) of the North of Lake Okeechobee Storage Reservoir Section 203 Study Lake Okeechobee Component A Reservoir Feasibility Study (hereinafter: SFWMD LOCAR FS IEPR). Due dates for milestones and deliverables are based on the award/effective dates listed in Table A-1 and A-2. The review documents for the initial review were provided by South Florida Water Management District (SFWMD) on August 18 and 21, 2023. The review documents for the supplemental review were provided by SFWMD on December 11, 13, and 19, 2023. Battelle submitted a revised final report to SFWMD on January 10, 2024. At that time all activities for this IEPR were completed. The Final Project File submitted to SFWMD on September 27, 2023, containing the Final Panel Comments and their final disposition, remains an accurate representation of the final deliverable on this IEPR.

Table A-1. Major Milestones and Deliverables of the original SFWMD LOCAR FS IEPR

Task	Milestones and Deliverables	Completion Date
	Award/Effective Date	6/14/2023
	Review documents available	8/21/2023
1	Battelle submits draft Work Plan <sup>a</sup>	6/22/2023
	SFWMD provides comments on draft Work Plan	6/23/2023
	Battelle submits final Work Plan <sup>a</sup>	7/6/2023
	Battelle requests input from SFWMD on the conflict of interest (COI) questionnaire	6/19/2023
	SFWMD provides comments on COI questionnaire	6/19/2023
2	Battelle submits list of selected panel members <sup>a</sup>	6/28/2023
	SFWMD confirms the panel members have no COI	6/29/2023
	Battelle completes subcontracts for panel members	7/17/2023
	Battelle convenes kick-off meeting with SFWMD	6/20/2023
	Battelle sends review documents to panel members	8/21/2023
3	Battelle convenes kick-off meeting with panel members	8/17/2023
	Battelle convenes kick-off meeting with SFWMD and panel members	8/18/2023
	Battelle convenes mid-review teleconference for panel members to ask clarifying questions of SFWMD	8/28/2023
	Panel members complete their review of the documents	8/30/2023
	Battelle provides talking points to panel members for Panel Review Teleconference	8/31/2023
4	Battelle convenes Panel Review Teleconference	8/31/2023
	Battelle provides Final Panel Comment templates and instructions to panel members	8/31/2023
	Panel members provide draft Final Panel Comments to Battelle	9/5/2023

Table A-1. Major Milestones and Deliverables of the initial SFWMD LOCAR FS IEPR (continued)

Task	Milestones and Deliverables	Completion Date
4	Battelle provides feedback to panel members on draft Final Panel Comments; panel members revise Final Panel Comments	9/06/2023 - 9/07/2023
	Panel finalizes Final Panel Comments	9/8/2023
	Battelle provides Final IEPR Report to panel members for review	9/8/2023
5	Panel members provide comments on Final IEPR Report	9/12/2023
	Battelle submits Final IEPR Report to SFWMD <sup>a</sup>	9/13/2023
	Battelle provides Final Panel Comment response template to SFWMD	9/13/2023
	Battelle convenes teleconference with SFWMD to review Comment Response process	9/14/2023
	Battelle convenes teleconference with Panel to review Comment Response process	9/14/2023
	SFWMD provides draft PDT Evaluator Responses to Battelle	9/20/2023
	Battelle provides draft Evaluator Responses to panel members	9/20/2023
	Panel members provide draft BackCheck Responses to Battelle	9/21/2023
6	Battelle convenes teleconference with panel members to discuss draft BackCheck Responses	9/22/2023
	Battelle convenes Comment Response Teleconference with panel members and SFWMD	9/25/2023
	SFWMD provides final Evaluator Responses	9/26/2023
	Battelle provides final Evaluator Responses to panel members	9/26/2023
	Panel members provide final BackCheck Responses to Battelle	9/27/2023
	Battelle compiles the panel members' final BackCheck Responses	9/27/2023
	Battelle submits final PDF project file to SFWMD <sup>a</sup>	9/27/2023
	Contract End/Delivery Date	12/29/2023

<sup>&</sup>lt;sup>a</sup> Deliverable.

Table A-1. Major Milestones and Deliverables of the supplemental SFWMD LOCAR FS IEPR

Task	Milestones and Deliverables	Completion Date
	Award/Effective Date	12/5/2023
1	Review documents available	12/11/2023 12/13/2023 12/19/2023
2	Battelle completes subcontracts for panel members	12/11/2023
3	Battelle sends review documents to panel members	12/11/2023 12/13/2023 12/19/2023
	Battelle convenes kick-off meeting with SFWMD and panel members	12/11/2023

Table A-1. Major Milestones and Deliverables of the supplemental SFWMD LOCAR FS IEPR (continued)

Task	Milestones and Deliverables	Completion Date
	Panel members complete their review of the documents	1/8/2024
	Panel members provide draft Final Panel Comments to Battelle	1/8/2024
4	Battelle provides feedback to panel members on draft Final Panel Comments; panel members revise Final Panel Comments	1/9/2024 - 1/10/2024
	Panel finalizes Final Panel Comments	1/11/2024
	Battelle provides Final IEPR Report to panel members for review	1/15/2024
5	Panel members provide comments on Final IEPR Report	1/16/2024
	Battelle submits revised Final IEPR Report to SFWMD <sup>a</sup>	1/10/2024
	Contract End/Delivery Date	3/31/2024

<sup>&</sup>lt;sup>a</sup> Deliverable.

At the beginning of the Period of Performance for the SFWMD LOCAR FS IEPR, Battelle held a kick-off meeting with SFWMD to review the preliminary/suggested schedule, discuss the IEPR process, and address any questions regarding the scope (e.g., terminology to use etc.). Any revisions to the schedule were submitted as part of the final Work Plan. The final charge consisted of 12 charge questions provided by SFWMD, and two overview questions added by Battelle (all questions were included in the draft and final Work Plans), and general guidance for the Panel on the conduct of the peer review (provided in Appendix C of this final report).

Prior to beginning their review and after their subcontracts were finalized, all the members of the Panel attended a kick-off meeting via teleconference planned and facilitated by Battelle in order to review the IEPR process, the schedule, communication procedures, and other pertinent information for the Panel. Battelle planned and facilitated a second kick-off meeting via teleconference during which SFWMD presented project details to the Panel. Before the meetings, the IEPR Panel received an electronic version of the final charge, as well as the review documents and reference/supplemental materials listed in Table A-2.

Table A-2. Documents Reviewed and Provided as Reference/Supplemental Information for the original IEPR

Review Documents	No. of Review Pages
Preliminary Draft EIS Lake Okeechobee Storage Reservoir Section 203 Study	210
Draft Lake Okeechobee Storage Reservoir Section 203 Feasibility Study and Report	212
Appendix A: Engineering Appendix	202
Appendix A Annex A-1 Hydraulic Design	291
Appendix B: Cost Engineering and Risk Analysis	320
Appendix C: Environmental & Cultural Resources	251

Table A-2. Documents Reviewed and Provided as Reference/Supplemental Information for the original IEPR (continued)

Review Documents	No. of Review Pages
Appendix C Annex A: FWCA & ESA Compliance	123
Appendix C Annex B – Part 1: Analyses Required by WRDA	28
Appendix C Annex B – Part 2: State Compliance Report	74
Appendix C Annex C: Draft Project Operations Manual	28
Appendix C Annex D: Adaptive Management and Monitoring Plans	65
Appendix C Annex E: RECOVER Review	3
Appendix C Annex F: Invasive and Nuisance Species Management Plan	36
Appendix C Annex G: Hazardous, Toxic, and Radioactive Waste	169
Appendix C Annex H: Climate Change Assessment	64
Appendix C Annex I: PLSM Alternatives	9
Appendix D: Real Estate	14
Appendix E: Plan Formulation	52
Appendix F: Recreation	17
Appendix G: Benefit Model	70
2023_SFWMD Section 203 Study Prime Farmland Form AD-1006	6
Total # of pages to be reviewed	2244

In addition to the materials provided in Table A-2, the panel members were provided the following USACE guidance documents.

- Civil Works Review Policy (ER 1165-2-217, May 1, 2021)
- Office of Management and Budget's Final Information Quality Bulletin for Peer Review (December 16, 2004)
- Foundations of SMART Planning
- Feasibility Study Milestones (PB 2018-01, September 30, 2018 and PB 2018-01(S), June 20, 2019)
- SMART Planning Overview
- Planning Modernization Fact Sheet
- USACE Climate Change Adaptation Plan (2015)
- Procedures to Evaluate SLR Change Impacts Responses Adaptation (ETL 1100-2-1 June 30, 2014)
- Incorporating SLR Change in CW Programs (ER 1100-2-8162 December 31, 2013).

Throughout the review, the Panel developed 11 questions for SFWMD. These were provided to SFWMD by Battelle through email. SFWMD was able to provide responses to all of the questions prior to the end of the review.

In addition, throughout the review period, SFWMD provided documents at the request of panel members. These documents were provided to Battelle and then sent to the Panel as additional information only and were not part of the official review. A list of these additional documents requested by the Panel is provided below.

- 00 Appendix A Annex LOCAR MDR 20230725.pdf
- 20230811 LOCAR Alt1 PMF HECRASmodelfiles.zip
- 20230811\_LOCAR\_PMP\_HECMetVue\_modelfiles.zip
- LOCAR-Typical\_Cross\_Sections\_Alt-1\_Aug\_updt\_modtoe.gsz
- 20230814 LOCAR 3D Seepage Model Files.zip.

# A.2 Review of Individual Comments

The Panel was instructed to address the charge questions/discussion points within a charge question response form provided by Battelle. At the end of the review period, the Panel produced individual comments in response to the charge questions/discussion points. Battelle reviewed the comments to identify overall recurring themes, areas of potential conflict, and other overall impressions. At the end of the review, Battelle summarized the individual comments into a preliminary list of overall comments and discussion points. Each panel member's individual comments were shared with the full Panel.

### A.3 IEPR Panel Teleconference

Battelle facilitated a teleconference with the Panel so that the panel members could exchange technical information. The main goal of the teleconference was to identify which issues should be carried forward as Final Panel Comments in the Final IEPR Report and decide which panel member should serve as the lead author for the development of each Final Panel Comment. This information exchange ensured that the Final IEPR Report would accurately represent the Panel's assessment of the project, including any conflicting opinions. The Panel engaged in a thorough discussion of the overall positive and negative comments, added any missing issues of significant importance to the findings, and merged any related individual comments. At the conclusion of the teleconference, Battelle reviewed each Final Panel Comment with the Panel, including the associated level of significance, and confirmed the lead author for each comment.

# A.4 Preparation of Final Panel Comments

Following the teleconference, Battelle distributed a summary memorandum for the Panel documenting each Final Panel Comment (organized by level of significance). The memorandum provided the following detailed guidance on the approach and format to be used to develop the Final Panel Comments for the SFWMD LOCAR FS IEPR:

- Lead Responsibility: For each Final Panel Comment, one panel member was identified as the
  lead author responsible for coordinating the development of the Final Panel Comment and
  submitting it to Battelle. Battelle modified lead assignments at the direction of the Panel. To assist
  each lead in the development of the Final Panel Comments, Battelle distributed a summary email
  detailing each draft final comment statement, an example Final Panel Comment following the
  four-part structure described below, and templates for the preparation of each Final Panel
  Comment.
- Directive to the Lead: Each lead was encouraged to communicate directly with the other panel
  members as needed and to contribute to a particular Final Panel Comment. If a significant
  comment was identified that was not covered by one of the original Final Panel Comments, the
  appropriate lead was instructed to draft a new Final Panel Comment.
- Format for Final Panel Comments: Each Final Panel Comment was presented as part of a fourpart structure:
  - 1. Comment Statement (succinct summary statement of concern)
  - 2. Basis for Comment (details regarding the concern)
  - 3. Significance (high, medium/high, medium, medium/low, and low; see description below)
  - 4. Recommendation(s) for Resolution (see description below).
- Criteria for Significance: The following were used as criteria for assigning a significance level to each Final Panel Comment:
  - High: There is a fundamental issue within study documents or data that will influence the technical or scientific basis for selection of, justification of, or ability to implement the recommended plan.
  - 2. Medium/High: There is a fundamental issue within study documents or data that has a strong probability of influencing the technical or scientific basis for selection of, justification of, or ability to implement the recommended plan.
  - 3. Medium: There is a fundamental issue within study documents or data that has a low probability of influencing the technical or scientific basis for selection of, justification of, or ability to implement the recommended plan.
  - 4. Medium/Low: There is missing, incomplete, or inconsistent technical or scientific information that affects the clarity, understanding, or completeness of the study documents, and there is uncertainty whether the missing information will affect the selection of, justification of, or ability to implement the recommended plan.
  - 5. Low: There is a minor technical or scientific discrepancy or inconsistency that affects the clarity, understanding, or completeness of the study documents but does not influence the selection of, justification of, or ability to implement the recommended plan.
- Guidelines for Developing Recommendations: The recommendation section was to include specific actions that USACE should consider to resolve the Final Panel Comment (e.g.,

suggestions on how and where to incorporate data into the analysis, how and where to address insufficiencies, areas where additional documentation is needed).

Battelle reviewed and edited the Final Panel Comments for clarity, consistency with the comment statement, and adherence to guidance on the Panel's overall charge, which included ensuring that there were no comments regarding either the appropriateness of the selected alternative or USACE policy. At the end of this process, 14 Final Panel Comments were prepared and assembled. There was no direct communication between the Panel and USACE during the preparation of the Final Panel Comments. The full text of the Final Panel Comments is presented in Section 4.2 of the main report.

# A.5 Final IEPR Report

After concluding the review and preparation of the Final Panel Comments, Battelle prepared a final IEPR report (this document) on the overall IEPR process and the IEPR panel members' findings. Each panel member and Battelle technical and editorial reviewers reviewed the IEPR report prior to submission to USACE for acceptance.

# A.6 Comment Response Process

SFWMD will provide responses (Evaluator Responses) to the Final Panel Comments, and the Panel will respond (BackCheck Responses) to the Evaluator Responses. All SFWMD and Panel responses will be documented by Battelle. Battelle will provide SFWMD and the Panel with a pdf printout of all responses, as a final deliverable and record of the IEPR results.

# A.7 Supplemental Review

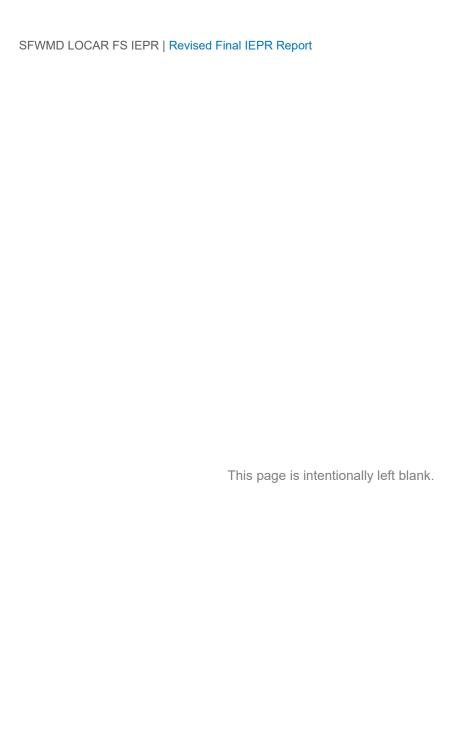
After completion of the original review, design changes were made to the project that impacted portions of the engineering plan and associated cost assessment. At USACE's request, a supplemental review of the changes was conducted. Based on the information that was updated throughout the document, it was determined by Battelle and the panel members that only the hydraulic engineer and geotechnical engineer would need to review the changes. The two engineers reviewed the documents listed in Table A-3. At the end of the supplemental review, it was determined that no additional Final Panel Comments were necessary. The report from the original IEPR was updated to reflect that the supplemental IEPR was performed (i.e., this report).

Table A-3. Documents Reviewed and Provided as Reference/Supplemental Information during the Supplemental IEPR.

Supplement IEPR Review Documents	No. of Review Pages
Sections of the revised Feasibility Study dated December 18, 2023 (Executive Summary, Section 2, 5, 7, and 8, Annex B Part 1, Annex C, Annex I, Appendix C and Appendix F)	474
Appendix A: Engineering Appendix Sections A.0, A.03, A.05, A.07, A.08, A.09, and A.19 dated December 13, 2023 and A.01 and A.06 dated December 18, 2023	152
Appendix A Annex A Sections A-2.2, A-2.5, and A-2.7 dated December 13, 2023	89
Appendix A Annex B-1 and B-2 dated December 13, 2023	329
Appendix A Annex C-1 dated December 18, 2023	28
Appendix B Cost plus two spreadsheets and a copy of the MCACES model dated November 13, 2023	290+
Total # of pages to be reviewed	1,362

# **APPENDIX B**

Identification and Selection of IEPR Panel Members for the SFWMD LOCAR FS Project



### **B.1 Panel Identification**

The candidates for the Independent External Peer Review (IEPR) of the North of Lake Okeechobee Storage Reservoir Section 203 Study Lake Okeechobee Component A Reservoir Feasibility Study (hereinafter: SFWMD LOCAR FS IEPR) Panel were evaluated based on their technical expertise in the following key areas: Civil Works planning/ economics, environmental/ecological evaluation, hydraulic engineering, and geotechnical engineering. These areas correspond to the technical content of the review documents and overall scope of the SFWMD LOCAR FS project.

To identify candidate panel members, Battelle reviewed the credentials of the experts in Battelle's Peer Reviewer Database, sought recommendations from colleagues, contacted former panel members, and conducted targeted Internet searches. Battelle evaluated these candidate panel members in terms of their technical expertise and potential conflicts of interest (COIs). Of these candidates, Battelle chose the most qualified individuals, confirmed their interest and availability, and ultimately selected four experts for the final Panel. The remaining candidates were not proposed for a variety of reasons, including lack of availability, disclosed COIs, or lack of the precise technical expertise required.

Candidates were screened for the following potential exclusion criteria or COIs. These COI questions were intended to serve as a means of disclosure in order to better characterize a candidate's employment history and background. Battelle evaluated whether scientists in universities and consulting firms that are receiving USACE-funding have sufficient independence from USACE to be appropriate peer reviewers. Guidance in OMB (2004, p. 18) states,

"...when a scientist is awarded a government research grant through an investigator-initiated, peer-reviewed competition, there generally should be no question as to that scientist's ability to offer independent scientific advice to the agency on other projects. This contrasts, for example, to a situation in which a scientist has a consulting or contractual arrangement with the agency or office sponsoring a peer review. Likewise, when the agency and a researcher work together (e.g., through a cooperative agreement) to design or implement a study, there is less independence from the agency. Furthermore, if a scientist has repeatedly served as a reviewer for the same agency, some may question whether that scientist is sufficiently independent from the agency to be employed as a peer reviewer on agency-sponsored projects."

The term "firm" in a screening question referred to any joint venture in which a firm was involved. It applied to any firm that serves in a joint venture, either as a prime or as a subcontractor to a prime. Candidates were asked to clarify the relationship in the screening questions.

Panel COI Screening Questionnaire for the IEPR of the North of Lake Okeechobee Storage Reservoir Section 203 Study Lake Okeechobee Component A Reservoir Feasibility Study

- Previous and/or current involvement by you or your firm in the North of Lake Okeechobee Storage Reservoir Section 203 Study Lake Okeechobee Component A Reservoir Feasibility Study (hereinafter: LOCAR FS) and related projects.
- 2. Previous and/or current involvement by you or your firm in water storage projects in the central Everglades region.

# Panel COI Screening Questionnaire for the IEPR of the North of Lake Okeechobee Storage Reservoir Section 203 Study Lake Okeechobee Component A Reservoir Feasibility Study

- 3. Previous and/or current involvement by you or your firm in the conceptual or actual design, construction, or operation and maintenance (O&M) of any projects related to the LOCAR FS.
- 4. Current employment by the SFWMD.
- 5. Previous and/or current involvement with paid or unpaid expert testimony related to the LOCAR FS or central Everglades region.
- 6. Previous and/or current employment or affiliation with the non-Federal sponsors or any of the following cooperating Federal, State, County, local and regional agencies, environmental organizations, and interested groups (for pay or pro bono):
  - South Florida Water Management District
  - Everglades National Park
  - Florida Department of Environmental Protection
  - U.S. Fish and Wildlife Service (USFWS)
  - U.S. Geological Survey
  - Florida Department of Agricultural and Consumer Services
  - Florida Wildlife Conservation Commission
  - Any Florida Counties or Municipalities around Lake Okeechobee
  - USACE
  - members of RECOVER.
- 7. Past, current, or future interests or involvements (financial or otherwise) by you, your spouse, or your children related to Lake Okeechobee or the central Everglades.
- 8. Current personal involvement with other USACE projects, including whether involvement was to author any manuals or guidance documents for USACE. If yes, provide titles of documents or description of project, dates, and location (USACE district, division, Headquarters, Engineer Research and Development Center [ERDC], etc.), and position/role. Please highlight and discuss in greater detail any projects that are specifically with the Jacksonville District.
- 9. Previous or current involvement with the development or testing of models that were used for, or in support of, the LOCAR FS project.
  - a. RSMBN (Regional Simulation Model BASINS)
- 10. Current firm involvement with other USACE projects, specifically those projects/contracts that are with the Jacksonville District. If yes, provide title/description, dates, and location (USACE district, division, Headquarters, ERDC, etc.), and position/role. Please also clearly delineate the percentage of work you personally are currently conducting for the Jacksonville District. Please explain.
- 11. Any previous employment by SFWMD or USACE Jacksonville District. If yes, provide title/description, dates employed, and place of employment (district, division, Headquarters, ERDC, etc.), and position/role.

# Panel COI Screening Questionnaire for the IEPR of the North of Lake Okeechobee Storage Reservoir Section 203 Study Lake Okeechobee Component A Reservoir Feasibility Study

- 12. Any previous employment by SFWMD as a contractor (either as an individual or through your firm) within the last 10 years. If yes, provide title/description, dates employed, and place of employment (district, division, Headquarters, ERDC, etc.), and position/role.
- 13. Previous experience conducting technical peer reviews. If yes, please highlight and discuss any technical reviews concerning the central Everglades region, and include the client/agency and duration of review (approximate dates).
- 14. Pending, current, or future financial interests in contracts/awards from SFWMD related to the LOCAR FS project.
- 15. Significant portion of your personal or office's revenues within the last three years came from SFWMD contracts.
- 16. Significant portion of your personal or office's revenues within the last three years came from USACE Jacksonville contracts.
- 17. Any publicly documented statement (including, for example, advocating for or discouraging against) related to the LOCAR FS project.
- 18. Participation in relevant prior and/or current Federal studies related to the LOCAR FS project.
- 19. Previous and/or current participation in prior non-Federal studies related to the LOCAR FS project.
- 20. Has your research or analysis been evaluated as part of the LOCAR FS project?
- 21. Is there any past, present, or future activity, relationship, or interest (financial or otherwise) that could make it appear that you would be unable to provide unbiased services on this project? If so, please describe.

Providing a positive response to a COI screening question did not automatically preclude a candidate from serving on the Panel. For example, participation in previous USACE technical peer review committees and other technical review panel experience was included as a COI screening question. A positive response to this question could be considered a benefit.

# **B.2 Panel Selection**

In selecting the final members of the Panel, Battelle chose experts who best fit the expertise areas and had no COIs. Table B-1 provides information on each panel member's affiliation, location, education, and overall years of experience. Battelle established subcontracts with the panel members when they indicated their willingness to participate and confirmed the absence of COIs through a signed COI form. USACE was given the list of candidate panel members, but Battelle selected the final Panel.

Table B-1. SFWMD LOCAR FS IEPR Panel: Summary of Panel Members

Name	Affiliation	Location	Education	P.E.	Exp. (yrs)			
Civil Works Plannir	Civil Works Planning / Economics (Dual Role)							
Don Ator	Independent Consultant	Baton Rouge, LA	M.S., Economics and Agriculture Economics; M.B.A., Concentration in Finance and Accounting	N/A	40+			
Environmental/Eco	logical Evaluation							
Kris Thoemke	Eolas Consultants, LLC	Daytona Beach, FL	Ph.D., Biology	No	44			
Hydraulic Engineeri	ng							
Michael Kabiling	Taylor Engineering, Inc.	Jacksonville, FL	Ph.D., Hydraulics and Coastal Engineering	Yes	30			
Geotechnical Engin	Geotechnical Engineering							
Bijay K. Panigrahi	AMCON, Inc.	Orlando, FL	Ph.D., Civil Engineering	Yes	40			

Table B-2 presents an overview of the credentials of the final four members of the Panel and their qualifications in relation to the technical evaluation criteria. More detailed biographical information on the panel members and their areas of technical expertise is given in Section B.3.

Table B-2. SFWMD LOCAR FS IEPR Panel: Technical Criteria and Areas of Expertise

	or	<b>Thoemke</b>	Kabiling	Panigrahi
Technical Criterion	Ator	۲ ۲	Σ	Ра
Civil Works Planning / Economist (Dual Role)				
Minimum 10 years of demonstrated experience in public works planning	X			
Very familiar with USACE plan formulation process, procedures, and standards	X			
Familiar with evaluation of alternative plans for ecosystem restoration projects	X			
Experience with high public and interagency interests and may have nearby project impacted sensitive habitats	X			
Familiarity with USACE standards and procedures is required	X			
At least ten years of experience directly related to water resource economic evaluation or review	X			
Minimum M.S. degree or higher in economics	X			
Familiar with the USACE planning process, guidance, and economic evaluation techniques including cost-effectiveness-incremental cost analyses and procedures associated with identifying the National Ecosystem Restoration plan	X			
Environmental/ Ecological Evaluation				
At least 10 years of experience directly related to water resource environmental evaluation or review and National Environmental Policy Act (NEPA) compliance		Х		
Minimum M.S. degree or higher in a related field		X		
Extensive experience working with wetlands and estuarine ecosystems		X		
Familiar with USACE calculation and application of environmental impacts and benefits		X		
Experience in the South Florida region is preferred but not required		X		
Hydraulic Engineer				
Registered professional engineer			Х	
Minimum of 10 years of experience in hydrologic and hydraulic engineering or as professors from academia with extensive background in hydrologic and hydraulic theory and practice			x	
Knowledge of south Florida hydrology and water management			X	
Minimum M.S. degree in engineering			X	
Familiar with the application of integrated surface water and groundwater models, including the capability to review typical data output from hydrologic models			X	

Table B-2. SFWMD LOCAR FS IEPR Panel: Technical Criteria and Areas of Expertise (continued)

Technical Criterion	Ator	Thoemke	Kabiling	Panigrahi
Prior experience with some of the hydrologic modeling tools selected for project application, including the RESOPS, LOOPS, RSMBN, SFWMM, RSMGL, DMSTA and HEC-RAS, is preferred but not required			X	
Active participation in related professional societies is encouraged			X	
Geotechnical Engineer				
At least 10 years of experience directly related to geologic processes in coastal environments				X
Minimum M.S. degree in a related field				X
Extensive experience working with geomorphic processes in wetlands and coastal ecosystems				X
Experience in the South Florida region is preferred but not required				X

### **B.3 Panel Member Qualifications**

Detailed biographical information on each panel members' credentials, qualifications and areas of technical expertise is provided in the following paragraphs.

Name
Role
Affiliation

Don Ator
Civil Works Planning/Economist (Dual Role)
Independent Consultant

Mr. Ator is an independent consultant and serves as Research Associate, Professor, and Undergraduate Advisor in the Department of Agriculture Economics and Agribusiness at Louisiana State University. He earned his M.S. in economics and agriculture economics and his M.B.A. with a concentration in finance and accounting from Louisiana State University. His current research is in financial resiliency analysis and planning for local governments in Louisiana, Texas, Alabama, Mississippi, Florida, Georgia, Kentucky, and Nebraska.

Mr. Ator has 44 years of specialized experience conducting public works planning and water resource economic evaluations and technical reviews of USACE Civil Works Projects throughout the nation. His expertise includes planning, data assembly, analysis, and formulating and evaluating the economic feasibility of alternatives to identify a tentatively selected plan. Mr. Ator has performed technical analysis and reviews of project cost analyses, financial documentation for cost-sharing agreements, and risk and uncertainty analyses on hundreds of Civil Works projects. He has developed economic net benefits and benefit-cost ratios of alternatives for decision documents that authorize Congressional funding for civil works projects.

Mr. Ator's familiarity with the USACE plan formulation process is evidenced by his service as a team leader for the USACE New Orleans District while embedded in the Plan Formulation Branch. His responsibilities included directing the plan formulation activities of three plan formulators by providing project oversight and review to ensure compliance with USACE procedures and guidelines as set forth in ER 1105-2-100. Mr. Ator has experience directly dealing with the USACE SMART planning process as outlined in the Planning Manual Part II: Risk-Informed Planning and has worked closely with USACE since its implementation in 2015. Selected USACE project summaries are provided below.

- Caño Martín Peña (CMP) Ecosystem Restoration Feasibility Study and Integrated Environmental Impact Statement (EIS) in San Juan, Puerto Rico, USACE, Jacksonville District. Mr. Ator prepared the following sections of this report: recreation plan; the plan formulation; real estate plan; and economic analysis. He used the USACE IWR Planning Suite investment decision support tool to formulate and evaluate the monetary and non-monetary cost and benefits of the alternative plans to identify the Tentatively Selected Plan using Cost-Effectiveness and Incremental Cost Analysis (CE/ICA). In addition, he prepared the responses to comments from the District Quality Control, Agency Technical Review (ATR) and Independent External Peer Review (IEPR) comments for the report documents.
- Licking River Watershed and Dillon Lake Ecosystem Restoration Project, OH (Huntington District, USACE). For this project Mr. Ator was responsible for developing, evaluating, and recommending alternatives to restore the aquatic ecosystem of the Licking River Watershed and Dillon Lake. Trends in economic growth in the watershed had critically impaired the aquatic and riparian ecosystem and resulted in excessive sediment deposition in the reservoir. The IWR Planning Suite investment decision support tool was employed to formulate and evaluate the ecosystem restoration alternative plans involving monetary and non-monetary cost and benefits using CE/ICA.
- Grand and White Lakes Water Management Study, Southwest LA (New Orleans District, USACE). This project was conducted to assess the economic impacts of the quantity and quality of water under different management plans in the Grand and White Lakes system in the southwestern coastal area of Louisiana. The different management plans under consideration would affect water levels in the lakes and have economic impacts on coastal and shoreline erosion, commercial fisheries, wildlife (trapping industry), the quality of irrigation water (rice industry), and water levels in the Gulf Intracoastal Waterway (shipping industry). Over 160 surveys of farmers, navigation interests, irrigation companies, commercial fishers, hunters, trappers, and federal, state, and local government officials were conducted to collect information to assess the economic impacts of land loss due to erosion, factors causing erosion and water quality impacts (primarily salinity levels). Results of the project informed decision makers of the economic impacts of the alternative management plans under consideration for the lake system in identifying the Tentatively Selected Plan.

Mr. Ator has participated in the review of over two dozen water resource decision documents justifying construction efforts including Internal Technical Reviews, ATRs and IEPRs. Mr. Ator is actively involved in professional engineering and scientific societies, including the Society of American Military Engineers (SAME) and the American Society of Civil Engineers (ASCE).

Name Role Affiliation

Kris Thoemke, Ph.D. Environmental/ Ecological Evaluation Eolas Consultants, LLC

Dr. Thoemke is an independent consultant and part-time American Public University System faculty member. He received his Ph.D. in biology from the University of South Florida in 1979 and is a Certified

Environmental Professional. He has 44 years of experience as a professional ecologist in South Florida and has been a researcher and land manager for the State of Florida, a private ecological consultant, an environmental and outdoor communicator, and an Everglades project manager for a non-profit organization. He also teaches undergraduate- and graduate-level courses for the American Public University System.

His familiarity with water resource environmental evaluation is evident in his work with wetlands and estuarine ecosystems in South Florida and coastal Louisiana. Since 2005, Dr. Thoemke has been an environmental consultant working on freshwater, estuarine, and nearshore marine resources in Southwest Florida, emphasizing Lee, Collier, Charlotte, and Manatee Counties. His research focuses on evaluating the ecological performance of seagrasses and oyster communities from disturbances such as sedimentation, physical changes, and the impacts of excessive freshwater input.

Dr. Thoemke has assessed construction impacts on the marine and terrestrial ecology of coastal regions with emphasis on benthic invertebrates, seagrasses, shorebirds, and dune plant communities at Stump Pass, Big Carlos Pass, and Blind Pass, Florida. Dr. Thoemke has experience permitting and mitigating construction impacts resulting from coastal and upland development on seagrasses, beach and dune systems, nesting sea turtles, shorebirds, and upland species found in the coastal and beach/dune habitats. In addition, he has conducted post-storm analyses of beach and dune systems, completed Section 7 assessments for listed species under National Marine Fisheries Service jurisdiction, coordinated with the U.S. Fish and Wildlife Service (USFWS) on Biological Opinions, and conducted essential fish habitat (EFH) consultation for projects along the Gulf Coast in southwest and south central Florida.

He has experience with wetlands and estuarine ecosystems which are hydrologically connected to the Everglades. He was a member of the IEPR teams that reviewed the Lake Okeechobee System Operating Manual IEPR and Loxahatchee River Watershed Restoration Project, Draft Integrated Project Implementation Report and EIS. Dr. Thoemke also has 40 years of experience as an active recreational user of Lake Okeechobee, the Everglades and Big Cypress Swamp, and the coastal zone of Southwest Florida.

Dr. Thoemke is familiar with large, complex Civil Works projects with high public and interagency interests. His direct experience includes his work as a wetland scientist on the Florida Everglades restoration program, ongoing involvement as the environmental scientist for the Charlotte County Florida Erosion Control Project for Stump Pass, and participation on a team working on large Civil Works coastal restoration projects for the State of Louisiana in the Mississippi Delta region.

Before entering the consulting field, he was a professor and Program Chair of the Environmental Management MS program at Hodges University. For the past 11 years, he has taught undergraduate-and graduate-level courses in Environmental Policy, Regulation and Law, Conservation Biology, and Restoration Ecology. He instructs students on methods for evaluating ecological performance in various environments in these classes. The course material discusses temporal, spatial, and spatial—dynamic ecological models. Through teaching these classes, he has become conversant with the methods for evaluating ecological performance in upland, riverine, wetland, and estuarine ecosystems.

Dr. Thoemke is an active NEPA practitioner. He began preparing Environmental Assessments (EA) and EISs and assessing large, complex projects in 2012. Dr. Thoemke was the project manager on the Port Everglades Ocean Dredged Material Disposal Site EA, which included addressing Marine Mammals Protection Act listed species, preparing sections of the EIS for the Terrebonne Basin Barrier Island Shoreline Restoration Project, Louisiana, including the Endangered Species Act and EFH sections, and was the primary author of the West Grande Terre Beach Nourishment and Stabilization Project EA. He has also reviewed EISs and EAs for other coastal storm risk management projects in the Mississippi Delta and along the Gulf and Atlantic coasts.

He is familiar with all NEPA EA and EIS requirements. For the past 11 years, he has taught graduate-level classes in Environmental Impact Assessment, Environmental Policy, Regulation and Law, and NEPA. Through teaching these classes, he has read hundreds of EAs and EISs while working with students and reads extensively about NEPA in professional journals.

Specific to the LOCAR project, he is familiar with the Regional Simulation Model Basins (RSMBN) used on this project to calculate Habitat Units (HUs) based on performance measures for Lake Okeechobee and the Northern Estuaries. This model was used in the Lake Okeechobee System Operating Manual EIS that he reviewed as an IEPR member in 2022. He also has experience reviewing how HUs were developed and applied in the Loxahatchee River Watershed Restoration Project, Draft Integrated Project Implementation Report and Environmental Impact Statement; Central and Southern Florida Project, Comprehensive Everglades Restoration Plan, Lake Okeechobee Watershed Restoration Project; and Central Everglades Planning Project (CEPP) Draft Project Implementation Report and Environmental Impact Statement.

Dr. Thoemke is a member of the National Association of Environmental Professionals (NAEP) and the Academy of Board Certified Environmental Professionals. He presented papers on NEPA topics with his master's degree students at past annual NAEP conferences and, in 2019, was co-author of the paper, Implementing EO 13807 – Coordinating NEPA and Compliance with Other Federal Laws (Environmental Practice, 21:4, 159-170).

Name Role Affiliation Michael Kabiling, Ph.D., P.E., CFM Hydraulic Engineer Taylor Engineering, Inc.

Dr. Kabiling is a senior engineer with Taylor Engineering, Inc. in Jacksonville, Florida, an engineering consulting firm that specializes in hydrology, hydraulic, and coastal engineering. Dr. Kabiling has more than 30 years of experience with advanced expertise in water resources engineering, coastal engineering, numerical modeling, and climate change resiliency. He earned his Ph.D. in hydraulic and coastal engineering from the Yokohama National University, Japan, in 1994; is a professional engineer (PE) licensed in Florida, Georgia, South Carolina, and Washington; and is a Certified Floodplain Manager. Specifically, he has over 15 years of experience in hydrologic and hydraulic (H&H) engineering, flood risk management, and H&H modeling. Dr. Kabiling has a good knowledge of south Florida hydrology and water management; understands the water storage and conveyance in south Florida; is knowledgeable of associated H&H model applications related to wetland restoration; and is familiar with the application of integrated surface water and groundwater models, including the capability to review typical data output from hydrologic models through his (a) IEPR work on USACE's Modified Water Deliveries to Everglades National Park and Canal 111 South Dade Projects Combined Operational Plan in Palm Beach and Miami-Dade Counties, (b) IEPR work on USACE's Lake Okeechobee System Operating Manual (LOSOM), and (c) flood risk engineering work in USACE's Lake Okeechobee/Herbert Hoover Dam Breach/Dam-Break Analysis project. As a steering committee member in the Federal Emergency Management Agency's (FEMA) coastal surge flood studies along coastal Georgia and northeast Florida, east central Florida, and south Florida; and as IEPR hydraulic engineer reviewer in various central and south Florida studies, Dr. Kabiling is experienced in evaluating project effects in accordance with various assessments and guidance from FEMA, USACE, SFWMD, and other agencies. As the consulting flood engineer and IEPR reviewer in the three projects mentioned above, he has prior experience/knowledge in the application of hydrologic modeling tools including the LOOPS, RSMBN, RSMGL, DMSTA, and HEC-RAS.

As the consulting flood engineer in the Herbert Hoover Dam Breach Dam-Break Analysis project, he has knowledge in the application of risk analysis specific to design of high hazard impoundments and dam safety design criteria for high hazard impoundments. As part of the Jordan Creek Feasibility Study Report and Environmental Assessment, Springfield Greene County, MO peer review panel, Dr. Kabiling applied the USACE's evaluation of H&H modeling completed under SMART planning and principles in the review process.

In 2011, Dr. Kabiling was a water resources engineer, reviewed previous water supply studies and data, conducted field reconnaissance to inspect existing reservoir levees and dam structures, and evaluated different reservoir development schemes for the Wolf-Pennywash Creek Reservoir Water Supply Permitting Project, Osceola County, Florida. Dr. Kabiling is a member of the ASCE, Association of State Floodplain Managers, Association of State Dam Safety Officials, and International Association for Hydro-Environmental Engineering and Research.

Name Role Affiliation Bijay K. Panigrahi, Ph.D., P.E., P.G., D.WRE, BCEE, CUC Geotechnical Engineer AMCON, Inc.

Dr. Bijay K. Panigrahi is a Principal Engineer and President of AMCON, Inc. (formerly BPC Group). Dr Panigrahi is a licensed Professional Geologist (P.G.) in Florida and North Carolina, Certified Underground Utility and Excavation Contractor (CUC) in Florida, Board Certified Environmental Engineer (BCEE), Diplomate, Water Resources Engineering (D.WRE), and a registered Professional Engineer (P.E.) in Florida, Virginia, and Michigan. He received his Ph.D. in Civil Engineering from Drexel University in 1985 and an M.S. in Civil Engineering and Geology from Oklahoma State University in 1981.

He has more than 35 years of experience in projects involving civil infrastructures including design, evaluation and management of diversified geotechnical and geohydrological projects involving site investigations, feasibility studies, seepage evaluations, foundation analyses, slope stability analyses, soil stabilization, and construction specifications. His geotechnical experience includes soil suitability studies, slope stability analyses, foundation and settlement analyses including bridge foundations, sinkhole evaluation and mitigation, construction dewatering, sheet pile design, slurry wall design, and pavement and drainage system design. He has designed a number of roadways and flow control structures that include bridges, culverts, weirs, pump stations, stormwater retention ponds, infiltration basin, gypsum stacks, seepage control measures, canals, and levees/dikes. He has used statistical and geostatistical analyses in numerous modeling projects as a tool for accuracy assessments and data verification and validation.

Dr. Panigrahi has assessed and designed several canal conveyance systems and water resources control structures such as levees/dikes, culverts, reservoirs, and treatment systems. He has completed civil engineering infrastructure projects (Comprehensive Everglades Restoration Plan (CERP) and non-CERP) in Florida involving modeling and design of hydraulic structures (reservoirs/impoundments, canals, culverts, and pump stations) and hydraulic measurements and rating analyses.

He has also completed wave run analyses and scour evaluation for extreme hurricane conditions on Big Sand Lake to assist in the design of the Westgate Lakes resort in Orlando, Florida, developed high-level hydrologic restoration plan for a 92 sq-mi Yuca Pens watershed for SFWMD, and completed simulation of natural systems (pre-1950 conditions) and future conditions (2050 land use) for the Southwest Florida Feasibility Study area (> 5000 sq mi) for the SFWMD/USACE.

Dr. Panigrahi has worked on numerous planning, design, permitting, and construction projects. Most notably, they include gravity bypass, earthen cofferdam, dewatering and shoring, traffic control, erosion

control, environmental protection for C-44 Reservoir/STA System Discharge Project, SFWMD; feasibility study (hydrologic and hydraulic modeling, environmental and permitting issues, seepage and stability analyses, and retrofit alternatives) for replacement and/or retrofit of the coastal gated spillway structure S-46, SFWMD; and engineering services for design and construction of an 840 ft long temporary outer wall system in the ocean with more than 25 ft tidal head differential consisting of steel sheet pile cofferdam, shoring, and dewatering/rewatering system for WRA Land/Water Interface, Kings Bay Navy Submarine Base, US Navy.

His projects also include designs, plans, and permits for earthen cofferdams, sheet pile and shoring systems, dewatering, traffic control, erosion control, environmental protection for STA1W Expansion #2 project, SFWMD; design of seepage canal and reservoir impact evaluation on the surrounding community for the Site 1 Impoundment (Frein Reich Preserve) BODR project, SFWMD; civil and geotechnical engineering services (scour analysis, bank stabilization, erosion control, sheet piling and bridge foundations) for the Riverside Acres S/D Arch Pipe Replacement project for Orange County; and design of an optimal ground water recovery system and impact evaluation of the recovery system on Cone Ranch wellfield and the surrounding wetlands for the Plant City Phosphate Complex, CFI Industries (1200 ft deep, 282 sq mi).

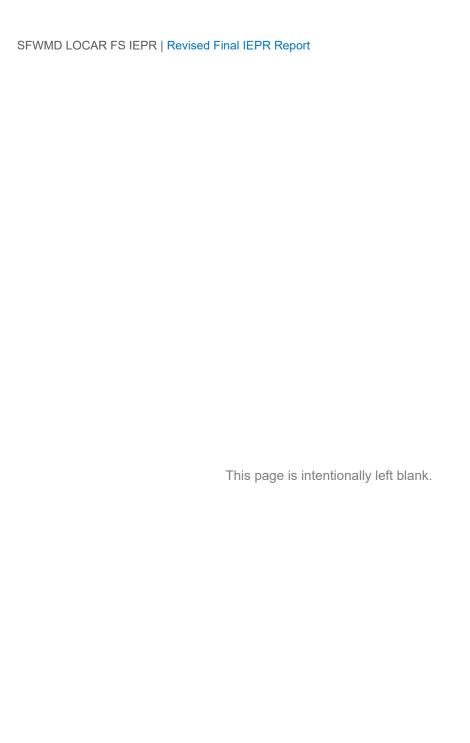
Dr. Panigrahi has served on the Florida Board of Professional Engineers (Gubernatorial Appointment) from 2008 to 2012, and has authored more than 50 technical manuals, monographs, and peer-reviewed papers.



This page is intentionally left blank.

# **APPENDIX C**

Final Charge for the SFWMD LOCAR FS IEPR



Charge Questions and Guidance to the Panel Members for the Independent External Peer Review (IEPR) of the North of Lake Okeechobee Storage Reservoir Section 203 Study Lake Okeechobee Component A Reservoir Feasibility Study

This is the final Charge to the Panel for the SFWMD LOCAR FS IEPR. This final Charge was submitted to USACE as part of the final Work Plan, originally submitted on July 6, 2023. The dates and page counts in this document have not been updated to match actual changes made throughout the project.

#### **BACKGROUND**

Overview of the Comprehensive Everglades Restoration Plan. The south Florida ecosystem includes the Everglades, which encompasses 18,000 square miles from Orlando to the Florida Reef Tract. Everglades National Park (the largest national park east of the Mississippi River, comprising a significant portion of the greater Everglades Ecosystem) is a World Heritage Site, an International Biosphere Preserve and a Wetland of International Importance. The Everglades and the south Florida ecosystem are affected by many factors such as competing demands for recreation, development, and natural and commercial resources and include 68 federally listed threatened and endangered plants and animals.

The Central and Southern Florida (C&SF) project, authorized by Congress in 1948 expanded the existing network of canals, levees, water storage areas and water control structures in south Florida. Project objectives include flood control, regional water supply, prevention of saltwater intrusion, water supply to Everglades National Park, preservation of fish and wildlife, recreation and navigation. While fulfilling these objectives, the project has had unintended adverse effects on the natural environment by disrupting the pre-existing hydrologic regime of the Everglades and south Florida ecosystem. As a result, in 1996, the U.S. Army Corps of Engineers (USACE) in conjunction with the South Florida Water Management District (SFWMD) was directed to develop a comprehensive plan to restore, preserve and protect the south Florida ecosystem while providing for other water-related needs of the region such as water quality and flood protection. The resulting plan was submitted to Congress on July 1, 1999 and consists of proposed structural and operational modifications to the C&SF project.

The recommended plan, identified as the Comprehensive Everglades Restoration Plan (CERP), was approved to provide a framework for the restoration of the natural system under Section 601 of the Water Resources Development Act of 2000. The plan, as documented in the Comprehensive Review Study (Yellow Book), consists of 68 different components that work together, to restore, preserve and protect the south Florida ecosystem while providing for other water related needs of the region. The CERP components will be implemented over an approximate 40-year period. Together, these components will benefit the ecological function of more than 2.4 million acres of the south Florida ecosystem by improving and/or restoring the proper quantity, quality, timing and distribution of water in the natural system while also addressing other concerns such as urban and agricultural water supply and maintaining existing levels of flood protection. The CERP intends to achieve more natural flows by re-directing current flows that go straight to tide, to a more restored flow of water that is distributed throughout the system similar to the pre-drainage conditions (Figure 1).

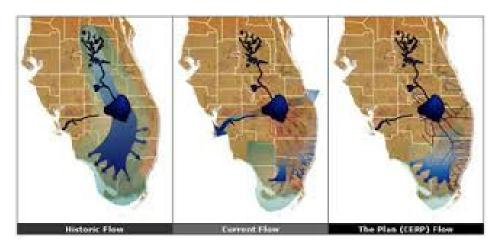


Figure 1. Pre-drainage, current and restored flows to illustrate CERP restoration

Since 2000, much progress has been made. Construction has begun on the first generation of CERP projects authorized by Congress. These include the Picayune Strand Restoration, Indian River Lagoon South, and C-44 Reservoir and Stormwater Treatment projects. Congressional authorization has been received for the second generation of CERP projects, including Biscayne Bay Coastal Wetlands-Phase 1, Caloosahatchee River (C-43) West Basin Storage Reservoir, and C-111 Spreader Canal Western Project, which are already under construction or are operational, and the Broward County Water Preserve Areas project, which is currently being designed. The Central Everglades Planning Project (CEPP) was authorized in 2016 and construction of the Everglades Agriculture Area Reservoir began in February 2023. All these CERP projects contribute significant ecological benefits to the system and specific regional habitats in which they are located. Although substantial progress has been made through the previously authorized projects, additional storage features north of Lake Okeechobee are needed to achieve CERP goals.

CERP Component A. The LOCAR, or Component A in the Yellow Book, is included in CERP, which was approved by Congress as a framework for the restoration of the natural system under Section 601 of WRDA 2000. CERP, as documented in the 1999 Restudy, consists of 68 components. The purpose of Component A is to detain water in a 200,000 acre-foot aboveground storage reservoir during wet periods for later use during dry periods to Lake Okeechobee. Increased storage capacity, north of Lake Okeechobee, would reduce the duration and frequency of both high and low water levels in Lake Okeechobee that are stressful to the lake's littoral ecosystems and cause large discharges from the lake that are damaging to the downstream estuary ecosystems.

The Integrated Delivery Schedule (IDS) provides an overall strategy for project planning, design, and construction of federal projects that are cost-shared with local sponsors as part of the South Florida Ecosystem Restoration Program. The IDS, required as part of the CERP Programmatic Regulations, is based on ecosystem needs, benefits, costs, and available funding. It helps restoration planners, stakeholders, and public focus on priorities, opportunities, and challenges, and provides a path forward to complete construction on previously authorized projects while outlining the next projects to undergo planning and design. The current project planning and anticipated benefits for LOCAR are consistent with the sequencing of projects in the IDS and included in the next generation of CERP project features to provide restoration benefits.

Section 203 Feasibility Study. South Florida Water Management District (SFWMD), as local sponsor to CERP, has prepared this LOCAR Feasibility Study and Environmental Impact Statement. The SFWMD initiated the LOCAR Feasibility Study in 2023 as the non-federal interest in response to Florida Governor's Executive Order 23-06. The goal of LOCAR is to construct Component A of CERP. Similar aboveground storage reservoirs are being constructed to the east, south, and west of Lake Okeechobee.

The SFWMD is preparing this Feasibility Study pursuant to Section 203 of the Water Resources Development Act (WRDA) of 1986, as amended, for submission to the Assistant Secretary of the Army for Civil Works (ASA[CW]). The Jacksonville District, U.S. Army Corps of Engineers (Corps) is the federal agency, acting on the District's behalf, and intends to prepare a National Environmental Policy Act (NEPA, Title 40 of the Code of Federal Regulations, Chapter V, Parts 1500 through 1508) Environmental Impact Statement to support the ASA(CW) review of the Feasibility Study. Section 203 authorizes non-federal interests to undertake feasibility studies of proposed water resources development projects for submission to the ASA(CW). Upon approval of the LOCAR Feasibility Study by the Governing Board of the SFWMD and the ASA(CW), the recommended plan will be submitted to Congress for authorization.

LOCAR expands upon previously authorized projects and ongoing studies to continue progress towards achievement of the level of restoration envisioned for CERP. LOCAR is focused on aboveground water storage north of Lake Okeechobee. Since the original CERP planning was completed in 1999, new studies, policy guidance, data collection, pilot projects, and improvements in hydrologic systems modeling capabilities allowed for refining the knowledge base and approach in ecosystem restoration. This refined approach is used to maximize project benefits and reduce costs and risks to achieve the CERP goals.

The project area covers a portion of the Lake Okeechobee Watershed in Florida including Glades and Highlands counties, along with the Seminole Tribe of Florida Brighton Reservation (Figure 2). The study area includes the project area in the Indian Prairie Basin, along with Lake Okeechobee and the Caloosahatchee and St. Lucie estuaries.




Figure 2. Project and study areas.

#### **OBJECTIVES**

The objective of this work is to conduct an independent external peer review (IEPR) of the North of Lake Okeechobee Storage Reservoir Section 203 Study Lake Okeechobee Component A Reservoir Feasibility Study (hereinafter: LOCAR FS IEPR) in accordance with the Department of the Army, U.S. Army Corps of Engineers (USACE), Water Resources Policies and Authorities' *Review Policy for Civil Works* (Engineer Circular [EC] 1165-2-217, May 1, 2021), and the Office of Management and Budget's (OMB's) *Final Information Quality Bulletin for Peer Review* (December 16, 2004). Peer review is one of the important procedures used to ensure that the quality of published information meets the standards of the scientific and technical community. Peer review typically evaluates the clarity of hypotheses, validity of the research design, quality of data collection procedures, robustness of the methods employed, appropriateness of the methods for the hypotheses being tested, extent to which the conclusions follow from the analysis, and strengths and limitations of the overall product.

The purpose of the IEPR is to "assess the adequacy and acceptability of the economic and environmental assumptions and projections, project evaluation data, economic analyses, environmental analyses, engineering analyses, formulation of alternative plans, methods for integrating risk and uncertainty, models used in evaluation of economic or environmental impacts, and any biological opinions" (EC 1165-2-217; p. 39) for the decision documents. The IEPR will be limited to technical review and will not involve policy review. The IEPR will be conducted by subject matter experts (i.e., IEPR panel members) who meet the technical criteria and areas of expertise required for and relevant to the project.

The Panel will be "charged" with responding to specific technical questions as well as providing a broad technical evaluation of the overall project. Per EC 1165-2-217 (p.41), review panels should identify, explain, and comment upon assumptions that underlie all the analyses, as well as evaluate the soundness of models, surveys, investigations, and methods. Review panels should be able to evaluate whether the interpretations of analysis and the conclusions based on analysis are reasonable. Reviews should focus on assumptions, data, methods, and models. The panel members may offer their opinions as to whether there are sufficient analyses upon which to base a recommendation.

#### **DOCUMENTS PROVIDED**

The following is a list of documents, supporting information, and reference materials that will be provided for the review. The review assignments for the panel members may vary slightly according to discipline.

		Subject Matter Experts				
Review Documents	No. of Review Pages	Civil Works Planner/ Economics	Environmental /Ecological Evaluation	Hydraulic Engineer	Geotechnical Engineering	
Feasibility Study	300	300	300	300	300	
Hydrology and Hydraulics Appendix	100			100		
Engineering Appendix	200			200		
Geotechnical Appendix	200				200	
Cost Engineering Appendix	50				50	
Real Estate Appendix	30	30				
Recreation Appendix	30	30	30			
Environmental, Cultural, and NEPA Appendix	300		300			
Plan Formulation Appendix	90	90	90	90	90	
HTRW and Agricultural Chemicals Appendix	170		170			
Adaptive Management and Monitoring Appendix	190		190			
Environmental Benefits Model Appendix	140		140			
Invasive Species Management Plan Appendix	40		40			
Total Number of Review Pages	1,840	450	1260	690	640	

## **Documents for Reference**

- USACE, Water Resources Policies and Authorities' Review Policy for Civil Works (Engineer Circular [EC] 1165-2-217, May 1, 2021)
- Office of Management and Budget's Final Information Quality Bulletin for Peer Review (December 16, 2004)

# **SCHEDULE & DELIVERABLES**

This schedule is based on the receipt date of the final review documents and may be revised if review document availability changes. This schedule may also change due to circumstances out of Battelle's control such as changes to SFWMD's project schedule and unforeseen changes to panel member and SFWMD availability. As part of each task, the panel member will prepare deliverables by the dates indicated in the table (or as directed by Battelle). All deliverables will be submitted in an electronic format compatible with Microsoft® Word (Office 2003).

Task	Action	Due Date
Meetings	Battelle sends review documents to panel members	7/21/2023
	Battelle convenes kick-off meeting with panel members	7/18/2023
	Battelle convenes kick-off meeting with SFWMD and panel members	7/21/2023
	Battelle convenes mid-review teleconference for panel members to ask clarifying questions of SFWMD	7/28/2023
Review	Panel members complete their individual reviews	8/1/2023
	Battelle provides talking points for Panel Review Teleconference to panel members	8/2/2023
	Battelle convenes Panel Review Teleconference	8/2/2023
	Battelle provides Final Panel Comment templates and instructions to panel members	8/2/2023
	Panel members provide draft Final Panel Comments to Battelle	8/4/2023
	Battelle provides feedback to panel members on draft Final Panel Comments; panel members revise Final Panel Comments	8/05/2023 - 8/08/2023
	Panel finalizes Final Panel Comments	8/9/2023
Final Report	Battelle provides Final IEPR Report to panel members for review	8/11/2023
	Panel members provide comments on Final IEPR Report	8/14/2023
	*Battelle submits Final IEPR Report to SFWMD	8/15/2023
Comment Response	Battelle provides Final Panel Comment response template to SFWMD	8/17/2023
Process	Battelle convenes teleconference with Panel to review the Comment Response process	8/18/2023
	SFWMD provides draft PDT Evaluator Responses to Battelle	8/21/2023
	Battelle provides draft PDT Evaluator Responses to panel members	8/21/2023
	Panel members provide draft BackCheck Responses to Battelle	8/22/2023
	Battelle convenes teleconference with panel members to discuss draft BackCheck Responses	8/23/2023
	Battelle convenes Comment Response Teleconference with panel members and SFWMD	8/24/2023
	SFWMD provides final Evaluator Responses	8/25/2023
	Battelle provides final Evaluator Responses to panel members	8/28/2023
	Panel members provide final BackCheck Responses to Battelle	8/30/2023
	Battelle compiles the panel members' final BackCheck Responses	9/7/2023
	Battelle submits final PDF project file to SFWMD*	9/8/2023

Task	Action	Due Date
	Contract End/Delivery Date	12/29/2023

<sup>\*</sup> Deliverables

#### **CHARGE FOR PEER REVIEW**

Members of this IEPR Panel are asked to determine whether the technical approach and scientific rationale presented in the decision documents are credible and whether the conclusions are valid. The Panel is asked to determine whether the technical work is adequate, competently performed, and properly documented; satisfies established quality requirements; and yields scientifically credible conclusions. The Panel is being asked to provide feedback on the economic, engineering, environmental resources, and plan formulation. The panel members are not being asked whether they would have conducted the work in a similar manner.

Specific questions for the Panel (by report section or appendix) are included in the general charge guidance, which is provided below.

#### **General Charge Guidance**

Please answer the scientific and technical questions listed below and conduct a broad overview of the decision documents. Please focus your review on the review materials assigned to your discipline/area of expertise and technical knowledge. Some sections have no questions associated with them; however, you may still comment on them. Please feel free to make any relevant and appropriate comment on any of the sections and appendices you were asked to review. In addition, please note that the Panel will be asked to provide an overall statement related to 2 and 3 below per USACE guidance (EC 1165-2-217).

- 1. Your response to the charge questions should not be limited to a "yes" or "no." Please provide complete answers to fully explain your response.
- 2. Assess the adequacy and acceptability of the economic and environmental assumptions and projections, project evaluation data, and any biological opinions of the project study.
- Assess the adequacy and acceptability of the economic analyses, environmental analyses, engineering analyses, formulation of alternative plans, methods for integrating risk and uncertainty, and models used in evaluating economic or environmental impacts of the proposed project.
- 4. If appropriate, offer opinions as to whether there are sufficient analyses upon which to base a recommendation.
- 5. Identify, explain, and comment upon assumptions that underlie all the analyses, as well as evaluate the soundness of models, surveys, investigations, and methods.
- 6. Evaluate whether the interpretations of analysis and the conclusions based on analysis are reasonable.
- 7. Please focus the review on assumptions, data, methods, and models.

Please **do not** make recommendations on whether a particular alternative should be implemented, or whether you would have conducted the work in a similar manner. Also, please **do not** comment on or make recommendations on policy issues and decision making. Comments should be provided based on your professional judgment, **not** the legality of the document.

- 1. If desired, panel members can contact one another. However, panel members **should not** contact anyone who is or was involved in the project, or prepared the subject documents.
- 2. Please contact the Battelle Project Manager Lynn McLeod (<u>mcleod@battelle.org</u>) for requests or additional information.
- 3. In case of media contact, notify the Battelle Project Manager, Lynn McLeod (<a href="mailto:mcleod@battelle.org">mcleod@battelle.org</a>) immediately.
- 4. Your name will appear as one of the panel members in the peer review. Your comments will be included in the Final IEPR Report but will remain anonymous.

Please submit your comments in electronic form to the Project Manager, no later than 10 pm ET by the date listed in the schedule above.

# Independent External Peer Review of the North of Lake Okeechobee Storage Reservoir Section 203 Study Lake Okeechobee Component A Reservoir Feasibility Study

#### Charge Questions and Relevant Sections as Supplied by SFWMD

The following Review Charge to Reviewers outlines the objectives of the Independent External Peer Review (IEPR) for the subject study and identifies specific items for consideration for the IEPR Panel.

The objective of the IEPR is to obtain an independent evaluation of whether the interpretations of analysis and conclusions based on analysis are reasonable for the subject study. The IEPR Panel is requested to offer a broad evaluation of the overall study decision document in addition to addressing the specific technical and scientific questions included in the Review Charge. The Panel has the flexibility to bring important issues to the attention of decision makers, including positive feedback or issues outside those specific areas outlined in the Review Charge. The Panel can use all available information to determine what scientific and technical issues related to the decision document may be important to raise to decision makers.

The Panel review is to focus on scientific and technical matters, leaving policy determinations for the SFWMD, and subsequently to USACE and the Army, following submittal of the report to the Assistant Secretary of the Army (Civil Works) in accordance with section 203 of the Water Resources Development Act of 1986, as amended. The Panel should not make recommendations on whether a particular alternative should be implemented or present findings that become "directives" in that they call for modifications or additional studies or suggest new conclusions and recommendations. In such circumstances, the Panel would have assumed the role of advisors as well as reviewers, thus introducing bias and potential conflict in their ability to provide objective review.

Panel review comments are to be structured to fully communicate the Panel's intent by including the comment, why it is important, any potential consequences of failure to address, and suggestions on how to address the comment.

The Panel is asked to consider the following items as part of its review of the decision document and supporting materials.

#### **Broad Evaluation Review Charge Questions**

- 1. Is the need for, and intent of, the decision document clear?
- 2. Does the decision document adequately address the stated need and intent relative to scientific and technical issues?
- 3. Assess the adequacy and acceptability of the <u>project evaluation data</u> used in the study analyses.
- 4. Assess the adequacy and acceptability of the <u>economic</u>, <u>environmental</u>, <u>and engineering</u> <u>assumptions</u> that underlie the study analyses.
- 5. Assess the adequacy and acceptability of the <u>economic</u>, <u>environmental</u>, <u>and engineering</u> methodologies, analyses, and projections.

- 6. Assess the adequacy and acceptability of the <u>models used in the evaluation of existing and</u> future without-project conditions and of economic or environmental impacts of alternatives.
- 7. Assess the adequacy and acceptability of the methods for integrating risk and uncertainty.
- 8. Assess the adequacy and acceptability of the <u>formulation of alternative plans and the range of alternative plans</u> considered.
- 9. Assess the adequacy and acceptability of the <u>quality and quantity of the surveys</u>, investigations, and engineering sufficient for conceptual design of alternative plans.
- 10. Assess the adequacy and acceptability of the <u>overall assessment of significant environmental</u> impacts and any biological analyses.
- 11. Evaluate whether the <u>interpretations of analysis and the conclusions based on analysis are</u> reasonable.
- 12. Assess the considered and tentatively selected alternatives from the perspective of systems, including systemic aspects being considered from a temporal perspective, including the potential effects of climate change.

#### Battelle Summary Charge Questions to the Panel Members<sup>1</sup>

#### **Summary Questions**

13. Please identify the most critical concerns (up to five) you have with the project and/or review documents. These concerns can be (but do not need to be) new ideas or issues that have not been raised previously.

14. Please provide positive feedback on the project and/or review documents.

\_

<sup>&</sup>lt;sup>1</sup> Questions 13 and 14 are Battelle-supplied questions and should not be construed or considered part of the list of USACE-supplied questions. These questions were delineated in a separate appendix in the final Work Plan submitted to USACE.



This page is intentionally left blank.

# BATTELLE

It can be done

Appendix H		Technical Review Documentation
	August 2023 Technical and C	Quality Review
	/ tagast 2020 Teelimear and t	quality Neviett

Lake Okeechobee Sect	tion 203 Government Age		ugust 21 through Septem	nber 1, 2023			Cignificance		Suggested action to remodul /resolut	.1			
Reviewer Name		Reviewer Agency	Report Section	n Page#	Discipline	Comment	Significance of Concern		Suggested action to remedy /resolve concern	Response		Backcheck	2nd Response / 2nd Backcheck
	hydrology, F	FDEP	Annex C	All		The Annex C report tab and header (midway through the report) are shown as Annex H.	low	Confusing for the reader, especially when	Correct the header and label.		Closed		
	hydrogeology, geology, dam safety							toggling between other reports.					
ľ	dain salety												
Tracy Woods, P.G.		FDEP	Annex C	28-Aug	Engineering	There is a reference to "Guidance Memorandum GM #4 and GM #5, but it is not clear where	high	These documents are cited, but it is	Specify where the GMs are included or provide		Closed		
	hydrogeology, geology,					these are provided.		unclear where to review them in support	them.	Memoranda, dated July 2007, published by USACE and SFWMD. This document in PDF format, which contains GMs 1 through 6, as well as other CERP GMs are available at the Office of Everglades Restoration Initiatives webpage at:			
4	dam safety							of the information provided in Annex C.		as well as other CERP GMs are available at the Office of Everglades Restoration Initiatives webpage at:  https://www.evergladesrestoration.gov/cgm			
Tracy Woods, P.G.		FDEP	Annex C	28-Aug	Engineering	The acronym "NGVD88" is cited for the North American Vertical Datum of 1988, when this	high	The units of measure must be recorded	Correct the acronym reference.	R. Sciortino: Text has been corrected.	Closed		
	hydrogeology, geology, dam safety					should be "NAVD 88".		accurately, considering there is a need to convert between NGVD 29 and NAVD 88					
	,							throughout the project measurements.					
Tracy Woods, P.G.	hydrology, hydrogeology, geology,	FDEP	Annex C	28-Oct	Engineering	Weir S-65W is mentioned, but it's location is not identified on Figure C-2, LOCAR Project Vicinity Map.	low	The description of this surface feature is not shown in Figure C-2, which is the	Add a label to Figure C-2 for S-65W.	R. Sciortino: The reference should have been to S-68W. The reference has been revised to be S-68W instead of S-65W. Figures C-3 and C-4 (formerly C-2 and C-3) have been revised to include not only S-68W, but also S-82W and S-83W.	- Closed		
	dam safety					vicinity wap.		intent of this section.		3 and C-4 (formerly C-2 and C-3) have been revised to include not only 3-06W, but also 3-02W and 3-03W.			
Tracy Woods, P.G.	hydrology, F	FDEP	Annex C	14/28	Engineering	In Figure C-3, LOCAR Major Project Features Map , label J is located at S-84 & S-84X, but the	high	Mis-identified features.	Correct the inconsistency.	R. Sciortino: Figure C-4 (formerly Figure C-3) has been corrected to address this inconsistency.	Closed		
	hydrogeology, geology, dam safety					key indicates it is the location for "Gated Spillway (S-83+) (replaces S-83 & S-83X)"							
Tracy Woods, P.G.		FDEP	Annex C	20/28	General/Other	The acronym "LOWRP" is used without definition	low	Doesn't allow for full comprehension of	Define the acronym.	R. Sciortino: The correct acronym in this instance is LOCAR. The acronym has been changed to LOCAR, which is defined in Section	Closed		
l l	hydrogeology, geology,							the material.		C.1 of Annex C.			
	dam safety												
Tracy Woods, P.G.	hydrology, F	FDEP	Annex C	21/28	Engineering	There is a reference to a "S-83+ Spillway" that is unfamiliar.	high	This reference is unfamiliar.	Define this feature or correct a typographical	R. Sciortino: This was a typo. Text has been corrected to be S-84+.	Closed		
	hydrogeology, geology,								error.				
]	dam safety												
Tracy Woods, P.G.	hydrology.	FDEP	Annex C	23/28 and 26	/28 Modeling	Sections C.7.2.2, Hurricane or Tropical Storm Operations , and C.17, Non-Typical Operations,	high	A presumption is made in Appendix	Update the POM to include specific operational	R. Sciortino: The PMF Scenario 1 and 2 simulations, described in Appendix A, Annex A-2.1, do not include any outflow from the	Closed		
	hydrogeology, geology,	-		,		indicate that an operating schedule for extreme storms may be included.	.0	A.5.3.2, Routing of Flood Flows , that the	procedures to follow for different storm	reservoir through the gated outflow structures during the three PMP rainfall periods for Simulations 1 and 2, because that is the			
	dam safety							gates are closed and pumps are non- operational during a PMP event, but there	conditions.	requirement in Part 3 of DCM-2 for simulating PMF Scenarios 1 and 2. This requirement of keeping the gated outflow structures closed during the rainfall periods of these simulations is only a conservative modeling/simulation requirement to ensure that the			
								is no operational schedule specific to		simulated MWSL is not underpredicted by the model; and is not an operational requirement for the constructed reservoir. This is			
								storm events for LOCAR.		explained in the last paragraph on page 3 of DCM-3. These simulations are used for the purpose of sizing the overflow spillway(s)			
										and simulating the MWSL for CERP reservoirs, which is needed for wind/wave/overwash modeling.			
										Sections C.7.2.2, C.8.1, and C.8.2 have been updated in response to this comment. In addition, these sections as well as other			
										sections in the LOCAR DPOM have been updated to more closely match selected sections in the C-44 Reservoir PPOM (dated May 2021), since the C-44 Reservoir project operations have some similarity to the project operations planned for LOCAR.			
										2022/, since the C 44 haser on project operations nate some similarity to the project operations planned for countries			
Tracy Woods, P.G.	hydrology E	EDEP	Annex C	25/28	Modeling	In C.12, Flood Emergency Action Plan , it is stated that one "has yet to be determined", but	high	An EAP (as referred to elsewhere) for this	Add the condition that an Inundation Study and	R. Sciortino: Section C.12 has been updated to address this comment. The requirement that an EAP be completed before the	Closed		
	hydrogeology, geology,		, unica c	23/20	Modeling	does not provide when one will be created.	6	High Hazard Potential dam should be	EAP, including evacuation maps, will be	reservoir's first-fill has been included in Section C.12 and in Section A.19 of Appendix A.	Closed		
4	dam safety							developed prior to first-fill.	developed prior to first-fill.				
	hydrology, hydrogeology, geology,	FDEP	Appendix A	11/202	Engineering	"I&C" is referenced, but not defined.	low	The term may be unfamiliar to the reader.	Define the term.	R. Sciortino: Text has been revised to address this comment. I&C is an abbreviation for instrumentation and control. The planning level I&C design for LOCAR is presented in Section A.14 of Appendix A.	Closed		
	dam safety									pariting refer face design for country presented in section 7.2.4 or appendix 7.			
Tracy Woods, P.G.	hydrology, F	FDEP	Appendix A	20/202	Engineering	The reference to "PS-1" in Section A.3.3.4 appears to be erroneous, as it should be "PS-2".	medium	This location for PS-1 conflicts with the	Correct referenced "PS-1" to "PS-2".	R. Sciortino: This was a typo. Text has been corrected to be PS-2.	Closed		
l l	hydrogeology, geology,							location shown in Figure A.1-1., Overall					
Tracy Woods, P.G.	dam safety hydrology, F	FDEP	Appendix A	32/202	Modeling	Section A.5.2, Design Storms and Floods , refers to "J-Tech (2023)" for the Design Case	high	Site Plan of Recommended Plan.  The location of this report is not provided,	State that this report is included in the Annex A-	- R. Sciortino: Text has been revised to address this comment. The reference to J-Tech (2023) has been replaced with a reference	Closed		
l l	hydrogeology, geology,					studies.		hampering its review.	2 of Appendix A.	to Annex A-2.1.1.			
Tracy Woods, P.G.	dam safety hydrology. F	FDEP	Appendix A	63/202	Engineering	Figures A.8.2-1 and A.8.2-2 are cited as showing the typical section locations and section	high	The information on the figures cannot be	Insert scalable figures.	R. Sciortino: These figures have been replaced with legible ones.	Closed		
	hydrogeology, geology,					details, respectively, but appear illegible at larger scales.	-	reviewed.	_				
Tracy Woods, P.G.	dam safety hydrology. F	FDEP	Appendix A	63/202	Engineering	A rapid drawdown analysis was evaluated at "a rate faster than could reasonably be	high	The aggregate maximum numning rates in	Identify vicinity groundwater well locations	J-Tech: During the PED phase, this frost protection, groundwater well pumping scenario should be simulated using the	Closed		
	hydrogeology, geology,		***************************************	,		achieved during operations", which does not address the rate that could occur from frost	.0	vicinity groundwater wells used for	maximum pumping rates, and whether the stud	y updated/improved LOCAR 3D seepage model to be prepared during the PED phase; to determine the drawdown effect that these			
]	dam safety					freeze protection.		irrigation during frost freeze crop		well pumps would have on the water table around the reservoir, during frost protection pumping that would likely happen during the dry season. The well pumps inputted into the 3D seepage model would include, but not necessarily be limited to the			
									Additionally, consider adding multi-depth				
										would then be used during the PED phase, to run 2D seepage/slope stability simulations for this frost protection pumping			
										scenario. Appendix A, Sections A.8.15 and A.9.4 has been updated to include the recommendation that this frost protection pumping scenario be simulated in the 3D and 2D LOCAR seepage models during the PED phase.			
Tracy Woods, P.G.		FDEP	Appendix A	69/202	Modeling	Annex B-2 is cited as presenting the seepage and slope stability analysis, but it was not	high			R. Sciortino: There was an error in the Appendix A Annexes table of contents that generated this comment. The Appendix A	Closed		
	hydrogeology, geology, dam safety					found in Annex B-1 (as indicated in the Table of Contents (TOC)). Additionally, B-3 is not cited in the text, but it is listed in the TOC.		Stability Model File , and B-3, Three- Dimensional Seepage Model Files , (within	subsections in Annex B-1, Geotechnical Investigations and Design, for review. Consider	Annexes table of contents has been corrected to address this comment.			
ſ								Annex B-1) do not appear to be provided	relabeling B-2 and B-3 as B-1.2 and B-1.3 in				
								and cannot be reviewed.	Annex B-1 or clearly state where they are found e.g., Annex B-2 in Annex B-1.				
Tracy Woods, P.G.		FDEP	Appendix A	202/202	Policy	The agencies cited with EAP guidance do not include a major contributor, the Federal	low		Add "FEMA".	R. Sciortino: Section A.19 has been revised to include FEMA and a reference to FEMA's dam safety guidelines.	Closed		
	hydrogeology, geology, dam safety					Emergency Management Agency (FEMA).		FEMA P-64 and FEMA P-946) and resources available to advise dam owners					
	duii saiety							on developing an Emergency Action Plan.					
			_1				1	ı	I		1		

Lake Okeechobee S	ection 203 Government A Area(s) of	gency Review A	ugust 21 through Septemb	per 1, 2023			Significance		Suggested action to remedy /resolve	e		
Reviewer Name	e Experience	Agency	Report Section	Page #	Discipline	Comment	of Concern	Basis of Concern	concern	Response	Backcheck	2nd Response / 2nd Backcheck
	hydrology, hydrogeology, geology, dam safety	FDEP	Appendix F	17-Apr			high	The terms dam and levee are not interchangeable. A levee has different construction requirements and functionality.	Replace all references to "levee" in the report t "dam".		Closed	
Tracy Woods, P.G.	hydrology, hydrogeology, geology, dam safety	FDEP	Appendix F	17-Apr	Engineering	The perimeter is reported as "approximately 21 miles", but it is reported as "18 miles" in the other reports.	low	Inconsistent with the project description in Annex B that the permitter is 18 miles.	in Replace "21" with "18" where appropriate within the report.	18 is the perimeter mileage of the dam, and 21 is the perimeter + 3 miles of divider dam as I see it in the graphic I was given in Google Earth	Closed	
Stanley Ganthier		FDEP	Main Report	ES-5	Engineering	Figure ES-3 - LOCAR Recommended Plan features shows the average reservoir storage depth at NFSL as 19 feet, while Line 21 on Page ES-3 shows this depth as 18 feet.	low	Inconsistent description of an important aspect of the proposed reservoir	Edit Line 21 on Page E5-3 to show the average reservoir storage depth at NFSL as 19 feet for the Recommended Plan which is Alternative 1 with refinements for a reduced footprint to avoid environmentally sensitive uplands.	Depth updated to revised number, 18. No change was made.	Incomplete. Please now revise Figure ES-2 (formerly Figure ES-3) "LOCAR Recommended Plan features" to show a depth of 18 ft (not 19 ft).	The figure has been updated. Thank you!  / Backcheck closed January 2024. Yes.
Stanley Ganthier	Permitting for environmental restoration projects, water quality, environmental engineering	FDEP	Main Report	Pages ES-10 an 6-20		In Tables ES-6 and 6-11 - Water Restrictions for Lake Okeechobee Service Area, the percentages shown in the "Reduction in Cutbacks Compared to ECB" column are incorrect for the FWO, Alt 1, Alt 2 and Alt 3 simulations.	high	The relative performance of each simulation in reducing the cutbacks is incorrectly shown in the "Reduction in Cutbacks Compared to ECB" column.	In Tables ES-6 and 6-11, please revise the "Reduction in Cutbacks Compared to ECB" column to show 55% for the FWO, 44% for Alt 1 45% for Alt 2, and 43% for Alt 3.	I believe the percentages are correct. For example, the FWO volume is 600 and the ECB is 1,335. So the Cutback Volume for the FWO is 45% of the ECB's. Maybe confusing since the FWO performs better than the alternatives.	Yes, the percentages are now correct due to the revision of the column name to "Cutbacks Compared to ECB".	
Stanley Ganthier	Permitting for environmental	FDEP	Main Report	ES-14		On Page ES-14, Lines 7-8 state that FWC and FDACS were the only agencies that agreed and responded to becoming a cooperating agency under NEPA for LOCAR. However, DEP did	medium		<ul> <li>On Page ES-14, please revise Line 7 to state tha FWC, FDACS and DEP have agreed to become</li> </ul>	t FDEP was added to the list.	Yes.	
	restoration projects, water quality, environmental engineering					responded to becoming a cooperating agency funds (Next) to Cocks, nowever, per un respond on 5-4/202 via a signed letter attached to an email sent to the Corps' Gretchen Ehlinger which stated that DEP accepted to become a cooperating agency for LOCAR.		are being identified in this report.	cooperating agencies for LOCAR. Please see the attached email for DEP's acceptance letter.	e e		
Stanley Ganthier	Permitting for environmental restoration projects, water quality, environmental engineering	FDEP	Main Report	ES-16	-	Lines 29-30 state that modeled results do not illustrate significant decreases in water supply cutback volumes over the PMC condition. The middle column of Table ES-6 actually shows that the FWO simulation has a smaller water supply cutback volume than the Recommended Plan or the other two alternatives.	high	Since the Recommended Plan and the other two alternatives include 200,000 at for d'additional storage, it is hard to understand how the FWO simulation yields the lowest water supply cutback volume.	cutback volumes shown in Table ES-6. If	The model results do indicate greater water supply cutback volumes. We have made several comments throughout requesting clarification on why. I added a comment here also to the ES above Table ES-6: We need input from modeling group so we can explain why the alternatives result in increased water supply cutbacks.	Agreed but incomplete. Please revise Lines 29-30 as suggested for a more accurate statement.	Text will be updated in Final EIS.  / Backcheck closed January 2024. Yes, the text in the Final FS is accurate.
Stanley Ganthier	Permitting for environmental restoration projects, water quality, environmental engineering	FDEP	Main Report	Page 2-7	Engineering	Table 2-4 does not show C-43 Basin Runoff as an inflow source to the Caloosahatchee Estuary.	high	Table 2-4 should show all of the inflow sources to the Caloosahatchee Estuary, and the C-43 Basin Runoff is significant.	Please add C-43 Basin Runoff as an inflow source in Table 2-4 and provide its volumetric contribution to total estuary flow for Water Yes 2022.		Incomplete. Please add runoff from the East Caloosahatchee Basin and the West Caloosahatchee Basin as inflow sources to the Caloosahatchee Estuary in Table 2-4.	Text will be updated in Final EIS.  / Backcheck closed January 2024. Yes, the revised Table 2-4 in the Final FS is correct.
Stanley Ganthier		FDEP	Main Report	Page 4-10		The Total HUs shown in Table 4-7 are incorrect, because the HUs for the Northern Estuaries are counted twice.	high	The Total HUs shown are incorrectly calculated.	Please sum the HUs for Lake Okeechobee and the Northern Estuaries to determine the Total HUs.	HU calcs were corrected.	Incomplete. The revised edition showed Table 4-7 had HU calculations corrected only for the ECB condition. Please ensure that Total HU calculations are also corrected for the FWO, Alt 1, Alt 2 and Alt 3 conditions.	These numbers have been revised for all alternatives. Thank you.  / Backcheck closed January 2024. Yes
Stanley Ganthier		FDEP	Main Report	Page 6-4		Line 2 on Page 6-4 mistakenly states that pump stations PS-1 and PS-2 are identified in Figure 6-1.	low	The text should be consistent with the figure.	Please either delete this reference to Figure 6-1 or revise Figure 6-1 to show pump stations PS-1 and PS-2.		Yes.	
Stanley Ganthier	Permitting for environmental restoration projects, water quality, environmental	FDEP	Annex C	C-3		The first paragraph in Section C.3.1.1 mistakenly refers to the sheetpile step weir located downstream of S-68 as S-65W (instead of S-68W).	low	The existing features should be accurately described in the text and identified on Figure C-2 - LOCAR Project Vicinity Map.	Please revise the text in Section C.3.1.1 to refer to this weir as S-68W and identify the location of S-68W on Figure C-2.		Yes.	
Stanley Ganthier	environmental restoration projects, water quality, environmental	FDEP	Annex C	C-16	Engineering	Bullet #6 of Section C.7.1.1 mistakenly refers to opening one or more gates of CU-2A (instead of CU-1A) when LOCAR releases water downstream of S-83.	low	The operations of the reservoir should be described using the correct identity of the proposed features.	Please revise Bullet #6 of Section C.7.1.1 by pepalacing "CU-2A" with "CU-1A".	This revision has been made.	Yes.	
Stanley Ganthier	engineering Permitting for environmental restoration projects, water quality, environmental engineering	FDEP	Appendix A	22/202		Section A.3.4 - Demolition and Disposal does not address the potential for agricultural buildings, pump stations and other structures to be contaminated which would require an assessment and perhaps remediation involving review and approval by DEP's Waste Cleanup Section.	high	The text does not acknowledge the potential for site contamination which would affect demolition and disposal.	Please add text to clarify how the results of Phase I/II environmental site assessments woul inform proper demolition and disposal.	Section A.3.4 has been revised to address this comment. d	Yes.	
Stephen Brown		SFWMD	SFWMD Recommendations	8	General/Other	Pump station Air and Waste regulatory concerns.	high	Clean Air Act and Clean Water Act.	Keep IMS Environmental informed regarding engine installation and fuel storage	Comment noted.	Yes.	
Mark Barton	Marine Ecology	SFWMD	1.4.3	8	Ecology	Line 1: This sentence undersells the significance of reduction of SAV beds in the estuary.	medium	Should emphasize the important role of seagrass as a keystone species	As keystone species that provide forage and nursery habitat for a variety of species, a reduction in the size and health of SAV beds affects the location, abundance, and species richness of all species in the estuary.	Updated as proposed.	Yes	
Mark Barton	Marine Ecology	SFWMD	4.2	14	Ecology	Line 5: This is well understood, there is no need for "would". It "will" cause accelerated sea	low	Language is passive	Use more assertive language.	Updated line 5 from "which would cause a continued or accelerated rise" to "which will cause a continued or accelerated rise"	Yes	
Mark Barton	Marine Ecology	SFWMD	4.2.1.2	15		level rise Line 6: "directly proportional" means something different than the context of this sentence implies. If the variable that impacts seagrass biomass is the variability in salinity, that should be stated directly.		directly proportional suggests a direct relationship (increase-increase, decrease- decrease)	use "strongly correlated to the variance in salinity"	Updated as proposed.	Yes	
Mark Barton	Marine Ecology	SFWMD	5.3.3.1	5		Line 29: "Biweekly" has multiple meanings. Should be defined clearly whether this means every 2 weeks or twice a week.	high			Revised per other comments throughout multiple sections; replaced "biweekly" with "14-day" as appropriate.	Yes	
Pete Kwiatkowski, P.G.	Hydrogeology/Water Supply		Executive Summary	ES-1	·	Line 22 refers to "Yellow Book".	low		Revise to formal name (i.e., Comprehensive Review Study (Restudy) USACE 1999	Revised to include formal name (Central and Southern Florida Project Comprehensive Review Study: Final Integrated Feasibility Report and Programmatic Environmental Impact Statement), Indicated that it is also known as the Yellow Book and then used Yellow Book throughout the rest of the document (per comment from USACE on EIS).		
Pete Kwiatkowski, P.G. Pete Kwiatkowski,	Hydrogeology/Water Supply Hydrogeology/Water		Executive Summary  Executive Summary	ES-3	General/Other General/Other	Line 6  Table ES-2. The subsection is referred to as "Benefits to Lake Okeechobee" but the percent	low			Added C-44 to ES-3 line 6, and throughout document, where appropriate.  Changed Table Caption to Lake O Stage Effects with the recommended plan instead of Benefits	Closed	
P.G.	Supply		- Summer y		San Survey States	Table 25-2. The Subsection is reteried to also Sentents out seen Evidence Out the pertent time below 11 feet and 10 feet is an increase with this project, which is a reduction in performance for the Minimum Flow and Minimum Level (MFL).			with the recommended plan instead of <b>Benefit</b>			

Lake Okeechobee Section 203 Government A		ugust 21 through Septemb	er 1, 2023		1	c: :f:					
Reviewer Name Experience	Reviewer Agency	Report Section	Page #	Discipline	Comment	Significance of Concern	Suggested action to concern concern			Backcheck	2nd Response / 2nd Backcheck
Pete Kwiatkowski, Hydrogeology/Water P.G. Supply		Executive Summary			Line 7. "Changes" in cutbacks	medium		tbacks corresponding The header was revised to state these are "Cutbacks Compared to ECB"	Closed		
Supply							lo : We falces in rable 25				
Pete Kwiatkowski, Hydrogeology/Water	SFWMD	Executive Summary	ES-10	General/Other	Line 18. A bit of a stretch to say that increasing storage in LOCAR will counteract sea-level rise in the aquifer this far from the coast without any technical analysis to support this	medium	Delete phrase	Deleted "against possible sea level rise and minor decreases in rainfall" on ES-10, line 18, and in Section 6.2.3, page 6-2	0, line Closed		
Suppry					claim.						
Pete Kwiatkowski, Hydrogeology/Water	SFWMD	Executive Summary	ES-13	General/Other	Lines 20 and 22. How can ongoing planning focus on using public lands when the LOCAR	low		Deleted "Ongoing LOCAR planning focuses on the use of public lands." in ES.8 on page ES-13; in ES.11 on page ES-15; and	in Closed		
P.G. Supply					project footprint is privately held?			Section 6.8.8 on page 6-48.			
Pete Kwiatkowski, Hydrogeology/Water	SFWMD	Executive Summary	ES-16	General/Other	Lines 29 to 31. I think it's a bit disingenuous to say "modeled results do not illustrate	medium		Addressed with following revised text: It would be expected that water would be released from the LOCAR reservoir to n			
P.G. Supply					significant decreases in water supply cutback volumes over the FWO condition" when Table ES-6 shows INCREASED cutback volumes compared to the FWO. Is it because ECB is using			demands, and modeled results illustrate the Recommended Plan reduces the severity and frequency of water shortages reduces the volume of water shortage cutbacks when compared to the future without and existing base condition. This a	nd other		
					LORS-08 while the FWO issuing LOSOM? Please add text to better explain this.			future CERP increments that provide additional storage would increase water made available in the regional system for of water-related needs.	ther		
Pete Kwiatkowski, Hydrogeology/Water P.G. Supply	SFWMD	Executive Summary	ES-16	Modeling	Line 31. Conceptually, it would be expected that LOCAR would provide an opportunity to help meet water demands. What is it about the modeling assumptions that is preventing	medium		Addressed by revising text as follows: With implementation of the Recommended Plan, sources of water to meet agricul urban demand in LOSA would continue to be met by their current sources, primarily Lake Okeechobee. Sources of water			
					this from happening in the simulations?			STOF and MTIF are influenced by the regional water management system (i.e., C&SF Project, including Lake Okeechobee sources would not be negatively affected by the Project. Water sources for fish and wildlife located in Lake Okeechobee	; these		
								Northern Estuaries would also not be diminished.	and the		
Pete Kwiatkowski, Hydrogeology/Water P.G. Supply		Introduction	1-1	General/Other	Lines 29 to 37. No mention of C-44 Reservoir?	low		Added C-44 reservoir to the subject paragraph on page 1-1.	Closed		
Pete Kwiatkowski, Hydrogeology/Water P.G. Supply	SFWMD	Section 2	2-13	General/Other	Future Without Conditions paragraph. Regarding the sentence, "In the future" please add that "and projects such as the EAA Reservoir, LOCAR, and the ASR component of LOWRP are			Addressed: Added to table	Closed		
					expected to provide additional storage to help return the Lake O MFL to prevention status".						
Pete Kwiatkowski, Hydrogeology/Water	SEWMD	Section 4	4-2	Modeling	Table 4-1. It is not intuitive that the additional storage from LOCAR would result in	high		lo_extreme_hi_lo shows the LOCAR storage reservoir has an increase in stages below 10 ft when compared to FWOL. Th	reason Closed		
P.G. Supply	SEWIND	Section 4	4-2	wodening	INCREASED time that Lake O is below 10 and 11 feet. What is it about the modeling	iligii		for the difference is caused by LOK operations – LCR alternatives use a LOSOM like regulation schedule and FWO uses a l	ORS08		
					assumptions that is causing this?			regulation schedule. In lok_dai_stgdur, FWOL has higher LOK stages during drier times (e.g. the right side of the graphic) by LORSO8 operations. For the LOCAR reservoir alts, the LOSOM schedule lets LOK get lower. Here's why:	– caused		
								LORSO8 (FWOL). LOK regulatory releases [to the south] are made when the Lake is in or above the baseflow zone of the	LORS08		
								schedule.  LOSOM schedule (ECB/LCR Alts). LOK regulatory releases [to the south] are made when the Lake is in or above the water			
								management band – meaning, releases can be made at lower LOK water levels.	snortage		
Pete Kwiatkowski, Hydrogeology/Water	SFWMD	Section 4	4-5	General/Other	Page 4-5, 1st paragraph. Suggest adding some language that Lake O is the back-up water	medium		Updated first paragraph to include: Additionally, Lake Okeechobee is the back-up water supply to approximately 6 millio	n people Closed		
P.G. Supply					supply to the 6 million people in the Lower East Coast Service Area (LECSA).			in the Lower East Coast Service Area.			
Pete Kwiatkowski, Hydrogeology/Water	SEWMD	Section 4	4-5	General/Other	Line 21. Delete reference to "supply-side management" and replace with "water shortage	medium		This is on Line 22 now. Replaced "supply-side" with water shortage	Closed		
P.G. Supply Pete Kwiatkowski, Hydrogeology/Water		Section 4	4-5		management".  Line 15 discusses RECOVER Water Supply Performance Measure WS-1 regarding Frequency		Add text describing the "d	emand not met" water Inserted chart "LOSA Demand Cutback Volumes" from Modeling>Provisional_Alts_23May2023 and a comment requesting	g to Closed		
P.G. Supply	55	Section 4		deneral, other	and Severity of Water Restrictions for LOSA. Line 23 discusses a DIFFERENT water supply		supply pm and the associa	ted graphic if you are move to end of this section, since volume is a different performance measure than what was being discussed (RECOVER			
					performance measure (i.e Demand not met) that has not yet been introduced or discussed		going to present that infor	cutback volumes) than the FWO and ECB for all 8 years of water shortages. Revised text to clarify discussion regarding re			
								Table 4-5. However, need input from modelers to explain why the project increases cutback volumes over the FWO.			
Pete Kwiatkowski, Hydrogeology/Water	SFWMD	Section 4	4-5	General/Other	Lines 24 and 25. So, demand not met is improved in 2 out of 8 years, which means it's worse	e medium		Correct, except it's 3 of 8 years. I revised the text and added comment requesting explanation for why it's not improved	n other Closed		
P.G. Supply		Section 4	4-5		in the other 6 out of 8 years?	medium		years.	Closed		
Pete Kwiatkowski, Hydrogeology/Water P.G. Supply	SI WIND	Section 4	-5	General/Other	Lines 25 and 26 and Table 4-5. To be fair, a sentence or two should be added that, compared to the FWO, cutback volumes have INCREASED, the frequency score increased	euiuiii		See notes above and comments requesting input from modeling	Closed		
					from 9 to 10, the severity score increased from 16 to 18, and the number of water years with at least one cutback increased from 9 to 10 per Table 4-5 and those facts need to be						
					explained and acknowledged.						
Pete Kwiatkowski, Hydrogeology/Water	SFWMD	Section 4	4-5	General/Other	Line 32. Since ECB is based on LORS-08, and the Savings Clause refers to conditions present	medium		Added the following: "The ECB can be used as a baseline performance in the Savings Clause analysis since LORS-08 is con	sidered a Closed		
P.G. Supply					at the time of CERP approval (with the schedule at that time being WSE), it is not intuitive that ECB is the appropriate scenario to conduct Savings Clause. Suggest adding a sentence			non-CERP intervening project, as discussed further in Annex B."			
					to explain that LORS-08 is a non-CERP intervening project and that's why ECB can be used as the baseline performance in the Savings Clause analysis. It's included in Annex B, Page B.1-3,						
					lines 29 to 33.						
	000111115										
Pete Kwiatkowski, Hydrogeology/Water P.G. Supply	SFWMD	Section 4	4-17	Modeling	Lines 11 and 12. Not sure what you mean by "However, the benefits are not easily illustrated in the modeled output because the water stored in LOCAR would be used to	medium		Added a comment to document to include further explanation of why model results don't show improvement over FWO	Closed		
					meet demands." The benefits to water supply would be directly illustrated with water supply PMs that show decreased water shortage cutbacks and decreased demands not met.						
					The problem is that compared to the FWO, LOCAR seems to provide slightly worse performance. One possibility is that the water routing logic that's in the model is prioritizing						
					performance. One possibility is that the water routing logic that's in the model is prioritizing water deliveries elsewhere over water supply?	1					
1	•	•			•		l	<u> </u>			

Lake Okeechobee Section 203 Government A		ugust 21 through Septemb	ber 1, 2023			Cignificance	Cuggosta d astinu to suscept for the			
Reviewer Name Experience	Reviewer Agency	Report Section	Page #	Discipline	Comment	Significance of Concern	Suggested action to remedy /resol  Basis of Concern concern	ve Response	Backcheck	2nd Response / 2nd Backcheck
Pete Kwiatkowski, Hydrogeology/Water P.G. Supply	SFWMD	Section 4	4-17	General/Other	Lines 13 to 15. If it is a stated objective of LOCAR to improve water supply performance, and the PMs show slight increases in cutback volumes and water shortage severity scores compared to the FWO, how can you claim that the TSP met its objectives?	medium		Addressed: We updated the MDR report, Annex B Parts 1 and 2, and Annex A with new model runs that show the recommended of plan increases water supply compared to FWO and ECB. This section needs to be updated to at least reference the location of this information: As described in the MDR report, the Future Without Project condition (FWO) assumes a JORS08-based schedule consistent with the current draft project operating manual for the EAA Reservoir. Recent project planning efforts have identified the IOSOM schedule as the successor to IORS08 and it is expected that future implementations of Lake Okechobe regulation schedules will not return to LORS08-like protocols, but rather would continue to evolve the LOSOM-like operational mindset. To this end, a comparison set was developed to illustrate how the addition of the selected plan (LCR1) storage features would help to improve a system using consistent LOSOM-like protocols. As described in the MDR report, the Future Without Project condition (FWOI) assumes a LORS08-based schedule consistent with the current draft project operating manual for the EAA Reservoir. Recent project planning efforts have identified the LOSOM schedule as the successor to LORS08 and it is expected that future implementations of Lake Okeechobee regulation schedules will not return to LORS08-like protocols, but rather would continue to evolve the LOSOM-like operational mindset. To this end, a comparison set was developed to illustrate how the addition of the selected plan (LCR1) storage features would help to improve a system using consistent LOSOM-like protocols. While the ECB23L and LCR1 created a more consistent LOSOM-like protocols. While the ECB23L and LCR1 created a more consistent LORSOM-like protocols. While the ECB23L and LCR1 created a more consistent Loke operational regime across the scenarios, thereby better illustrating the effects of LOCAR storage addition to the system. Due to the more inturitive nature of these comparisons and their better adherence to the latest operational	Closed	
Pete Kwiatkowski, Hydrogeology/Water P.G. Supply	SFWMD	Section 5	5-17		Table 5-7 Indicates seepage from LOCAR would recharge the SAS, which is true. But we are designing a seepage collection system to put seepage back into the reservoir. Therefore, the recharge benefits to the SAS are from the unrecovered portion of the seepage. State that.			Revised to specify unrecovered seepage provides recharge for all 3 scenarios in the table.	Closed	
Pete Kwiatkowski, Hydrogeology/Water P.G. Supply	SFWMD	Section 5	5-20		Lines 2 to 4. I don't think you can say effects to water supply from the TSP are negligible.  There may be an improvement in water availability per Table 5-10, but economic harm occurs during water shortages and the modeling indicates increased water shortage frequency; and coverity.	high		Revised to strike "Negligible effects to water supply would be expected from Alternative 1 (2 and 3 also)." This section does go on C to say that water shortage frequencies and durations would occur more frequently influenced by the timing and routing. But, 1 don't understand how/why.	Closed	
Pete Kwiatkowski, P.G. Hydrogeology/Water Supply	SFWMD	Section 6	6-6	General/Other	frequency and severity.  Lines 8 and 9. "LOCAR implementation may still require further lake schedule revisions to optimize system-wide performance and ensure compliance with Savings Clause requirements". I think that the report would be improved if this statement was added to the Executive Summary and elsewhere to better justify moving forward with the project when, as noted above, the simulation results may not support the conclusion that the project has met its stated objective of improving water supply performance.			The discussion of the water supply savings clause has been updated.	Closed	
Pete Kwiatkowski, Hydrogeology/Water P.G. Supply	SFWMD	Section 6	6-19		Line 24. It is a bit disingenuous to claim that water supply would benefit from the Lake stage being in the ecologically preferred band. It would benefit if the Lake stage was ABOVE the band as well.	low		Revised as follows: "Water supply benefits would come as a direct result of the additional storage provided by the reservoir.  LOCAR would provide the ability to store water when lake levels rise above those desirable for lake ecology, enabling the lake to remain within the ecologically preferred band. Water stored would be recovered during dry periods to assist in keeping lake levels within the ecologically preferred band, which is above the water supply cutback trigger levels."	Closed	
Pete Kwiatkowski, P.G. Hydrogeology/Water Supply	SFWMD	Section 6	6-20		Line 1. It is a bit disingenuous to claim that water supply cutbacks would be expected because of the timing of returning flows from LOCAR to the Lake. Why? If there's water in LOCAR and the Lake is getting low, release it and make it available for water supply to minimize cutbacks. Page 6-47, Lines 11 and 12, specifically states." Lit would be expected that water would be released from the LOCAR reservoir to meet LOSA demands."	medium		As stated above, we need additional information from the modelers to explain the cause of the reduced water supplies. Comment of placed in document	Closed	
Pete Kwiatkowski, P.G. Hydrogeology/Water Supply	SFWMD	Section 6	6-43	General/Other	Lines 1-4. Since ECB is based on LORS-08, and the Savings Clause refers to conditions present at the time of CERP approval (with the schedule at that time being WSE), it is not intuitive that ECB is the appropriate scenario to conduct Savings Clause-Suggest adding a sentence to explain that LORS-08 is a non-CERP intervening project and that's why ECB can be used as the baseline performance in the Savings Clause analysis. It's included in Annex B, Page 8.1-3, lines 29 to 33.			This can be addressed with the information in my comment on Row 42 above. This section was updated to refer to this new model information.	Closed	
Pete Kwiatkowski, Hydrogeology/Water P.G. Supply	SFWMD	Section 6	6-47		Lines 10 to 12. I think it's a bit disingenuous to say "modeled results do not illustrate significant decreases in water supply cutback volumes over the FWO condition" when Table E5-6 shows INCREASED cutback volumes compared to the FWO.	medium		Revised: "Though modeled results do illustrate increases in water supply cutback volumes over the FWO condition, it would be expected that water would be released from the LOCAR reservoir to meet LOSA demands."	Closed	
Pete Kwiatkowski, Hydrogeology/Water P.G. Supply	SFWMD	Section 6	6-49	General/Other	Lines 23 and 24. Wait, we're going to update LOSOM when LOCAR is authorized?	low		Operations would be expected to be updated with the implementation of LOCAR.	Closed	
Pete Kwiatkowski, Hydrogeology/Water P.G. Supply	SFWMD	Annex B	B.1-11		Line 19 - 22. "Regarding the sentence, "The volume of demand not met for the existing legal users in LOSA during the 8 years with the largest water shortage cutbacks is improved when comparing the Recommended Plan to the FWO condition, in 2 out of 8 years." But that means it's not improved in 6 out of 8 years. That's not a compelling argument for the Recommended Plan.			Added following comment to document: with this revised text from Section 4? RECOVER's performance measure for water supply in IO.5A (WE-1) quantifies the frequency and severity of water restrictions over the period of record (Table 8.1-6). Cutbacks are reduced by the three alternatives compared to the ECB condition. For example, a simulated cutback total of 1,335,000 ac-ft in the ECB condition is reduced to 734,000 ac-ft by Alternative 2, while the severity score is decreased from 31 to 17. Similar results were simulated for the other alternatives can therefore, the water supply improvements for the alternatives compared to the ECB condition, as quantified in RECOVER WF-1, satisfy Savings Clause requirements. The ECB can be used as a baseline performance the Savings Clause analysis since LOSN-50 is considered a non-CERP intervening project, as discussed further in Anance 8. The	Closed	
Pete Kwiatkowski, Hydrogeology/Water P.G. Supply	SFWMD	Annex B	B.1-11		Line 24 - 26. "Regarding the sentence, "The severity, duration, and magnitude of water supply shortages (i.e., cutbacks) for existing legal users decrease with the Project when comparing to ECB, which includes LOSOM operations." I thought we just justified using ECB for Savings Clause analysis because it includes LOBS-08 as the intervening non-CERP project. Where did reference to LOSOM operations come from?			severify, duration, and magnitude of water supply shortages (i.e., cutbacks) for existing legal users decrease with the Project when comparing alternatives to the ECB, which include LOSOM (LORS-08?) operations. However, the alternatives do not perform better than the PWO due to ? (Need explanation from modelers).	Closed	
Pete Kwiatkowski, Hydrogeology/Water P.G. Supply	SFWMD	Annex B	B.1-12		Line 6 - 8. Regarding the sentence, "For 2 of the 8 years in the period of simulation with the largest water supply shortages in LOSA, cutback volumes are reduced, in aggregate, by the three proposed alternatives compared to the FWO (Figure B.1-2). According to this figure, the Recommended Plan is better than the FWO in 1973-1974 and 2011, but WORSE in 1981- 1982, 2001, and 2007-2008. That's not a compelling argument for the Recommended Plan.			Revised to compare alternatives to ECB and/or explain why cutback volumes are increased for most water shortage years. Input from modelers.	Closed	
Pete Kwiatkowski, Hydrogeology/Water	SFWMD	Annex B	B.1-13	General/Other	Figure B.1-3 shows an increase from 6 to 8% demand not met for the Recommended Plan compared to the FWO, which was not discussed in the text.	medium		Addressed with revised analysis for FWO C	Closed	
Pete Kwiatkowski, P.G. Supply	SFWMD	Annex B	B.1-13	General/Other	Lines 9 - 10. Regarding the sentence, "The three alternatives reduce the percentage of demands not met in LOSA and do not significantly change the percentage of demands not met in the EAA (Figure B.1-3)." Figure B.1-3 shows an increase from 6 to 8% demand not met in the EAA for the Recommended Plan compared to the FWO	medium		Added comment: Need to revise this sentence and an explanation for increase in demands not met in the EAA.	Closed	
Pete Kwiatkowski, Hydrogeology/Water P.G. Supply	SFWMD	Annex B	B.1-24	General/Other	Lines 24 to 35. I might have missed it, but this is the first time I've seen the Lake O MFL mentioned. This paragraph merely summarizes the Restricted Allocation Area. There is no analysis of the effects of the Recommended Plan on the Lake O MFL.	medium		Addressed in Row 60 below	Closed	
Pete Kwiatkowski, Hydrogeology/Water P.G. Supply	SFWMD	Annex B	B.3-3		It's a bit disingenuous to correctly point out that cutback volumes, frequency, and severity scores are all reduced in the Recommended Plan compared to ECB, but then not even mention that it's WORSE compared to the FWO, which is plainly shown in Table 8.3-2 and	medium		Addressed with revised analysis for FWO	Closed	
Pete Kwiatkowski, Hydrogeology/Water	SFWMD	Annex B	B.3-8		Figure B.3-1. Figure B.3-2 shows an increase from 6 to 8% demand not met for the Recommended Plan	medium		Added comment to document: The increase in demands not met for the EAA was not discussed in text. Please explain what is	Closed	
P.G. Supply Pete Kwiatkowski, Hydrogeology/Water	SFWMD	Annex B	B.1-13	General/Other	compared to the FWO, which was not discussed in the text. Lines 18 - 19. Regarding the sentence, "The Recommended Plan reduces the percentage of	medium		happening here and why it is not a problem.  Added comment to document requesting to revise this with explanation for why there is a 2% increase in demands not met for	Closed	
P.G. Supply					demands not met in LOSA and do not significantly change the percentage of demands not met in the EAA (Figure B.3-2)." Figure B.3-2 shows an increase from 6 to 8% demand not met in the EAA for the Recommended Plan compared to the FWO			the EAA.		
Pete Kwiatkowski, Hydrogeology/Water P.G. Supply	J-T-YVMD	Annex B, Part 2			I might have missed it, but this State Compliance annex is where I expected an analysis of the alternatives and Recommended Plan regarding the Lake O MFL would be presented, but I did not see it.			Addressed: Discussed in section 0.4.2: Lake Okeechobee Service Area—Restricted Allocation Area  Lake Okeechobee is an MFL waterbody. MFLs are the minimum flow or minimum water level at which further withdrawals would be significantly degrading to the water resources or ecology of the area. The 2008 LORS analysis revealed that the anticipated lower lake stages would turn Lake Okeechobee into an MFL waterbody in recovery. As part of the recovery strategy while 2008 LORS is in effect, the SFWMD adopted RAR criteria for LOSA. The criteria limit users' withdrawals to their base condition water use. Applicants are not authorized to use additional volumes from Lake Okeechobee waterbodies unless they identify one of the specified sources listed in the rule.  The LOSA RAA includes the waters of Lake Okeechobee, including integrated conveyance systems that are hydraulically connected to and receive water from Lake Okeechobee, such as the C-43 Canal, the C-44 Canal, and secondary canal systems that receive Lake Okeechobee water for water supply purposes via gravity flow or by pump.  LOCAR was evaluated for impacts to water supply and water supply performance in the Recommended Plan is improved slightly over the ECB and FWO condition, while demand met shifts from Lake Okeechobee to the reservoir for some existing legal users such as the STOF.	losed	

Lake Okeechobee S		gency Review August 21 through Septen	nber 1, 2023			6' '6'	
Reviewer Nam	Area(s) of e Experience	Reviewer Agency Report Section	n Page#	Discipline	Comment	Significance of Concern	Suggested action to remedy /resolve Basis of Concern Concern Response Backcheck 2nd Response / 2nd Backcheck
Pete Kwiatkowski, P.G.		SFWMD Annex B	B.3-5		Line 24-26 indicates that the UFA is the main groundwater supply source in the Lower Kissimmee Basin, while Page B.3-6, Line 4 indicates that drinking water supply is obtained	low	Added "and Lake Okeechobee" to Line 4, since the City of Okeechobee relies entirely on lake water. Also added to Line 24,25, "used primarily for irrigation and freeze protection."
Pete Kwiatkowski, P.G.	Hydrogeology/Water Supply	SFWMD Annex B	B.6-4		mostly from the surficial aguifer. Please clarify these two points. Lines 19-20. Regarding the sentence, "Based on the analysis, the water supply level of service for existing legal users in LOSA is improved over the ECB (refer to Annex B, Section B.2-3 and Section B.3 of the FS). Again, no mention that water supply performance is reduced by the Recommended Plan compare to the FWO.	medium	Addressed with revised text to include FWO Closed
Lori Miller	Meteorology, Climate, Climate Change, Hydrology, Water Quality, Aquatic Ecology	USFWS - Refuges ES.1	PDF 3		reduced by the Recommended Plan Compare to the FWU.  Any type of water treatment for the reservoir and inflows? If not included, the reservoir will likely end up like Lake Q with heavy nutrients due to the location in a high density area of agriculture, ranching, and dairy. The Lake and the reservoir could end up swapping poor WQ water without treatment somewhere in the middle. I know this could limit operational flexibility, but it could also solve a huge problem of HABs and WQ in general in the near future.	high	Include an STA/FEB in the project. This should be automate in plan formulation with any major project these days. Perhaps also include diversion tactics for times of high water like during tropical cyclones where water treatment is just not possible due to possible due to high water "emergency". However, during more quiet times water could be treated.  STAs and FEBs are not a feature under consideration for this project. Additionally, Water Quality is not an objective of this project. FEB and STAs north of Lake Okeechobee are being considered under a different program.  Closed  Closed  Closed  Closed
Lori Miller	Meteorology, Climate, Climate Change, Hydrology, Water Quality, Aquatic Ecology	USFWS - Refuges Es.4	PDF 4		An objective of LOCAR should include water treatment to some degree even if it is labeled "do no harm" to existing conditions. Objective 2 mentions "freshwater" from Lake O for the setuaries. But we all know that this "freshwater" is usually unwelcomed by interests in the estuaries due to poor WQ. I do understand that the C-43 and C-44 is expected to help with some of the WQ issues and storage. But we can not stop there.	high	Include an STA/FEB in the project. This should be automate in plan formulation with any major project. Here days, Perhaps also include diversion tactics for times of high water like during tropical cyclones where water treatment is just not possible due to high water water readen.  STAS and FEBS are not a feature under consideration for this project. Additionally, Water Quality is not an objective of this project. FEB and STAS north of Lake Okeechobee are being considered under a different program.  STAS and FEBS are not a feature under consideration for this project. Additionally, Water Quality is not an objective of this project. FEB and STAS north of Lake Okeechobee are being considered under a different program.  STAS and FEBS are not a feature under consideration for this project. Additionally, Water Quality is not an objective of this project. Additionally, Water Quality is not an objective of this project. Additionally, Water Quality is not an objective of this project. Additionally, Water Quality is not an objective of this project. Additionally, Water Quality is not an objective of this project. Additionally, Water Quality is not an objective of this project. Additionally, Water Quality is not an objective of this project. Additionally, Water Quality is not an objective of this project. Additionally, Water Quality is not an objective of this project. Additionally, Water Quality is not an objective of this project. Additionally, Water Quality is not an objective of this project. Additionally, Water Quality is not an objective of this project. Additionally, Water Quality is not an objective of this project. Additionally, Water Quality is not an objective of this project. Additionally, Water Quality is not an objective of this project. Additionally, Water Quality is not an objective of this project. Additionally, Water Quality is not an objective of this project. Additionally, Water Quality is not an objective of this project. Additionally, Water Quality is not an objective of this project. Additionally,
Lori Miller	Meteorology, Climate, Climate Change,	USFWS - Refuges ES.6	PDF 5	Ecology	With a depth of 18 ft. and levees of 33 ft. in elevation, there will be many times that the water level will be much lower within the reservoir. To avoid the controversy of 10-Mile		In 2008 there was controversy regarding the entrapment of land animals including animals, including turtles and snakes.  The reservoir design includes an approximately 4 foot wave wall at the crown of the embankment. The wave wall is designed to the entrapment of land animals including untiles and snakes.  The reservoir design includes an approximately 4 foot wave wall at the crown of the embankment. The wave wall is designed to consider the entrapment of land animals including untiles and snakes.  The reservoir design includes an approximately 4 foot wave wall at the crown of the embankment. The wave wall is designed to consider the entrapment of land animals including untiles and snakes.  The reservoir design includes an approximately 4 foot wave wall at the crown of the embankment. The wave wall is designed to consider the entrapment of land animals including untiles and snakes.
	Hydrology, Water Quality, Aquatic Ecology				Creek in Ft. Pierce in 2008, I recommend that wildlife entrapment be avoided by designing escape strategies along several places within the internal levee		turtles in the 10-Mile Creek project in Fort Pierce in 2008 and 2009. Eventually, the Cops (I Delieve) designed steps with varying materials to allow the animals a way out of the reservoir.
Lori Miller	Meteorology, Climate, Climate Change, Hydrology, Water Quality, Aquatic Ecology	USFWS - Refuges ES. 6.3	PDF 9	Modeling	'Across all alternatives, low flows (i.e., St. Lucie River and Estuary [SLE] biweekly flows of less than 150 cfs, and Coloosahatchee River and Estuary [CRE] biweekly flows of less than 750 cfs) perform worse than the ECB23L and the FWO, due to Loke Operations decisions."	medium	Are improved low flows of concern to set up weekly or bi-weekly water management calls to discuss with estuary interests it (so, an water management coordination on say a weekly basis improve operations decisions?  Set up weekly or bi-weekly water management calls to discuss with estuary interests (much like the lake O PSC calls)  We have weekly calls between Corps/District water managers and scientists as well as DEP, NPS, and DOH to discuss all aspects of closed  calls to discuss with estuary interests (much like the lake O PSC calls)  We have weekly calls between Corps/District water managers and scientists as well as DEP, NPS, and DOH to discuss all aspects of closed  calls to discuss with estuary interests (much like the lake O PSC calls)  basis improve operations decisions?  Closed  Closed
Lori Miller	Meteorology, Climate, Climate Change, Hydrology, Water Quality, Aquatic Ecology	USFWS - Refuges ES 6.5	PDF 12	Water Quality	"Ancillary water quality improvements may result from implementation of the Recommended Plan."	low	If the reservoir provides 2.3.2.8% higher phosphorus to the Lake O system, then the phosphorus to the Lake O system, then the statement that "WCI improvements may result" is incorrect. But any type of canal connection with the reservoir has the high potential of worsening WCI for both the reservoir has the Secretion and Lake O.
Lori Miller		USFWS - Refuges ES 6.5	PDF 12		I totally agree that the reservoir will provide water resiliency to the C&SF system for the	low	No response warranted. Closed Closed
	Climate Change, Hydrology, Water Quality, Aquatic				changing climate.		
Lori Miller	Ecology  Meteorology, Climate, Climate Change, Hydrology, Water Quality, Aquatic Ecology	USFWS - Refuges ES 6.6	PDF 12		Please make sure that operation manuals of the reservoir are flexible with changes coming with new projects such as LOSOM. And what I mean by flexible is to make sure that changes can easily be made in operation manuals etc. without having to treat changes as a full blown new project that would slow the changes implementation.		Historically, making changes to operation manuals, such as ERTP to CDP and LORSOs to LOSOM take years and sometimes "weekers and sometimes" because in the company of the c
Lori Miller	Meteorology, Climate, Climate Change,	USFWS - Refuges 1.2	PDF 21	Water Quality	"BMAPs provide milestones and management measures necessary to meet the TMDL within a measured period. State water quality programs like BMAPs can be used to meet the	high	Although "Volunteer" programs such as BMPs are very helpful to the overall WQ in like BMPs and point sources. There has to be considered under a different program.  Thank you for your comment. Water Quality is not an objective of this project. FEB and STAs north of Lake Okeechobee are being considered under a different program.
	Hydrology, Water Quality, Aquatic Ecology				intent of water quality improvements originally proposed by CERP Component A. As a result, water quality features are no longer within the Project scope."		any given area, they should be regulated to a certain degree. Those choosing not to consequences for those point sources, whether to a certain degree. Those choosing not to contribute to poor VVQ with no consequences. At this stage of Florida's environment, I do not feel these are adequate at this time. Helpful, yes. Adequate, no.
Lori Miller	Meteorology, Climate, Climate Change, Hydrology, Water Quality, Aquatic Ecology	USFWS - Refuges 5.11	PDF 111		Table 5.8 says "Ancillary water quality benefits would be expected from the alternative from the retention of watershed runoff," in the near term this may be true. However, as the load increase in the surrounding canals and the reservoir itself, WQ will decline leading to higher loads in Lake O over time.	high	Same as ES 6.5  Same as ES 6.5  Thank you for your comment. Water Quality is not an objective of this project. FEB and STAs north of Lake Okeechobee are being considered under a different program.  Closed
Lori Miller	Meteorology, Climate, Climate Change, Hydrology, Water Quality, Aquatic Ecology	USFWS - Refuges 5.17.1	PDF 115	Water Quality	"Changes in water surface elevation and flows would be expected to improve water quality, clarity, and improvements in SAV and emergent aquatic vegetation." How?	low	How? Clarify with more language as to how and why changes in surface water levels improve WQ. Zach changed the sentence to this - Moderating water levels and flows would be expected to improve growing conditions for SAV closed and emergent aquatic vegetation, which can themselves have positive effects on water quality and clarity.
Lori Miller	Meteorology, Climate, Climate Change, Hydrology, Water Quality, Aquatic	USFWS - Refuges 6.2.3	PDF 140	Water Quality	"Ancillary water quality improvements may result from implementation of the Recommended Plan."	high	Same as ES 6.5 Same as ES 6.5 Thank you for your comment. Water Quality is not an objective of this project. Closed
Lori Miller	Ecology Meteorology, Climate, Climate Change, Hydrology, Water Quality, Aquatic Ecology	USFWS - Refuges 6.3.3	PDF 148		Under Cumulative Effects, "While anthropogenic effects on water quality are unlikely to be eliminated, water quality would be expected to slowly improve over existing and recent past conditions. During detailed planning and design, the Corps and South Floridd Water Management District (SFWMD) are committed to ensuring that the Project implementation would not result in water quality degradation." How will the Corps/SFWMD ensure WQ degradation? Is this covered in the Adaptive Management Plan. If not, I recommend being more specific on the next steps should WQ start degrading.		Include an STA/FEB in the project. This should with heavy nutrients due to the location in a high density area of agriculture, pranching, and daily. The Lake and the reservoir could end up syapping poor WG during tropical cyclores where water treatment of provided and up syapping poor WG during tropical cyclores where water treatment of provided as the project and is complained. I know this could limit operational flexibility, but it could also solve a huge problem of HABs and WQ in general in the near future.  Monitoring will be conducted to evaluate LOCAR's performance with regard to restoration goals and regulatory compliance. The monitoring stations described in the WQ monitoring plan (Annex D) are referenced to satisfy requirements of LOCAR and requirements of LOCAR and diversion tactics for times of high water like during tropical cyclores where water treatment of fissued or pending Crops 404 permits and/or State of Florida 373.1502 Comprehensive beverglades. Restoration Plan Regulation Act permits for Start Up and Operational Phase Monitoring. That plan provides a preliminary outline for equirements of Isosued or pending Crops 404 permits and/or State of Florida 373.1502 Comprehensive verglades. Restoration Plan Regulation Act permits of Start Up and Operational Phase Monitoring. That plan provides a preliminary outline for authority of surface water equality and downstream of the Project Area. The goal of surface water quality standards. Surface water quality standards. Surface water quality standards. Surface water quality standards. Surface water quality standards are with a plicable sets water quality criteria are defined in the Florida 373.1502 of Surface water quality standards. Surface water quality criteria are defined in the Florida 374.1502 of Surface water quality standards. Surface water quality standards. Surface water quality standards sets water quality criteria area defined in the Florida 374.1502 of Surface water quality standards. Surface water quality standards are water quality standa

Lake Okeechobee	Section 203 Government A	gency Review August 21 through Septem	ber 1, 2023			Significance		Suggested action to remedy /resolve				
Reviewer Nam	e Experience	Agency Report Section	Page #	Discipline	Comment	of Concern	Basis of Concern	concern	Response		Backcheck	2nd Response / 2nd Backcheck
Lori Miller	Meteorology, Climate, Climate Change, Hydrology, Water Quality, Aquatic Ecology	USFWS - Refuges Annex H	PDF 5		It is unclear in the introduction who wrote this assessment. It appears to be the Corps from LOWRP after further reading. This should be clearly stated at the beginning of the appendix.	low	Confusion for reader.	Clearly state if the appendix is a product of the Corps or SFWMD.	This report was prepared by USACE with input and review by SPWMD. It was originally prepared for the LOWRP, but since it is t same study area, the assessment can be utilized for LOCAR as well.	ne Closed		
Lori Miller	Meteorology, Climate, Climate Change, Hydrology, Water Quality, Aquatic	USFWS - Refuges H.4.2	PDF 15		It is unclear why NOAA SLR rates are being used from 2006 to calculate current rate of rise. I understand the assessment is from the work on LOWRP. But, NOAA updated their science in 2017 and 2022. See Table H-6.			Recommend using the latest science and to update the data being used for the reservoir project.	No additional analyses are to be performed at this time.	Closed		
Lori Miller	Ecology  Meteorology, Climate, Climate Change, Hydrology, Water Quality, Aquatic	USFWS - Refuges H.4.2.1	PDF 16		It is unclear why NOAA SLR rates are being used from 2006 to calculate current rate of rise. I understand the assessment is from the work on LOWRP. But, NOAA updated their science in 2017 and 2022. See Table H-6.			Recommend using the latest science and to update the data being used for the reservoir project.	No additional analyses are to be performed at this time.	Closed		
Lori Miller	Ecology Meteorology, Climate, Climate Change, Hydrology, Water Quality, Aquatic Ecology	USFWS - Refuges H.4.2.2	PDF 16		It is unclear why NOAA SLR rates are being used from 2006 to calculate current rate of rise. I understand the assessment is from the work on LOWRP. But, NOAA updated their science in 2017 and 2022. See Table H-6.	medium		Recommend using the latest science and to update the data being used for the reservoir project.	No additional analyses are to be performed at this time.	Closed		
Lori Miller	Meteorology, Climate, Climate Change, Hydrology, Water Quality, Aquatic Ecology	USFWS - Refuges H.4.3	PDF 17		The following statement is not accurate. "as the majority of the coastline is built out and protected by seawalls and other hardened structures." The barrier island protecting the northern estuary on the St. Lucie side does not have a majority of seawalls, etc. As a matter of fact upon analyzing aerial photography, much of the island is vegetation. Some of the island is very thin and will likely become inlets over time due to SLR and storm surges. So this assumption of the estuary is "built out" and protected is not justified or even accurate. The same conditions exist to some degree on the Caloosahatchee side as well.	medium	Inaccuracy.	Recommend deleting and updating this language. Either do a spatial analysis to determine the percentage of "build out with sea walls", or delete the language and not use this as an assumption.	The climate analysis was originally performed for LOWRP and will not be updated for LOCAR since it is the same study area although they are separable projects.	Closed		
Lori Miller	Meteorology, Climate, Climate Change, Hydrology, Water Quality, Aquatic Ecology	USFWS - Refuges H.4.3	PDF 17		Please clarify the following statement. "SLR during the next century would increase the exchange and circulation of Atlantic Ocean water with 4 waters in the Colososhatchee Stauury, Indian Mere Lagoon, and the St. Lucle Stauvry, "Are you considering the Atlantic Ocean as part of the Gulf of Mexico that will affect the Caloosahatchee estuaries?	medium	inaccuracy.	Recommend restating to add the Gulf of Mexico Or if there is an Atlantic Ocean connection through SLR through the St. Lucie canal, into Lake O, and out through the Caloosahatchee, then explain.	The climate analysis was originally performed for LOWRP and will not be updated for LOCAR since it is the same study area although they are separable projects.	Closed		
Lori Miller	Meteorology, Climate, Climate Change, Hydrology, Water Quality, Aquatic Ecology	USFWS - Refuges H.4.4	PDF 21		"The Project is vulnerable to SLR by 2061 and 2067 at the 5-80 and 5-79 water control structures" The values used for StR/SLC using the Corps SLR calculator throughout the appendix, must have high tide added. This was determined to be the case during a 2019 T& Tauling where USGS was consulted. This has also been documented in a recent published paper (see column G) Thus impacts by adding high tide to the SLR values will be much sooner than just using the SLR values alone. So impacts would be sooner than 2061 or 2067.	high		Miller, LA.; Harwell, M.C. Connecting Future Environmental Trends and Assessments of Fish and Wildlife Resources of Concern: A Case Study of Big Pine Key, Florida. Sustainability 2022, 14, 14553. https://doi.org/10.3390/su142114553	<b>/</b>	Closed		
Lori Miller	Meteorology, Climate, Climate Change, Hydrology, Water Quality, Aquatic Ecology	USFWS - Refuges H.5.2.2.1	PDF 26	General/Other	Through the precipitation trend analysis it seems a lot of old studies were used.	low		it would be preferable to update the literature cited to more recent publications. Also, IPCC, NCA, and NOAA have all updated studies on various climate change variables.	The climate analysis was originally performed for LOWRP and will not be updated for LOCAR since it is the same study area although they are separable projects.	Closed		
Lori Miller	Meteorology, Climate, Climate Change, Hydrology, Water Quality, Aquatic Ecology	USFWS - Refuges H.5.2.2.1	PDF 26		"The EPA's Climate Change Indicators in the United States report finds that, on average, the total annual 25 precipitation has increased in some parts of the contiguous United States since 1901, but the state of 26 Florida shows little change. Since approximately 1990, a larger percentage of precipitation has come in 27 the form of intense single-day events, as shown in Figure H-13. Nine of the top 10 years for extreme one-28 day precipitation events have occurred since 1990 (FPA 2016)." It seems that this paragraph and Figure H-13 are not required. As stated above the State of Florida does not respond to changes in precipitation like the rest of the country.	low		If the reader looks at the graph only, they could get the wrong impression that Florida's rain occurs like the rest of the country, I would delete Figure H-13 as it is not analyzing rainfall in Florida.	The climate analysis was originally performed for LOWRP and will not be updated for LOCAR since it is the same study area although they are separable projects.	Closed		
Lori Miller	Meteorology, Climate, Climate Change, Hydrology, Water Quality, Aquatic Ecology	USFWS - Refuges h.5.2.2.1	PDF 27-29	General/Other	Figures H-14 and H-15 have been updated and are slightly different.	low		Delete or update Figures H-14 and H-15.	The climate analysis was originally performed for LOWRP and will not be updated for LOCAR since it is the same study area although they are separable projects.	Closed		
Lori Miller		USFWS - Refuges H.S.2.2.1	PDF 30		Language from line 5 through 20 is language from my climate change sections in former biological opinions and other documents. This language needs to be cited. With that being said, this language is now out of date due to the increase in warming that began around the early 2000s. It may be hard to determine when we move in and out of phases of the AMO dube to the incredible increase in ocean water temperatures with climate warming. This should be re-analyzed.	high	This language is now out of date and fron another source.	ilf using this language, be sure to cite it from the ERTP -2016 biological opinion.	The climate analysis was originally performed for LOWRP and will not be updated for LOCAR since it is the same study area although they are separable projects.	Closed		
Lori Miller	Meteorology, Climate, Climate Change, Hydrology, Water Quality, Aquatic Ecology	USFWS - Refuges H.5.2.2.1	PDF 32-33	General/Other	Figures H-16-17 are out of date and have been updated.	low		Update Figures H16 and H17.	The climate analysis was originally performed for LOWRP and will not be updated for LOCAR since it is the same study area although they are separable projects.	Closed		
Lori Miller		USFWS - Refuges H.5.2.3.2			The section on temperature trends is out of date and it takes a long time to get to why the Corps is concerned by increasing temperatures in their project.	low		Update literature cited and use the BLUF technique to explain WHY temperatures will affect this project sooner in the section.	The climate analysis was originally performed for LOWRP and will not be updated for LOCAR since it is the same study area although they are separable projects.	Closed		
Melanie Parker	Estuarine and coastal benthic ecology	SFWMD ES.6.2	ES-6	Water Quality	No discussion of stage levels with reduced benefits (e.g., % time below extreme low stage).	low		aren't improved. Add sentence similar to the	Updated as proposed	Yes		
Melanie Parker	Estuarine and coastal benthic ecology	SFWMD ES.6.3	ES-7	Water Quality	Several references to biweekly flows from lines 7-11.	low	distrustful of results. Numbers could be misinterpreted	one in section 4.1.1.1, page 4.2, lines 6-7. Refer to these as average 14-day flows to minimize confusion (biweekly can be 14 days or twice per week) and maintain consistency with wording in Tables ES-3 and ES-4.		n Yes		
Melanie Parker	Estuarine and coastal	SFWMD 1.4.3	1-7	Ecology	Lines 39-40 only mention SAV, not oysters	low		Modify sentence to "SAV and oysters in these	Updated as proposed	Yes		
Melanie Parker	benthic ecology Estuarine and coastal benthic ecology	SFWMD 1.4.3	1-8	Ecology	Lines 1-2 only mention SAV, not oysters		CERP SAV and oysters are indicator species for CERP	distribution and health of SAV and oyster	Updated as proposed	Yes		
Melanie Parker	Estuarine and coastal benthic ecology	SFWMD 4.1.1.1	4-2	General/Other	Lines 8-9, says improvements of 12% but table 4-2 shows 20%	low	Numbers don't match	habitats affects the location Update so text and table numbers match.	The table and text were representing different things. Updated the text to clarify.	Yes		
Melanie Parker		SFWMD 4.1.1.2	4-3		Lines 15-16, high salinities can negatively impact oysters and other species if they exceed the species' optimal range (not just oligohaline species)	medium	Not addressing the full extent of negative ecological affects from higher salinities	Modify sentence a bit: "Low flows to the estuaries could have adverse impacts on a variety of estuarine species, including oysters and oligohaline-adapted organisms, if salinities exceed their optimal range."	Updated as proposed	Yes		

Lake Okeechobee S			August 21 through Septemb	er 1, 2023			Cignificance		Suggested action to remodul /resolut			
Reviewer Name	Area(s) of Experience	Reviewer Agency	Report Section	Page #	Discipline	Comment	of Concern		Suggested action to remedy /resolve concern	Response	Backcheck	2nd Response / 2nd Backcheck
Melanie Parker	Estuarine and coastal benthic ecology		4.1.1.2	4-4	General/Other	Table 4-3 and 4-4 column headings use "biweekly flow"	low	Numbers could be misinterpreted	Refer to these as average 14-day flows to minimize confusion (biweekly can be 14 days or	Updated as proposed	Yes	
Melanie Parker	Estuarine and coastal	SFWMD	4.1.4.4	4-12	General/Other	Northern Estuaries paragraph uses "biweekly flows" throughout	low	Numbers could be misinterpreted	twice per week).  Refer to these as average 14-day flows to	Updated as proposed	Yes	
	benthic ecology								minimize confusion (biweekly can be 14 days or twice per week).			
Melanie Parker	Estuarine and coastal benthic ecology	SFWMD	5.3.3.1	5-5	General/Other	biweekly flows referenced throughout section	low	Numbers could be misinterpreted	Refer to these as average 14-day flows to minimize confusion (biweekly can be 14 days or twice per week).	Updated as proposed	Yes	
Melanie Parker	Estuarine and coastal benthic ecology	SFWMD	5.3.3.1	5-7	Modeling	Lines 4-5 - why FWO assumptions based on LORS and not LOSOM like ECB and alts?	medium	Not fair comparison	Too late to redo model, but at least include an	Reference to modeling assumptions can be found in other sections; will suggest to team that section references to the model assumptions information (why FWO uses LORSO8+ and not a LOSOM-like plan as the sensitivity runs reflect needs) be included the behaviorable. If it conferes when a proposition of the conference o	Yes	
Melanie Parker	Estuarine and coastal benthic ecology	SFWMD	5.8.1	5-15 and 5-16	General/Other	Legends for Figs 5-3 and 5-4 don't make sense	medium	Unclear wording	Fig legends don't match what is in the figure titles.	throughout all sections where appropriate figure titles (the top of the figure "criteria met") was produced by post-processing tools and need to be updated for future planning studies. Cropped the old title at the top of the figures, and edits the figure captions to be more accurate to what's being	Yes	
Melanie Parker	Estuarine and coastal benthic ecology	SFWMD	6.2.1.3	6-14	General/Other	biweekly flows referenced throughout section	low	Numbers could be misinterpreted	Refer to these as average 14-day flows to minimize confusion (biweekly can be 14 days or	displayed. Updated as proposed	Yes	
Melanie Parker	Estuarine and coastal	SFWMD	Annex D	D.1-20	General/Other	Line 26 - recruitment is measured year-round, not just from Apr-Nov	low	Incorrect timing	twice per week).  Update text to "Recruitment - measured	Updated as proposed	Yes	
Melanie Parker	benthic ecology Estuarine and coastal		Annex D	D.1-20	General/Other	Line 28 - density is measured twice per year (spring and fall)	low	Incorrect timing	monthly."  Update text to "Density - measured 2 times per		Yes	
Melanie Parker	benthic ecology Estuarine and coastal		Appendix G	G-17	General/Other		lew	Numbers could be misinterpreted	year"  Refer to these as average 14-day flows to	Updated as proposed	Vac	
	benthic ecology					biweekly flows referenced throughout section	low	·	minimize confusion (biweekly can be 14 days or twice per week).		163	
Melanie Parker	Estuarine and coastal benthic ecology	SFWMD	Appendix G	G-17	Ecology	Line 22 Halodule referred to as a marine seagrass	low	Halodule has an optimal salinity range from 15-45, so not really a marine seagr like Thalassia testudinum or Syringodiun filiforme with optimal salinity ranges of 40 and 28-40, respectively.	n	Updated as proposed	Yes	
Melanie Parker	Estuarine and coastal benthic ecology	SFWMD	Appendix G	G-19	Ecology	Line 7 "marine SAV"	low	see previous comment	Remove "marine" from sentence	Updated as proposed	Yes	
Melanie Parker	Estuarine and coastal	SFWMD	Appendix G	G-20	General/Other	Line 4 possible typo with parentheses after SL	low			Fixed typo from "SL)" to "SLE"	Yes	
Mindy Parrott	benthic ecology Planning	SFWMD	ES	1	1	Figure ES -3 is cut off in pdf, says Alternative rather than recommended plan, not very clear	. low		check the graphic	Figure updated.	Yes	
Mindy Parrott	Planning	SFWMD	ES	6.5		phosphorous loading ES 6.5 6.8.4 explains it better and that language would be better in				Text revised per comment. Revised the text about phosphorous in ES.6.5 to be consistent with 6.8.4. Also revised text in Table C.	2-Yes	
Mindy Parrott	Planning	SFWMD	ES	6.6	Policy	the ES for understanding.  It may be wise/desirable to include language about compatibility with LOWRP wetlands PIR the two projects are moving forward at the same time to meet the needs north of the lake,				19 and Table 6-12 to be consistent with 6.8.4.  No additional comparisons of the two projects will be made at this time to reduce public confusion about the differences and similarities between LOCAR and LOWAP.	Yes	
Mindy Parrott	Planning	SFWMD	multiple			complementary projects  LOCAR references the Study and the Project according to the acronym definition, but it	medium		Consider using Recommended Plan where that	PM to read through ES and Section 6 to correct. Also mentioned this to JTech PM and they will try to correct as their tech editors	Yes	
						seems to me as I'm reading it that it is also used in place of the Recommended Plan. LOCAR is the study or project, the Plan gives the benefits. Example page ES9, line 3. LOCAR (the study) will accommodate public access. This could be confusing or problematic for readers.			is the intended meaning.	go through each sections.		
Mindy Parrott	Planning	SFWMD	ES	13			medium			Correct. Updated land acquisition reference from PPA to master agreement	Yes	
Mindy Parrott	Planning	SFWMD	ES	15		describes what work the NFS can do instead of the Government for In Kind Credit.  paragraph about land acquisition doesn't make sense. None of the alts were on public land	. medium			Correct. All alternatives are on private lands (one landowner). References to private lands have been removed.	Yes	
						Perhaps a carry over from LOWRP document? Suggest Land acquisition will be the responsibility of the non-federal sponsor under CERP. Also es.11 line 25						
Mindy Parrott	Planning	SFWMD	1	2		State water quality programs like BMAPs can be used to meet the intent of water quality improvements originally proposed by 25 CERP Component A. As a result, water quality features are no longer within the Project				Text addresses comment sufficiently.	Yes	
Mindy Parrott	Planning	SFWMD	1	5		scope  1.4.1 problem and opportunity here- what does this have to do with LOCAR is it a carryover from the LOWRP document? Perhaps shift the opportunity to mention synergy with the				This was carryover from LOCAR. We need to focus on the Lake Okeechobee Watershed (low) and storage. Rewrite this section or remove. I would prefer to rewrite and focus on why we need storage in the LOW. Sent to Carlie Klapper for assistance to rewrite.	Yes	
Mindy Parrott	Planning	SFWMD	2	12		LOWRP wetlands PIR? water quality FWO, maybe refer to future implemented projects identified in BMAPs rather				From Juli LaRock: the FDEP already has a BMAP for Lake Okeechobee Watershed and that does identify quite a few projects and	Yes	
,,,,,,,,,,,,,,,,,,,,,,,,,,,,,,,,,,,,,,,						than just the adoption of the TMDL to support concept that water quality is improved.				actions that are anticipated to improve water quality; the Kissimmee Basin is basically a part of this. If it's not too late, I would adjust the word "assumed" (seems like we didn't check) and change to anticipated. BMAP project lists are quite long, and not all projects are SYMMD (municipalities, counties, DOT and others are usually part of the process.) I agree that adopting a TMDL isn't the entire story, what follows are BMAPs and recognition (in some cases) that other restoration is taking place.		
Mindy Parrott	Planning	SFWMD				KRR implemented- (increment 1 or entire headwaters schedule?)				Table 2-9 Data and Modeling Assumptions was updated for KRR to state that 2019 reaches/pools (interim headwaters schedule) was used for both ECB and FWO.	Yes	
Mindy Parrott Mindy Parrott	Planning Planning	SFWMD SFWMD				4113 line 10 The study doesn't do this the project or rec plan does. component A in YB has STA. Could acknowledge future state project				LOCAR was replaced with the Project.  We can add this. Please let me know where it should be inserted.	Yes Yes	
Mindy Parrott	Planning	SFWMD	4	19		In Wetland Impacts column AGI= Above Ground Impoundment, not Agricultural Groundwater Injection. Also typo in line 1 of page	low			Text revised per comment, changing AGI to above ground impoundment throughout document. Corrected typo in line 1 of page 19.	4- Yes	
Mindy Parrott	Planning	SFWMD	4	32		In Wetland Impacts column AGI= Above Ground Impoundment, not Agricultural Groundwater Injection.	low			Text revised per comment, changing AGI to above ground impoundment throughout document.	Yes	
Mindy Parrott	Planning	SFWMD	5	5		This is the first time in the document where ECB23L is used rather than ECB (except for the ex summary). Need an explanation somewhere - are ECB and ECB23L the same thing? Is there a reason to use ECB 23L rather than sticking with ECB throughout? Also typo line 38-	medium			ECB and ECB23L are the same thing. Changed ECB to ECB23L throughout the document. Corrected the typo on page 5-5 line 38.	Yes	
Mindy Parrott	Planning	SFWMD	5	19		EBC23L. Table 5-9 Its not explained why the effects are minimal			simplify the explanation and include it in the main text.	This was revised to state "Although water quality improvement is not an objective of the Project, the water quality analysis conducted for the alternatives demonstrates that the Project may provide minor ancillary improvements to water quality by	Yes	
										demonstrating that the P load increase is less than the increase in flow volume which can be attributed to P removal in the reservoir due to settling."		
Mindy Parrott	Planning	SFWMD	6	4, 5		There are references to different Figure 6-1. 6-2 is missing. One plan labeled Fig 6-1 is the refined footprint, the other is labeled Recreation. Its supposed to show pump stations but it shows recreation. There is a reference to a figure 6-1 to show pump stations are not shown	:	figure labeling problem and/ or missing figure	fix and add missing figure? Use better figure fo recreation from F-1 in appendix F	r References to pump stations in figure 6-1 were removed. Figure 6-2 replaced with F-1	Yes	
Mindy Parrott	Planning	SFWMD	6	23		in the refined footprint figure.  for p loading issue suggest using picking one way to describe it and sticking with it throughout. 6.8.4 explains it well and that language would be better in the ES for			6.8.4 language is better	Text revised per comment. Revised the text about phosphorous in Table 6-12 on page 6-23 to be consistent with 6.8.4. Also revised text in Table C.2-19 and ES.6.5 to be consistent with 6.8.4.	Yes	
Mindy Parrott	Planning	SFWMD	6	24	Policy	understanding.  Why is LOWRP not part of future actions but LOCAR is? Weird to list the project in its own	medium			Good suggestion. Added LOWRP to 6-26.	Yes	
Mindy Parrott	Planning	SFWMD	<u> </u>	<u> </u>	<u> </u>	future. LOWRP isn't even mentioned as a possibility in table or text "in line with" component A is clunky language				Agree. Changed section 6 to state " in agreement with Component A"	Yes	
Mindy Parrott	Planning	SFWMD	6	40	Policy	OTMP would be different for different project features. Would be good to be a little more specific up front. Also other reservoirs under construction are showing 2 years of OTMP to capture two wet seasons. Other features, pump stations, capacity improvements, etc. coul		disagreements with Corps on OTMP leng for smaller features, the need for each project to have a plan and schedule for		Comment noted.	Yes	
Mindy Parrott	Planning	SFWMD			1	be different.  does cost estimate include managing the land during design and construction phases (veg		OTMP & Transfer for each feature		During design, the land would still be managed as it is currently for cattle grazing.	Yes	
Mindy Parrott	Planning	SFWMD	D	8	1	management, etc.)					Yes	
	. 0		2 E Structured and	2 17	Engine	Text here suggests owner is unwilling to sell but in main report it is presented as if there is a willing seller.  On Table 3. Table 4. Table Cook Bassausis has a 4.ft. expecting death (ast 3.ft as shown in the				Texted throughout based on revisions in Appendix D.  B. Scienting, Table 2.9 has been existed to showe the appendix death to 4! for the Top Mile Creek Recognition.	Voc.	
José D. A. Guardiario Jr., MSc, P.G., P.E	, Engineering	SFWMD	2.5 Structural and Operational Assumption	2-17 ns	Engineering	On Table 2-8, Ten Mile Creek Reservoir has a 4-ft. operating depth (not 3.6 as shown in the table), i.e., from +18 ft. NGVD29 to +22 ft. NGVD29				R. Sciortino: Table 2-8 has been revised to change the operating depth to 4' for the Ten Mile Creek Reservoir.	res	
José D. A. Guardiario Jr., MSc, P.G., P.E	, Engineering	SFWMD	3.2 Array of Alternative:	s 3-5	Engineering	on Table 3-1. Array of Alternatives, provide information on the topography of the site. How does elevation vary from one point to another?				R. Sciortino: Table 3-1 has been revised to include the approximate average ground elevation within each reservoir cell for each alternative.	Yes	
José D. A. Guardiario Jr., MSc, P.G., P.E	, Engineering	SFWMD	3.2.1 Alternative 1	3-6	Modeling	On the statement, "Seepage from the reservoir would collect in the canal and be returned the reservoir via a seepage pump station.", consider using a fixed weir to control seepage, in lieu of a seepage pump station to reduce construction and O&M cost.	0			R. Sciortino: This concept of allowing the seepage water from the reservoir that collects in the perimeter canal to normally overflow by gravity via a fixed weir structure into the C-41A canal, and thereby flow to Lake Okeechobee when S-84+ is open, wa discussed by the project team; and it was decided that for the LOCAR feasibility study that the proposed seepage pump station would remain as part of the design. This alternative seepage management approach can be considered again during the PED phase of the project.	Yes	

Lake Okeechobee Section 203 Government					Cianificana	Commented				
Reviewer Name Experience	Reviewe Agency		e # Discipline	Comment	Significance of Concern		action to remedy /resolv concern	ve Response	Backcheck	2nd Response / 2nd Backcheck
José D. A. Guardiario, Jr., MSc, P.G., P.E	SFWMD	3.2.1 Alternative 1 3-6	Modeling	Revise statement, "The second pump station, PS-2, would be located between the reservoir and C-41A, and pump water from C-41A, via the reservoir inflow-outflow canal, directly into the reservoir," in 'O'The second pump station, PS-2, would be located between the reservoir and C-41A, downstream of S-83, and pump water from C-41A, via the reservoir inflow- outflow canal, directly into the reservoir."				R. Sciortino: This revision has been made to the report.	/es	
José D. A. Guardiario, Engineering Jr., MSc, P.G., P.E	SFWMD	4.3.4 Other Social Effects 4-20	Engineering	On the statement, "For the environmental justice demographic analysis, data from 2020 census tracts within a 2-mi radius of proposed LOCAR features in the focused array of alternatives are included.", is a 2-mile radius sufficient? If this is a farmland, the impacts may reverberate farther.				N. Kennedy: I believe there is precedent from previous studies to use this approach of identifying census tracts immediately adjacent to the project. Of course the population within census tracts that intersects a 2-mile radius captures population that live much further than those within the 2-mile buffer. See Figure C.1-27.  B. Hayes: USACE guidance does not, to my knowledge, define a spatial radius required for environmental justice assessment. EJ is a procedural effort that requires use of appropriate tools (CECYs Climate and EJ Screening tool and EPA's EJ Screeni; identifying at risk populations; including the entire study area; include potential impacts to at risk populations; identify when at risk populations are disproportionately impacted; and ensure outreach to and opportunities for at risk populations to participate in and inform any decisions. Based on my read of the EJ sections of the document, it appears we were thorough in identification of affected populations; we have enough information to make sound, reasoned analysis of impacts; it doesn't appear that at risk populations are unduly impacted (for example: no subsistence farmers are affected); and local tribes were fully engaged.	res	
José D. A. Guardiario, Engineering Jr., MSc, P.G., P.E	SFWMD	4.3.4 Other Social Effects 4-23		On Table 4-20. Racial Composition for Project Area and Adjacent Census Tracts, provide the total number and corresponding percentages for the combined tracts.				N. Kennedy: Changes made in document.	/es	
José D. A. Guardiario, Jr., MSc, P.G., P.E	SFWMD	5.2 Physical Landscape 5-2 5.2.1 Alternative 1	Engineering	Revise the statement, "Geologic impacts would be expected from the removal of caprock from blasting and removal of limestone to obtain material for construction of levees, canals, and roads.",		Based on the S-83 USACE as-built boring logs, this area does not have an underlying limestone layer. The area is underlain by loose to dense sand layers and stiff clay		R. Sciortino: This revision has been made to the report.	res	
José D. A. Guardiario, Engineering Jr., MSc, P.G., P.E	SFWMD	5.6.1.5 Mammals 5-12	Engineering	On the statement, "Some small mammals, like river otters, may benefit from increased aquatic habitat in areas of the reservoir footprint, depending on habitat and water depths.", are there and manatee sighting on C-41A Canal that will impact the project?		layer.		G. Vince: C-41A upstream of S-84 is not normally accessible to manatees due to the existing water control structures. However, requirements about manatee protection will be added to Appendix A as discussed.	res	
José D. A. Guardiario, Engineering Jr., MSc, P.G., P.E	SFWMD	5.18 Land Use 5-22 5.18.1 Alternative 1	Engineering	Identify impacts of future land use, e.g., land development, on the reservoir.				As explained in Section C.1.3.19 of Appendix C of the LOCAR Feasibility Study Report, the existing zoning and land use of the properties surrounding the reservoir site is agricultural, and it is expected to remain zoned and in use for agriculture the foreseeable future. This is also consistent with what is shown on the Highlands County Future Land Use Map. The reservoir has been designed to be compatible with the surrounding land, which is zoned and in use as agricultural land; and is expected to remain so for the foreseeable future.	res	
José D. A. Guardiario, Jr., MSc, P.G., P.E	SFWMD	6.1.1 Plan Features 6-3	Engineering	On Figure 6-1. Original Alternative 1 footprint vs. Refined Alternative 1 footprint and environmentally sensitive area, what is the impact on the rise of groundwater to this ESA?				R. Sciortino: The updated 3D seepage model shows that there should not be any significant impact to the groundwater table within this environmentally sensitive area, as shown in updated Section A.9 of Appendix A. The environmentally sensitive area is located adjacent to the north side of the C-41A Canal reach between S-83 and S-44, which is normally controlled between 23.1 and 24.0 feet NAVD88. Reach 7 of the Reservoir Perimeter Canal (CNL-1/Reach 7) will be constructed along the west, north and east sides of this area; and the Offsite Drainage Collection Ditch (DDCD-1) will be constructed along the south side of this area. CNL-1/Reach 7 and ODCD-1 will be controlled at elevation 24.0, which will help to maintain the groundwater table within this area at a level close to the existing groundwater level in this area, which is largely influenced by the normal control elevation of C-41A.	Yes	
José D. A. Guardiario, Engineering Jr., MSc, P.G., P.E	SFWMD	6.1.1.2 Canal 41A Capacity Considerations 6-6	Engineering	On the statement, "Dredge 11.1 m of C-41A (from OS-2 to upstream side of S-84) o Lower the bottom of the canal by 10 ft o Bottom width of the canal would be 52 ft o The side slopes of the canal would be 1V:2H"  With a high head in the reservoir, the 2H:1V may not be stable. If there are clayey layers, graded filters and riprap may be required.				R. Sciortino: After USACE's review of the proposed C-41A canal conveyance improvements presented in the Draft feasibility Study Report, it was determined that these proposed improvements should not be part of the Recommended Plan, given the existing conveyance capacity of C-41A, the attenuation of discharges from the Reservoir via its proposed overflow spillways (OS-1 and OS-2), and the extremely low probability-frequency for a PMP event to occur. As a result, these proposed improvements have been removed from the project. Therefore, this comment is no longer applicable to the project.	/es	
José D. A. Guardiario, Jr., MSc, P.G., P.E	SFWMD	A.3.2 CONSTRUCTION A 3-1 CONTRACTS AND SCHEDULE	Engineering	On Contract 1: C-41A Canal Conveyance Improvements, consider including SR70, Fulmar Terrace, farmers bridge west of SW Rucks Dairy Road, and SW Rucks Dairy Road bridge replacements.				R. Scioritino: After USACE's review of the proposed C-41A canal conveyance improvements presented in the Draft Feasibility Study Report, it was determined that these proposed timprovements should not be part of the Recommended Plan, given the existing conveyance capacity of C-41A, the attenuation of discharges from the Reservoir vai its proposed overflow spillways (OS-1 and OS-2), and the extremely low probability/frequency for a PMP event to occur. As a result, these proposed improvements have been removed from the project. Therefore, this comment is no longer applicable to the project.	ves	
José D. A. Guardiario, Jr., MSc, P.G., P.E	SFWMD	Figure A.5-1. Typical cross-section for the LOCAR embankment.	Engineering	With the installation of the SB wall, consider eliminating the chimney drain.				D. Paiko: The chimney drain is redundant according to models, but the models assume a flawless SBW. In the case of a flaw, layered horizontal embankment fill lifts could serve as a preferential seepage path to the downstream face, and the chimney provides an engineered interruption to that potential seepage path in addition to being a generally accepted feature for high hazard dams. With importing filter sand already part of the project, it seems a relatively low cost insurance policy.	ves	
José D. A. Guardiario, Jr., MSc, P.G., P.E	SFWMD	ANNEX A-1 A.3  Existing Canals Conveyance	Engineering	On Figure A-1.1-2. C-38 Canal water surface profile based on 1,500 cfs from Lake to 5-84, indicate cutoff elevation of the weir.				R. Sciortino: A sentence was added to the paragraph concerning the C-38 HEC-RAS model, that describes the upstream and downstream sheetpile wall weir crest length and elevation inputted for S-65EW in the HEC-RAS model.	res	
José D. A. Guardiario, Engineering Jr., MSc, P.G., P.E	SFWMD	ANNEX A-1 A.4 C-41A Improvements for Discharge Conveyance	Engineering	Reconcile this with Section 6.1.1.2 of the Feasibility Study Report		Conflicting dredging plans		R. Sciortino: After USACE's review of the proposed C-41A canal conveyance improvements presented in the Draft Feasibility Study Report, it was determined that these proposed improvements should not be part of the Recommended Plan, given the existing conveyance capacity of C-41A, the attenuation of discharges from the Reservoir via its proposed overflow spillways (OS-1 and OS-2), and the extremely low probability/frequency for a PMP event to occur. As a result, these proposed improvements have been removed from the project. Therefore, this comment is no longer applicable to the project.	ries	
José D. A. Guardiario, Jr., MSc, P.G., P.E	SFWMD	ANNEX A-1 A.8  Proposed Canals Conveyance	Engineering	Provide figure of the site plan showing the various reaches and structures.				R. Sciortino: The following sentence was added at the beginning of Annex A-1.1 to refer the reader to the drawings in Annex C-1 of the existing and proposed features referred to in Annex -1.1. Existing and proposed canals and structures referred to in Annex A-1.1 are shown on the LOCAR Overall Site Plan for the Recommended Plan included in Annex C-1. Cross-section drawings of the proposed canals and structures are included in Annex C-1."	res	
José D. A. Guardiario, Jr., MSc, P.G., P.E.	SFWMD	ANNEX A-1 A.15  A-1.2. Structure Hydraulic Calculations		Provide reference to a site plan showing the location of the structures				R. Sciortino: The following sentence was added at the beginning of Annex A-1.1 to refer the reader to the drawings in Annex C-1 of the existing and proposed features referred to in Annex 1.1: Existing and proposed can		
José D. A. Guardiario, Engineering Jr., MSc, P.G., P.E	SFWMD	ANNEX A-2 Pages 20 a of 23 and 24.4.1 Mean overtopping discharge	and 21 Engineering	What is the embankment height with an overwash rate of 0.1 cf/ff? What is the overwash rate without the wavewall but with the same embankment height?				R. Sciortino: Table 4-3 of Annex A-2.2, shows that the governing overwash case is Design Case 2 (100-yr)3-day storm rainfall w/ ta5 hurricane wind). The following results are from a sensitivity analysis of Design Case 2 for the East Cell, that 1-tech completed on 9/6/23 (for this analysis rainfall was changed from 12" to 10.9" per USACE comment to use NOAA Atlas 14, rather than DCM 2 outdated rainfall map, Fig. DCM 2-3), where for each scenario there is no wave wall and the perimeter dam interior/zetroir OTB elevations are varied as shown below.  WIND-WAYE DESIGN CASE 2, LOCAE EAST CELL SENSITIVY ANALYSIS RESULTS.  TOB Elevs, 60/66.4 with no wavewall, yields Mean Overtopping Disch. of 0.1.2 cfs/ft.  TOB Elevs, 50/66.4 with no wavewall, yields Mean Overtopping Disch. of 0.1 cfs/ft.  TOB Elevs, 57/57.99 with no wavewall, yields Mean Overtopping Disch. of 0.1 cfs/ft.  TOB Elevs, 57/57.99 with no wavewall, yields Mean Overtopping Disch. of 0.005 cfs/ft.	res	

March   Marc	
Manual Content   Manu	nse / 2nd Backcheck
Control   Cont	
1.551.5.1.5.1.5.1.5.1.5.1.5.1.5.1.5.1.	
Mark   Control	
Part	
Section   Sect	
Propriet intervention   Prop	
Project interactions   Project interactions   Project	
Feet Case Case Case Case Case Case Case Case	
Patients on Ecology Port Co. More and Expansive Port Co. M	
Indicates and Colorge   Fig. 1.5   Color and Signature and Color	
Sintense and Ecology  From Core Co. More and Ecology  From Cor	
Bork Cx Martine and Estaturine Family	
Services of Section   Services	
Perk Cox Marine and Estuarine Statement Statem	
Derek Cox   Marine and Estuarine   Fairbreines and Ecology   S - 1.4.5 Recertation   Fairbreines and Ecology   S - 1.4.5 Recertation   S - 1.4.5 Rec	
Service of Service o	
Fisheries and Ecology Affine and Estuarine FWMD FS - Existing and FWO FS - Existing and	
Fisheries and Ecology   Fish	
Fisheries and Ecology Derek Cox Marine and Estuarine Fisheries and Ecology Derek Cox	
Fisheries and Ecology Derek Cox Marine and Estuarine Fisheries and Ecology Fisheries and Ecology Addine and Estuarine Fisheries and Ecology Derek Cox Marine and Estuarine Fisheries and Ecology Addine and Estuarine Fisheries and Ecology Fisheries and Ecology Derek Cox Marine and Estuarine Fisheries and Ecology Fisheries and Ecology Addine and Estuarine Fisheries and Ecology Fisheries and Ecolog	
Fisheries and Ecology   Fish	
Fisheries and Ecology Derek Cox Marine and Estuarine Fisheries and Ecology Narine and Stuarine Fisheries and Ecology Fisheries and E	
Fisheries and Ecology Derek Cox Marine and Estuarine SFWMD FS - Summ Env Effects 109 (2) Ecology Inaccurate. Figure shows Number of time St Lucie salinity envelope criteria met. Rephrased; effects not negligible between alts and ECB or FWO, but the differences between alts are not significant Yes	
Derek Cox Marine and Estuarine   SFWMD   FS - Summ Env Effects   116 (7)   Recreation   How would this have negligible effects? Seem to be a lot of new rec opps and would   Edits have been made   Yes   enhance existing throughout lake and NEs. Do not understand how the "negligible effect"   designation or warmed   designation or warmed   Marine and Nes. Do not understand how the "negligible effect"   designation or warmed   Marine and Nes. Do not understand how the "negligible effect"   Marine and Nes. Do	
Derek Cox Marine and Estuarine    Derek Cox Marine and Estuarine   SFWMD   FS - Recommended Plan   130 (14)   Ecology   This section is missing Invasive species AM Options	
Fisheries and Ecology  Derek Cox  Marine and Standarie  Fisheries and Ecology  Derek Cox  Marine and Standarie  Fisheries and Ecology  This is the first I feel like I've seen "quality" listed here as something this project can  Ancillary water quality improvements are expected but water quality is not a main focus of this project, which is why the  Eastibility Stridy focuse on quantity timing and distribution.  Eastibility Stridy focuse on quantity timing and distribution.	
Fisheries and Ecology Improve. Is this really an option for LOCAR project or no? Most other parts of this document only list quantity, timing, and distribution.	
Derek Cox Marine and Estuarine SFWMD Annex D 1 (2) General/Other Typo. Should be "AMMP" rather than AAMP Corrected Yes	
Derek Cox Marine and Estuarine SFWMD Annex D 7 (1) General/Other seems like "Adaptive Management and Ecological Monitoring Plan" and AMMP are being used at the beginning here kind of interchangeably and they are slightly different.	
Derek Cox Marine and Estuarine   Fisheries and Ecology   Fisheries and Ecology	
Derek Cox Marine and Estuarine Fisheries and Ecology Fisheries and	
Derek Cox Marine and Estuarine SFWMD Annex D 7 (42) Ecology Do we need somewhere to acknowledge that multiple projects going on that will have overlapping monitored attributes, but analyses will look at impacts of each project, so this one will focus overlapping monitored attributes, but analyses will look at impacts of each project, so this one will focus overlapping monitored attributes, but analyses will look at impacts of each project, so this one will focus overlapping monitored attributes, but analyses will look at impacts of each project, so this one will focus overlapping monitored attributes, but analyses will look at impacts of each project, so this one will focus overlapping monitored attributes, but analyses will look at impacts of each project, so this one will focus overlapping monitored attributes, but analyses will look at impacts of each project, so this one will focus overlapping monitored attributes, but analyses will look at impacts of each project, so this one will focus overlapping monitored attributes, but analyses will look at impacts of each project, so this one will focus overlapping monitored attributes, but analyses will look at impacts of each project, so this one will focus overlapping monitored attributes, but analyses will look at impacts of each project, so this one will focus overlapping monitored attributes, but analyses will look at impacts of each project, so this one will focus overlapping monitored attributes, but analyses will look at impacts of each project, so this one will focus overlapping monitored attributes, but analyses will look at impacts of each project, so this one will focus overlapping monitored attributes, but analyses will look at impacts of each project, so this one will focus overlapping monitored attributes, but analyses will look at impacts of each project, so this one will focus overlapping monitored attributes, but analyses will look at impacts of each project, so this one will focus overlapping monitored attributes, but analyses will look at impacts	
Persones and Ecology overlapping impacts: CLOAR, LOWAR, incl. South, implementation of LLOAR ops impacts during assessment will be impossible to take out which project is responsible or to wh	
Fisheries and Ecology	
Derek Cox Marine and Estuarine   SFWMD   Annex D   8 (28)   General/Other   This paragraph is a repeat of the previous paragraph.	

Lake Okeechobee S	ection 203 Government Agency Review Au	ugust 21 through Septemb	er 1, 2023									
Reviewer Name	Area(s) of Reviewer Experience Agency	Report Section	Page #	Discipline	Significa Comment of Conc		Suggested action to remedy /resolve concern	Response	Backcheck	2nd Response / 2nd Backcheck		
Derek Cox	Marine and Estuarine SFWMD	Annex D	9 (Table D-1)		I know this is how this is done in other AMMPs, but i think it would be better to remove the	CITI Dasis Of Concern	Concern	Addressed, good point; good performance is measured by ecological monitoring plan attributes, not AM plan uncertainties	Yes	Ziiu nesponse / Ziiu Backciieck		
	Fisheries and Ecology				portion about good LOCAR performance. Triggers will identify a need for AM action and							
					refer to mgmt options. Triggers set up to only identify poor performance, not good. Project performance will be assessed in the monitoring programs.							
Derek Cox	Marine and Estuarine SFWMD Fisheries and Ecology	Annex D	11 (30)	General/Other	New Paragraph here			Done	Yes			
Derek Cox	Marine and Estuarine SFWMD	Annex D	12 (20)	Ecology	Is the AM plan actually doing any "active" AM? Says so here, but seems to all be passive in			Adjusted language to reflect that it is programmatic language, not project specific	Yes			
Derek Cox	Fisheries and Ecology  Marine and Estuarine SFWMD	Annex D	15 (41)	Ecology	the plan.  Section is missing Invasive spp and water supply uncertainties, strategies, and mgmt			Those uncerts removed, adjusted text accordingly	Yes			
	Fisheries and Ecology				options. Should be a D.1.4.3 and D.1.4.4				L.			
Derek Cox	Marine and Estuarine SFWMD Fisheries and Ecology	Annex D	19 (Table D-2)	Ecology	I think EI here means Ecological Indicators, but is not clear and , if so, not necessary here since column header specifies that. Remove.			Added (EI) in first column	Yes			
Derek Cox	Marine and Estuarine SFWMD	Annex D	19 (Table D-2)	Ecology	35,000 acres of SAV is the trigger? This can't be correct. This would be more like a long			That target had been met 8 years in a row and about 50% of the time over the last 20 years. We don't know what a normal	Yes			
Derek Cox	Fisheries and Ecology  Marine and Estuarine SFWMD	Annex D	19 (Table D-2)	Ecology	term or interim goal. Current SAV is like 2-3k acres or something.  FWC has authority to adjust fishing regulations. Unlikely these are limiting restoration			coverage would be under LOSOM so we're sticking to established targets for RECOVER.  Removed per comment re regulating authority	Yes			
Derek Cox	Fisheries and Ecology  Marine and Estuarine SFWMD	Annex D	23 (11)	General/Other	success. Would not recommend as a management actions option.  This section seems out of place and randomly thrown in here.			Adjusted text	Yes			
	Fisheries and Ecology							· ·				
Derek Cox	Marine and Estuarine SFWMD Fisheries and Ecology	Annex D	24 (35)	Ecology	Change to: "When flows from Lake O are altered, are the appropriate salinity regimes for SAV established with the estuaries, and is this evident by changes in SAV abundance, extent,			Adjusted text	Yes			
David Com			26 (0)	Faula av	and species composition/diversity?"			Additional Associa	V			
Derek Cox	Marine and Estuarine SFWMD Fisheries and Ecology	Annex D	26 (9)	Ecology	Change to: "When flows from Lake O are altered, are the appropriate salinity regimes for oysters established with the estuaries, and is this evident by changes in oyster abundance,			Adjusted text	res			
Derek Cox	Marine and Estuarine SFWMD	Annex D	26 (22)	Canaral/Other	density, extent, and recruitment?" bold this text to match other sections			Done	Vec			
	Fisheries and Ecology								163			
Derek Cox	Marine and Estuarine SFWMD Fisheries and Ecology	Annex D	28 (Table D-3)	Ecology	Oyster mapping missing from table			Added	Yes			
Derek Cox	Marine and Estuarine SFWMD	Annex D	31 (Table D-5)	Ecology	Switch order of Oyster and SAV in table to match rest of document			Done	Yes			
Derek Cox	Fisheries and Ecology  Marine and Estuarine SFWMD	Annex D	31 (Table D-5)	Ecology	Needs abundance/distribution from oyster mapping			Added spatial extent	Yes			
Daniel Com	Fisheries and Ecology	A D							V			
Derek Cox	Marine and Estuarine SFWMD Fisheries and Ecology	Annex D	31 (Table D-5)	Ecology	Water Supply row comes out of nowhere. Not mentioned anywhere else in document.			Removed from table (previously removed from text)	163			
Derek Cox	Marine and Estuarine SFWMD Fisheries and Ecology	Annex D	32 (Table D-6)	Ecology	Needs abundance/distribution from oyster mapping			Done	Yes			
Anthony Betts	Lake Okeechobee SFWMD	Feasibility Study,	2-7		Tables 2-3 and 2-4 are in conflict with flows to estuary reported in 2023 SFER Ch. 8C and 8D. high		Contributions to the estuary should be	More coordination is required. Updates will be made in the final report.	Yes			
	Watershed	Introduction			While flows over S-308 did total 115,000 ac-ft, this does not represent 'contributions to the estuary'. All of the flow occurred when S80 was closed, therefore Lake discharges were for		calculated only when both the Lake structure and coastal structure are open (e.g. both S308					
					water supply in the C44 basin and not discharged to the estuary.		and S80). See SFER Chapters 8C and 8D.					
							Alternatively, language can be reworded here to clarify releases through S308 and S77 may be					
							used for water supply within the intermediate					
							basins and flows may not reach the downstream estuary.					
Anthony Betts	Lake Okeechobee SFWMD Watershed	Feasibility Study; Evaluation and	4-3		States 'FWO does not include LOSOM, whereas the alternatives do'. If FWO and FWP do not medium have the same base conditions (lake schedule), modeling results may be misleading.			Removed sentence as it was confusing; is desired, can reference previous FS sections (2 and 3) that discuss the modeling assumptionsPK	Yes			
	watersneu	Comparison of			mave the same base conditions (lake schedule), modeling results may be misleading.			assumptionsrk				
Anthony Betts	Lake Okeechobee SFWMD	Alternative Plans Feasibility Study;	5-6		Alternatives shown to increase both High Flow (Basin Runoff) and Damaging Flow (Basin medium		Pavious/avalain hous alternatives might increase	Added text in Section 5.3.3.1. that summarizes the RSM-BN calculations. Volumes of flow from local basins aren't actually	Vac			
Anthony Betts	Watershed	Summary of	3-0		Runoff) to estuaries compared to FWO as indicated in Tables ES-3, ES-4, 5-3, and 5-4?			changing, but are still categorized as "high flows" and captured as an event by the model. Because LOK-triggered events decrease,				
		Environmental Effects						but high flows are still occurring from the basins, this results in what I describe as "artificial" inflation of basin-runoff triggered events. If the text is unclear, please check in with Clay B. on how to better describePK				
Anthony Betts	Lake Okeechobee SFWMD	Feasibility Study;	4-10		Table 4-7. Totals seem to double-count estuary HUs (i.e. counts estuaries individually and medium		Review totals.	Concur, the estuary HUs were double-counted. I made the necessary revisions in Table 4-7. Please request technical editor ensure	Yes			
	Watershed	Evaluation and Comparison of			Northern Estuaries subtotal)			consistency throughout sectionsPK				
A sale a see D anno	Lake Okeechobee SFWMD	Alternative Plans	C 45		C. T. A. Carlina A. of transport Transport of the carlina had been related to the carlina benefit of the carlina and the carli			D. Calada I. and The I. OCCID. And the Individual state of the DOOM should be laided a be a second of the I. OCCID.	V			
Anthony Betts	Watershed	Annex C; Draft Project Operating Manual	0-15		C.7.1.1. Section 1 references 'Zone BC of the authorized lake regulation schedule'. Suggest this is clarified as the LOSOM.			R. Sciortino's reponse: The LOCAR team decided that this statement in the DPOM should include the generic reference "authorized lake regulation schedule" rather than LOSOM, so that the statement would remain applicable even if LOSOM is	res			
Anthony Betts	Lake Okeechobee SFWMD	Annex C; Draft Project	C-9		Header changes from Anney C to Anney H		Editorial.	replaced by another lake operating schedule with a different name in the future.  updated header	Vac			
	Watershed	Operating Manual	0.5		Header changes from Annex C to Annex H. low				163			
Jack Ismalon	Cost Estimator SFWMD	MII Cost Estimate		General/Other	The Total Cost of \$1,337,559.29 increased when using the current updated Labor and equipment rate, which I received from the Corps, to \$1,461,520,425.78.	Labor and Equipment Rates have been increasing rapidly	To use the Corps Updated Liberties for MII	Used equipment database, and updated gas prices to be consistent with today's prices in the project area. Used Federal Wage determination rates, per USACE policy, for all labor rates. Pulled down latest Highlands county wages and used minimum of	Closed			
	0.15.1			0 1/01				\$16.20/hr for all labor categories.				
Jack Ismalon	Cost Estimator SFWMD	MII Cost Estimate		General/Other	Moreover, the provided cost estimate uses 100% productivity, which does not reflect the reality of a Reservoir Project. To meet the actual duration of the project, an average of	construction and the delay of requiring	To change the 100% Productivity in MII to 80%	MII productivity was actually at 90%. USACE, especially Walla Walla, does not typically accept any productivity markup below 100%. So 90% may not fly either, but given conceptual level of estimate, and stage of design, suggest leaving 90% for now and	Closed			
Jack Ismalon	Cost Estimator SFWMD	MII Cost Estimate		General/Other	80% for productivity should be used.	materials, Productivity is lower	Recalculating in MII with 80% Productivity	awaiting comment from Jacksonville district prior to making any changes on this markup for ATR submittal.  See comment above.	Closed			
Jack Istilatori	COST ESTIMATOR SPWIND	Will Cost Estillate		General/Other	FYI, when using the new average productivity of 80% instead of 100%, the total will high increase to \$1,544,444,533.08.	Recalculating in with 80% Productivity	Recalculating in Will with 80% Productivity	See comment above.	cioseu			
Jack Ismalon	Cost Estimator SFWMD	MII Cost Estimate		General/Other	I would also like to point out that the given cost estimate does not have the standard high Markup necessary to add to the Contract Cost. In this project phase, an average of 50%	Adding overhead, Mobilization/Demob., profit, and contingency	Adding overhead, Mobilization/Demob., profit, and contingency	Mob/demob is included in each contract already. Profit is included under the contractors tabs already, and is estimated separately for each of the 8 separate contracts. Per numerous submittals through ATR (Walla Walla), contingency is not to be	Closed			
					should be reasonable to add to the total cost.			included in the MCACES at feasibility stage. Contingency is only to be included in the TPCS at this time.				
Jack Ismalon	Cost Estimator SFWMD	MII Cost Estimate		General/Other	When adding the average Markup of 50% to the new total project cost, this cost estimate should be \$1,544,444,533.08 x 1.5 = \$2,316,666,799.62.  high	Using an overall 50% for Markup is reasonable in this project phase.	Using an overall 50% for Markup is reasonable in this project phase.	Contingency is currently estimated through the CSRA work at 56%, and is included in the TPCS spreadsheet.	Closed			
					Estimate should be \$1,544,444,553.00 x 2.5 = \$2,520,000,753.02.	reasonable in this project phase.	ans project prase.					
Alexa Menashe	Legal SFWMD	00_Appendix A Annex LOCAR_MDR_20230725			Second-to-last sentence on the page states, "Central Everglades Restoration Project (CERP)" low instead of "Comprehensive Everglades Restoration Plan (CERP)"	Fix terminology	Change "Central Everglades Restoration Project (CERP)" to "Comprehensive Everglades	Updated as proposed.	Yes			
			Report, Page 3				Restoration Plan (CERP)"					
Alexa Menashe	Legal SFWMD	2023 LOCAR Section 203 Feasibility Study	3 Page ES-11	General/Other	Line 17 uses "Herbert Hoover Dike (HDD)" low	Fix terminology	Change "Herbert Hoover Dike (HDD)" to "Herbert Hoover Dike (HHD)"	Updated as proposed.	Yes			
		(Executive Summary										
		section)										
Alexa Menashe	Legal SFWMD	2023 LOCAR Section 203	2 Page 7-0 (and	General/Other	The use of F.S. for Florida Statutes makes the sentences hard to read in some sections and medium	Legal - Possibly change abbreviation/	When a statute is discussed in the text I would	Updated as proposed. TT Tech editors to review	Ves			
Alexa Wellasile	Legal SI WIVID	Feasibility Study (7.4	where F.S. is		also seems confusing with FS referring to Feasibility Study	citation	suggest using the following format: Section	Opaded as proposed. 11 recireditors to review				
		Compliance with Florida Statutes section)	used in genera	1)			Florida Statutes, When a statute is used as a citation at the end					
		Statutes section;					of a sentence, I would suggest using the					
Alexa Menashe	Legal SFWMD	Annex H on Climate	Overall	General/Other	Looks like the document text is on LOWRP high	Not updated for LOCAR yet	following format: § _, Fla. Stat. (2023) Adjust language to be for LOCAR	Language in Annex H Climate Change has been updated. Annex G includes a PDF study that was completed for LOWRP. The Study	Yes			
		Change Assessment and		,				was completed by the Corps and we do not have access to the file to make changes.				
Patricia Burke	Water Quality/ SFWMD	Annex G on HTRW Appendix A	10	Modeling	Were flows to Lake Okeechobee through \$84 part of the model for the C41A complex? This medium	Regional water availabilty and localized		Response from R. Sciortino: S-84 and S-65E discharges to Lake Okechobee were included in the regional modeling for the project,	Yes			
	Ecosystem Restoration				structure is not mentioned in analysis.	rainfall versus Kissimme Valley and Upper Chain of Lakes water contributions to		performed by the Modeling Section of the SFWMD Hydrology & Hydraulics Bureau, which is documented in the LOCAR Model Documentation Report, included in Annex A-2.4 of Appendix A.				
						project						
Patricia Burke	Water Quality/ SFWMD Ecosystem Restoration	Section 203 Feasibility Study	ES-4	General/Other	Were topographic and system drainage needs factored in for back pumping water at S84? If medium regional or northern rainfall creates excess water for reservoir storage will water be able to	Historic flows through system, and water availability.		Response from R. Sciortino: The summary description of the Recommended Plan operations where it appears throughout the report, has been updated to match the Recommended Plan operations in the updated DPOM (Annex C). Sections C.3.2 and	Yes			
	Ecosystem Nestoration	Study			be pumped back up C41A canal if it is being used for flood control through S84? Water	availability.	excess river flows to lake before entering Lake	C.7.1.1 in the updated DPOM describe 3 methods for filling the reservoir. During times when LOCAR is to be filled and one or				
					availability is of concern if water needs to be pushed from Lake O (Downstream of S65E) back up during high stages. Could pump station be located north of S65E?		Okee at S65E?	more of the S-84+ spillway gates needs to be opened to allow for flow to C-38 and the lake, (note, S-84+ spillway will replace S-84 and S-84X per the Recommneded Plan), LOCAR filling methods 1 and 2 will be used. Only LOCAR filling method 3, will require that				
					The state of the s			the S-84+ gates be closed while LOCAR is being filled. A fourth LOCAR filling method was considered, which would involve				
								constructing a gated structure to divert C-38 water by gravity from the headwater side of S-65E to the discharge side of PS-1 (headwater side of S-84+) and operating PS-2 to fill the reservoir (operating PS-1 would not occur during method 4). This fourth				
								method of filling LOCAR and the infrastructure to be built to perform this filling method is currently not in the Recommended Plan				
								or discussed in the LOCAR FS report.				
Patricia Burke	Water Quality/ SFWMD	Section 203 Feasibility	4-20 (4.3.4)	General/Other	Will Environmental Justice considerations include targeted job opportunities to local medium	Poverty level of project area	Create resources for targeted job opportunities	Text revised in Section 4.3.4, page 4-26, to address job opportunities for local residents. Also revised text in Section 5.2.21, and	Yes			
	Ecosystem Restoration	Study			population?		utilizing and training local residents.	C.2.21.19.				
L	1	1		_1		1	1	<u> </u>	1			

Lake Okeechobee S	Okeechobee Section 203 Government Agency Review August 21 through September 1, 2023  Area(s) of Reviewer Significance Significance Suggested action to remedy /resolve												
Reviewer Nam		Agency	Report Section	Page #	Discipline	Comment	of Concern		concern	Response	Backcheck	2nd Response / 2nd Backcheck	
Patricia Burke	Water Quality/ Ecosystem Restoration	SFWMD	Section 203 Feasibility Study		Ecology	Will design of levee around reservoir take turtle entrapment into consideration?	medium	Risks to amphibians and reptiles	Avoid using "step like" fortification of levees that have proven problematic for turtles at other constructed reservoirs. Include design features that help protect wildlife and avoid entrapment/loss of life.	The reservoir design includes an approximately 4 foot tall wave wall at the crown of the embankment. The wave wall is designed to have breaks occurring at a minimum every 500 feet in order to avoid wildlife entrapment. The design does not include steps.	Yes		
Patricia Burke	Water Quality/ Ecosystem Restoration	SFWMD	Section 203 Feasibility Study	6-48 (6.9)	General/Other	Will risk assessment include consideration of breach and how it would impact C-41A canal and downstream strucutres integrity?	medium	Dam safety and downstream risk assessment	Include catastrophic scenario of what would happen to regional canal system and water control structures downstream of project if reservoir levee is compromised.	Response from R. Sciortino: As stated in Section A.5.1 of Appendix A, preliminary dam breach modeling of the reservoir as designed under the Recommended Plan, has been performed. The dam breach modeling has been submitted to USACE for review.	Yes		
Patricia Burke	Water Quality/ Ecosystem Restoration	SFWMD	Annex D	D.2.4 (Table D- 10)	Water Quality	Did WQ Capital cost include platform construction for sampling?	medium	Cost estimate		e This should have been included in construction cost	Yes		
Patricia Burke	Water Quality/ Ecosystem Restoration	SFWMD	Annex D	D.2.4 (Table D- 10)	Water Quality	Were WQ cost estimates for staffing and analysis calculated using updated contractor rate:	? medium	Cost estimate	Use current contractor rates to estimate staffing and analysis for WQ monitoring.	g FY23 new rates were used	Yes		
Patricia Burke	Water Quality/ Ecosystem Restoration	SFWMD	Annex D	D.2.3	Water Quality	Not clear if water quality stations include inflows from S84 into C41A, as well as inflow and outflow from reservoir. Existing monitoring at 568 and discharges at 584 into Lake Okeechobee exist but rerouting water would require additional monitoring.	medium	Cost estimate	Factor in sampling upstream of new pump station near S84.	New pump station sampling should have been included in cost estimates	Yes		
Joseph J. Martin	Real Estate	SFWMD	Appendix D Real Estate	D-3	General/Other	Line 5 => average storage depth of 19 feet at its normal full-storage level => should be 18?	medium	Not consistent	Change 19 to 18 (See draft edits in modified Appendix D)	The average depth of the Recommended Plan was updated throughout.	Closed		
Joseph J. Martin	Real Estate	SFWMD	Appendix D Real Estate	D-3	General/Other	Line 10 => maybe incorrect language describing State Highway 70 as being upstream. Not consistent with language in main report.	medium	Not consistent	Need to address entire Project Description paragraph, get language from main report. (See edits in modified Appendix D)	The project description was updated based on revisions made to the Draft Project Operations Manual, Annex C.	Closed		
Joseph J. Martin	Real Estate	SFWMD	Appendix D Real Estate	D-5	General/Other	Line 11 => Add CR 721 as access road between SR 700/US 98 and SR 70 => east side of project	medium	Not Complete	Incomplete information regarding access. SR 721 connects SR700/US98 on the north to SR 70 on the south along the east side of the project.		Closed		
Joseph J. Martin	Real Estate	SFWMD	Appendix D Real Estate	D-8	General/Other	Line 9 => No Exhibit "C" or "B" for that matter is attached to Appendix D.	medium	Missing exhibits	in the draft document. If there is no letter the sentence should be deleted. If there is a letter i should be labeled Exhibit "B" as there is no "B"		Closed		
Joseph J. Martin	Real Estate	SFWMD		D-9	General/Other	Lines 12 through 20 => Drew's comments incorporated into draft.	medium	Drew's comments incorporated into draft.	presently.	Comment noted.	Closed		
Rebecca Elliott	Environmental	FDACS	ES	ES-6	General/Other	Memo Comment 2 - Draft LOSOM-like operations for the Recommended Plan increase low	high	Low LO stage evaluations are as important	Provide results for the Lake Okeechobee MFI	Figure 5-1 of the main report includes the full stage duration curve. Modeled results are available at	Closed - According to EIS additional future evaluations will be		
	Chemistry, Water Resources/Water Supply and CERP/RECOVER	, sved				LO stages during the driest times in the POS compared to FWOL. Evaluations for several los stage PMs were not apparent for review.		as high LO stage evaluations. Typical low stage or dry conditions performance measure results for projects associated with Lake Okeechobee regulation	Caloosahatchee Estuary MFL, LOSA Water Supply RECOVER Metric LOSA Duration — months of cutback, Lower East Coast Service Areas Water Supply-RECOVER metrics for Duration, Frequency and Severity. Provide a stage duration curve graphic for low Lake Okeechobee stage levels from 90% to 100% in the same format as the 0% to 10% graphic in Annex B Page 8.1-20.	ttp://ttppub.shwmd.gov/pub/mcbrown/LOCAR_local/pmg/	performed.		
Rebecca Elliott	Environmental Chemistry, Water Resources/Water Supply and CERP/RECOVER	FDACS	ES	E5-10	General/Other	Memo Comment 2 - Draft LOSOM-like operations for the Recommended Plan increase low LO stages during the driest times in the POS compared to FWOL. Evaluations for several los stage PMs were not apparent for review.		Lines 6-8 are not consistent with LOCAR Recommended Plan POS results when compared to FWOL.	Provide results for the Lake Okeechobee MFL, Caloosshatcher Estuary MFL, LOSA Water Supply RECOVER Metric LOSA Duration – months of cutback, Lower East Coast Service Areas Water Supply- RECOVER metrics for Duration, Frequency and Severity. Provide a stage duration curve graphic for low Lake Okeechobee stage levels from 90% to 100% in the same format as the 0% to 10% graphic in Annex B page 81-20	Table 6-11 was updated to remove Reduction in the last column header.	Closed - According to EIS additional future evaluations will be performed.		
Rebecca Elliott	Environmental Chemistry, Water Resources/Water Supply and CERP/RECOVER	FDACS	ES	ES-10 Table ES-6	General/Other	"Reduction in Cutbacks Compared to ECB" Column revision needed	medium	ECB" or change the % to reflect the column		Column header updated in Table 6-11 to Cutbacks Compared to ECB for consistency with Table ES-6.	Closed		
Rebecca Elliott	Environmental Chemistry, Water Resources/Water Supply and CERP/RECOVER	FDACS	ES	ES-11 lines 24 - 29	General/Other	The relationship of LOCAR to water sources for existing legal uses/users is complicated by the transfer of LO watershed source water and LO source water to the reservoir and the redistribution of the source water. More information is provided in the body of the report with most STOF Brighton Reservation water demands met by the reservoir in the Recommended Plan.	medium	LOCAR reduces water supply compoared to the FWOL		Revised ES with mention of model run with LOSOM, perhaps can be stated with more detail, tried to keep short for summary section. There is a reference to Annex B, could also reference the MDR report location	Closed		
Rebecca Elliott	Environmental Chemistry, Water Resources/Water Supply and CERP/RECOVER	FDACS	ES	E5-16 Lines 27 -	General/Other	Memo Comment 2 - Draft LOSOM-like operations for the recommended plan increase low LO stages during the driest times in the POS compared to FWOL Evaluations for several los stage PMs were not apparent for review.		Lines 6-8 are not consistent with LOCAR Recommended Plan POS results when compared to FWOL.	Provide results for the Lake Okeechobee MFL, Caloosahatchee Estuary MFL, LOSA Water Supply RECOVER Metric LOSA Duration – months of cutback, Lower East Coast Service Areas Water Supply- RECOVER metrics for Duration, Frequency and Severity. Provide a stage duration curve graphic for low Lake Okeechobee stage levels from 90% to 100% in the same format as the 0% to 10% graphic in Annex B page B.1-20	See response to row 24.	Closed - According to EIS additional future evaluations will be performed.		
Rebecca Elliott	Environmental	FDACS	Main Report - Section 1	1-9 end of 1.4 or	n General/Other	Navigation has not been included in the 1.4 Problems and Opportunities.	low	Navigation is a LO project purpose	Consider adding Navigation to the Problems and	d Navigation was not an opportunity sought for the Proposed Action and will not be added. Ancillary recreational benefits may be	Closed		
	Chemistry, Water Resources/Water Supply and			Problems and Opportunities					Opportunity Section	expected and are documented throughout the report.			
Rebecca Elliott	CERP/RECOVER Environmental Chemistry, Water Resources/Water Supply and	FDACS	Annex B - Part 1	B.1-7 Table B.1.1	General/Other	Navigation not included	low	Navigation is a LO project purpose	Consider adding Navigation	Edit made to table to include recreational navigation	Closed		
Rebecca Elliott	CERP/RECOVER Environmental Chemistry, Water Resources/Water Supply and	FDACS	Annex B - Part 1	B.1-9 Table B.1.4	Ecology	Water Supply for Fish and Wildlife in LO is not listed	medium	LO fish and wildlife water supply can also be impacted	Consider adding LO Fish and Wildlife to the table	e The table was updated to include Lake Okeechobee.	Closed		
Rebecca Elliott	CERP/RECOVER Environmental Chemistry, Water Resources/Water Supply and CERP/RECOVER	FDACS	Annex B - Part 1	B.1-9 Lines 9 - 14	General/Other	Memo Comment 4 - LO watershed flows into LO are a source of water for water supply	medium		Consider evaluating inflow volumes as a source of water subject to the Savings Clause if not already analyzed	The discussion of the water supply savings clause has been updated.	Closed - According to EIS additional future evaluations will be performed.		

Lake Okeechobee	Are Okeechobee Section 203 Government Agency Review August 21 through September 1, 2023  Area(s) of Review August 21 through September 1, 2023  Significance Suggested action to remedy /resolve											
Reviewer Nam	Area(s) of Experience	Reviewer Agency	Report Section	Page # Discipline	Comment	Significance of Concern		Suggested action to remedy /resolve concern	Response	Backcheck	2nd Response / 2nd Backcheck	
Rebecca Elliott	Environmental Chemistry, Water Resources/Water Supply and CERP/RECOVER	FDACS	Annex B - Part 1	B.1.11 Lines 9- General/Other 15	Memo Comment 5 - The LOCAR will transfer the LO watershed source water and LO source water to a reservoir. The LOCAR reservoir will be the source for most STOF Brighton Revenation water demands. Releases from the LOCAR reservoir will be available to meet all C&SF Project purposes and CERP's overarching objectives (page B.1-3).			Releases from the LOCAR reservoir are multi-	This should probably be verified by the modelers, but I believe the water supply assessments that demonstrate increased water I supplies and reduced water shortage frequency, severity, and duration and reduced water shortage cutback volumes include the	Closed		
Rebecca Elliott	Environmental Chemistry, Water Resources/Water Supply and CERP/RECOVER	FDACS	Annex B - Part 1	B.1.12	Memo Comments 1 - The various operational schedules used for modeling the planning conditions complicate water supply performance evaluations for comparisons between the conditions.	high	the LO regulatory schedule will be after the CEPP EAA Reservoir is completed,	consistent with LOCAR FWOL planning operations, perform a sensitivity run using CEPP is like operations for LCR1 to complete two		Closed - According to EIS additional future evaluations will be performed.		
Rebecca Elliott	Environmental Chemistry, Water Resources/Water Supply and CERP/RECOVER	FDACS	Annex B - Part 1		Memo Comment 3 - RECOVER WS-1 for LOSA is referenced as the performance measure used to evaluate LOCAR LOSA water supply but it is not clear which LOSA PM is being used.	medium	The RECOVER adopted WS-1 LOSA PM ha not been updated since 2005 and uses the SFWMM 2X2. LOSA WS PMs are now non-RECOVER individual updates for specific purposes using the RSM-BN model	and add Duration to the results.	"ECB condition, as quantified in RECOVER WS-1" was also replaced with "the LOSOM water supply PM suite"	Closed - According to EIS additional future evaluations will be performed.		
Rebecca Elliott	Environmental Chemistry, Water Resources/Water Supply and CERP/RECOVER	FDACS	Annex B - Part 1	30	These lines do not seem consistent with other information.	low	Hard to follow	with other information.	No change needed, this reads perfectly consistent with the data presented in Figure B 1-9	Closed		
Rebecca Elliott	Environmental Chemistry, Water Resources/Water Supply and CERP/RECOVER	FDACS	Annex B - Part 1	B.1.22	Memo Comment 2 - Draft LOSOM-like operations for the Recommended Plan increase low LO stages during the driest times in the POS compared to FWOL. Evaluations for several low stage PMs were not apparent for review.	high	as high LO stage evaluations. Typical low stage or dry conditions performance measure results for projects associated with Lake Okeechobee regulation		I have not seen any model outputs for MFL evaluations or quantifications for Lake O or Caloosahatchee MFLs. I have not seen an model outputs for evaluating water supply to the LEC service are either. The RECOVER metrics are in Table B.16. I'm not sure who creates the stage duration graphics. There are 0 to 100% charts shown.			
Rebecca Elliott	Environmental Chemistry, Water Resources/Water Supply and CERP/RECOVER	FDACS	Annex B - Part 1	thorugh 12	Memo Comment 2 - Draft LOSOM-like operations for the Recommended Plan increase low LO stages during the driest times in the POS compared to FWOL. Evaluations for several low stage PMs were not apparent for review.		as high LO stage evaluations. Typical low stage or dry conditions performance measure results for projects associated with Lake Okeechobee regulation	t Provide results for the Lake Okeechobee MFL, Caloosahatchee Estuary MFL, LOSA Water Supply, RECOVER Metric LOSA Duration – months of cutback, Lower East Coast Service Areas Water Supply-RECOVER metrics for Duration, Frequency and Severity. Provide a stage duration curve graphic for low Lake Okeechobee stage levels from 90% to 100% in the same format as the 0% to 10% graphic in Annex B page 81.20	Comment above applies.	Closed - According to EIS additional future evaluations will be performed.		
Rebecca Elliott	Environmental Chemistry, Water Resources/Water Supply and CERP/RECOVER	FDACS	Annex B - Part 1		Memo Comment 5 - The LOCAR will transfer the LO watershed source water and LO source water to a reservoir. The LOCAR reservoir will be the source for most STOF Brighton Recreation water demands. Releases from the LOCAR reservoir will be available to meet all C&SF Project purposes and CERP's overarching objectives (page 8.1-3).	high		Releases from the LOCAR reservoir are multi- purpose. Consider and incorporate the technica strategies needed to identify water for other water related needs.	While I am not aware of a quantification of the inflow volumes to Lake O, the model results demonstrate the additional project in educes the frequency and severity of water shortages and reduces water shortage cutback volumes for existing legal users of Lake O and LOSA in accordance with the Savings Clause.	Closed		
Rebecca Elliott	Environmental Chemistry, Water Resources/Water Supply and CERP/RECOVER	FDACS	Annex B - Part 2		The same comments apply to all information/sections that match comments provided for Annex B Part 1	high	The same basis apply to all information/sections that match comments provided for Annex B Part 1	The same suggested actions apply to all information/sections that match comments provided for Annex B Part 1	Agree. If changes are made, we will incorporate in the final draft.	Closed see backcheck response for Part 2		
Nimmy Jeyakumar	Regulatory Permitting, Compliance, Everglades Restoration	, SFWMD	Section 7 (7.4.1)		7.4.1Permits, Entitlements, and Certifications The Corps would obtain a WQC prior to advertising any construction contract This sentence needs to be reworded.		obtain WQC. I believe District is involved	Recommend rewording sentence to say- The District as the local sponsor will be obtaining the needed State CERPRA Permit from FDEP under Section 373.1502 and a Federal Section 404 permit prior to construction of project.		Closed		
Holly Andreotta	ESA, Permitting, Compliance, Everglades Restoration	SFWMD	C.1.1.	36	The Okeechobee Waterway is actually an Intercoastal Waterway (connecting different waterbodies, connecting Atlantic to Guif, coast to coast). Even Wikipedia has it wrong. The Atlantic and Guif Waterways are intracoastal Waterways (they continue along each coast, not connecting different waterbodies but running along the same waterbody, within the same coast).			as programme	Accepted changes as provided.	Yes to all.		
Holly Andreotta	ESA, Permitting, Compliance, Everglades Restoration		C.1.1.2	C.1-3, Line 27	suggest reword, see track changes in doc				Accepted changes as provided.	Yes to all.		
Holly Andreotta	Compliance, Everglades Restoration	SFWMD	C.1.1.5		suggest reword, see comment in doc				Accepted changes as provided.	Yes to all.		
Holly Andreotta	Compliance, Everglades Restoration	SFWMD	C.3.4	and 10-11, and 14	suggest reword, see comment and track changes in doc				Accepted changes as provided and update throughout as proposed.  There are subsections of "Effects on Special Advatis Sites." No changes were made on page 2.17. Proposed changes were made.	Yes to all.		
Holly Andreotta  Holly Andreotta	ESA, Permitting, Compliance, Everglades Restoration ESA, Permitting,	SFWMD	C.3.4	25, 34, 36 and page C.3-18, Line 7	suggest reword, see track changes in doc				These are subsections of "Effects on Special Aquatic Sites." No changes were made on page 3-17. Proposed changes were made to add "Effect on" to Threatened and Endangered Species."  Comment has been addressed.	Yes to all.  Yes to all.		
nony Anureotta	ESA, Permitting, Compliance, Everglades Restoration	JI WIVID		C.3-10, Lines 1 <sup>-3</sup>	Annual II II III				VOLUMENT HAS DEET BUILTESSEU.			

Lake Okeechobee S	Section 203 Government Ag			ber 1, 2023								
Reviewer Nam	Area(s) of e Experience	Reviewer Agency	Report Section	Page #	Discipline	Comment	Significance of Concern	Basis of Concern	Suggested action to remedy /resolve concern	Response	Backcheck	2nd Response / 2nd Backcheck
Holly Andreotta	ESA, Permitting,	SFWMD	C.3.4	C.3-18, Lines 12		see comment in doc, hope we get to review draft BO	or concern	Dasis of Concern	Concern	Comment noted.	Yes to all.	Ziiu nespolise / Ziiu backclieck
	Compliance,			14								
	Everglades Restoration											
Holly Andreotta		SFWMD	C.3.4	C.3-20		suggest reword, see comment in doc				Updated to "Restoration of Lake Okeechobee Watershed hydrology"	Yes to all.	
	Compliance, Everglades Restoration											
Kristin Larson Kristin Larson	water quality, ecology water quality, ecology		ES 5	ES-12	General/Other General/Other	Change "black bail" to "black rail" on line 10 Change "black bail" to "black rail" on line 34				updated to black rail updated to black rail	Yes to All Yes to All	+
Kristin Larson	water quality, ecology		ES	ES-12		Remove "not" from line 40 (unless intended as is)				"not" removed	Yes to All	
Kristin Larson	water quality, ecology	SFWMD	ES	ES-2	General/Other	There is no Figure E1-1 (intend to add ES-1 as Brighton Reservation and then "Figure ES-1" is				figure names referenced are updated	Yes to All	
Kristin Larson	water quality, ecology	SFWMD	ES	ES-2	General/Other	"Figure ES-2" since you have Figure ES-3?) Add "(Figure ES-1)" to line 2 (similar map referred to as Study Area on 1-3)				added figure refernce	Yes to All	
Kristin Larson	water quality, ecology	SFWMD	ES	ES-5	General/Other	Change "Figure ES-3" to "Figure ES-2" (unless another figure is added)				updated figure name/label	Yes to All	
Kristin Larson	water quality, ecology	SFWMD	ES	ES-6 et al.		Since the District is converting and will be publishing water measurements in NAVD88 in 2024, why not present the measurements in the report to the ASA(CW) in NAVD88? (topic is				Language from Section 6 was carried forward as a footnote.	Yes to All	
						addressed for the FS in 6-39 line 40)						
Kristin Larson Kristin Larson	water quality, ecology water quality, ecology		4	1		Line 20 states in error that the pump stations are named PS-1 and PS-2 in Figure 6-1 Change "provide and account" to "provides and accounts" on line 15			+	reference to pump stations removed text updated	Yes to All Yes to All	_
Kristin Larson	water quality, ecology	SFWMD	4	13	General/Other	Change "provide" to "provides" on line 1				text updated	Yes to All	
Kristin Larson Kristin Larson	water quality, ecology water quality, ecology		4	19		Change "3Environmental" to "Environmental" on line 1 Change "Table 4-34" to Table 4-21" on line 4				"3" deleted table numbering corrected	Yes to All Yes to All	
Kristin Larson	water quality, ecology	SFWMD	5	1	General/Other	Change "40" to "The 40" in line 20				"the" added	Yes to All	
Kristin Larson Kristin Larson	water quality, ecology		6	4	General/Other	The PS-1 and PS-2 pump stations are not lebeled in Figure 6-1 as stated in line 2					Yes to All Yes to All	
Kristin Larson	water quality, ecology water quality, ecology		6	18		Change "Figure 6-1" to "Figure 6-2" on line 2 Change "Table 6-11" to "Table 6-10" on line 23					Yes to All	
Kristin Larson	water quality, ecology	SFWMD	6	20		Change "(xv))" to "(xv)" in line 27				")" removed	Yes to All	
Kristin Larson Kristin Larson	water quality, ecology water quality, ecology	SFWMD	D.2	2		Add intended missing word before "referred" on line 7  Remove "a" after "water" in line 21				indication of a reference word/phrase has been removed "a" removed	Yes to All Yes to All	
Kristin Larson	water quality, ecology	SFWMD	D.2	3	General/Other	Change "Figure D-34" to "Figure D-3" in line 2				figure name updated	Yes to All	
Kristin Larson Kristin Larson	water quality, ecology water quality, ecology		D.3 D.3	4		Change "Figure D-5" to "Figure D-4" in line 2 Line 26: What type of manner to discourage vandalism is in mind? Locked gates?			+	figure name updated  Text was updated to "Water stage measuring devices will be affixed to a platform in a manner to discourage vandalism using	Yes to All Yes to All	+
										hardened cases and natural or unnatural intrusions (e.g., inclement weather and animals)"		
Kristin Larson	water quality, ecology	SFWMD	D.3	4 and 5		The sampling frequency for surface water stages "will likely be 15 minutes" - line 12, pg. 4, while line 3 on pg. 5 states "at least 15 minutes"; same is true for groundwater, rain and			Combine to something like "at least and likely 15 minutes" or choose one for both sections	lupdated to "at least and likely 15 minutes"	Yes to All	
						gate positions			or choose one for both sections			
Kristin Larson	water quality, ecology		D.3	5		Change "QA/QC'ed" to "QA/QC-ed" on line 28			<u> </u>	Changed "QA/QC'ed" to "QA/QC-ed"	Yes to All	
Kristin Larson Kristin Larson	water quality, ecology water quality, ecology		D.3 D.3	7	General/Other	Add "training logs must be provided" on line 29 Add missing word after "sections" on line 10			<u> </u>		Yes to All Yes to All	<u> </u>
Kristin Larson	water quality, ecology	SFWMD	D.3	7	General/Other	Add references to D.3.13-D.3.15; D.3.17				References added to these sections to FDEP's QA rule and associated SOPs.	Yes to All	
Kristin Larson Kristin Larson	water quality, ecology water quality, ecology		E	7		Decrease font size on the first row of Table E-1 on line 14 Change "refer" to "reference" on line 12			The word "reference" (and "see") is not needed	size updated  Changed "refer" to "reference" on line 12. Removed "see" and "reference" when designating figures or tables	Yes to All Yes to All	+
	,,								in the parenthesis designating Figures and			
									Tables and could be removed. Some times either word is not used (E-16 line 17)			
Kristin Larson	water quality, ecology	SFWMD	E	7	General/Other	Decrease font size under Table E-1 on lines 15 and 16			enter word is not used to time 17	size updated	Yes to All	
Kristin Larson Kristin Larson	water quality, ecology	SFWMD	E	9		Decrease font size under Table E-4 on lines 15 and 16 Change "ft" to "feet (ft)" on line 19 and "feet" to "ft" on line 20				size updated updated	Yes to All Yes to All	
Kristin Larson	water quality, ecology water quality, ecology		E	26		Change "Hus" to "HUs" in the fifth row in Table E-12 on line 10				updated	Yes to All	
Kristin Larson	water quality, ecology	SFWMD	E	34	General/Other	Change "Figure E-7" to "Figure E-7)." on line 9				added ")"	Yes to All	
Suelynn Kirkland, P.F.	Civil Engineer, Water : Resources - Reviewed	SFWMD	Annex C.3.1.2	C-4	Engineering	Last sentence. Remove reference to optimum stage and instead just provide the operating range.	medium	Stating as an operating range is more appropriate. Move away from using	Replace last sentence with "S-65E, together with S-65EX1, in so far as possible normally operates	R. Sciortino: Text in this section has been revised to address this comment.	YES	
1.2	from Water Manger							'optimum'.	to maintain headwater stage between 19.6 to			
	Perspective								20.0 feet NAVD through automated controls."			
Suelynn Kirkland,	Civil Engineer, Water	SFWMD	Annex C.3.1.3	C-5	Engineering	First paragraph, second sentence. Replace "agricultural releases" with "water supply	low	Better description of the releases.	Replace agricultural with water supply.	R. Sciortino: Text in this section has been revised to address this comment.	YES	
P.E.	Resources - Reviewed					releases"						
	from Water Manger Perspective											
Suelynn Kirkland,	Civil Engineer, Water	SFWMD	Annex C.3.1.3	C-5		Second Paragraph. Remove reference to optimum stage and instead just provide the	medium	Stating as an operating range is more		R. Sciortino: Text in this section has been revised to address this comment.	YES	
P.E.	Resources - Reviewed from Water Manger					operating range; reference that S82 works with not only S83 but also S83X.		appropriate. Move away from using optimum stage and reference that it work	S-83 and S-83X, in so far as possible normally operates to maintain headwater stage between			
	Perspective							with other structures as done in other	30.6 to 31.4 feet NAVD through automated			
Suelynn Kirkland,	Civil Engineer, Water	SFWMD	Annex C.3.1.3	C-5	Engineering	Last Paragraph under S-83 & S-83X. Remove reference to optimum stage and instead just	medium	Stating as an operating range is more	controls.  Replace last sentence with "S-83, together with	R. Sciortino: Text in this section has been revised to address this comment.	YES	
P.E.	Resources - Reviewed					provide the operating range; and add the high and low ranges.		appropriate. Move away from using	S-83X and S-82, in so far as possible normally			
	from Water Manger Perspective							optimum stage. Specify the normal range versus wet and dry conditions.	operates to maintain headwater stage between 30.6 to 31.0 feet NAVD through automated			
								,	controls. During dry conditions, the operating			
									range may be raised by 0.2 feet to maintain a range of 30.8 to 31.2 feet NAVD. During very			
									wet conditions, the operating range may be			
									lowered by 0.2 feet to maintain a range of 30.4			
Suelynn Kirkland,	Civil Engineer, Water	SFWMD	Annex C.3.1.3	C-6	Engineering	Last Paragraph under S-84 & S-84X. Remove reference to optimum stage and instead just	medium	Stating as an operating range is more	to 30.8 feet NAVD."  Replace last sentence with "S-84, together with	R. Sciortino: Text in this section has been revised to address this comment.	YES	
P.E.	Resources - Reviewed					provide the operating range		appropriate. Move away from using	S-84X, in so far as possible normally operates to			
1	from Water Manger Perspective							optimum stage.	maintain headwater stage between 23.1 to 24.0 feet NAVD through automated controls.			
	·											
Suelynn Kirkland, P.F.	Civil Engineer, Water Resources - Reviewed	SFWMD	Annex C.3.2	C-6		Second Paragraph. What will be the capacity of the two reservoir outflow culverts currently referenced as CU-1A and CU-2 as well as any emergency overflow?	high	Need to understand the intended and potential outflow	Add the capacity of the outflow culverts and any emergency overflow in the text of this section.	R. Sciortino: Text in this section has been revised to address this comment.	YES	
1	from Water Manger								ocher orchion in the text of this section.			
Suelynn Kirkland,	Perspective Civil Engineer, Water	SEWIND	Annex C.3.2	C-6	Engineering	list under Paragraph 3, Item 2, Rased on the reservoir full stone being 51.7 feet \$10.00	high	The math doesn't add up for growing into	Provide details on the bottom stage of the	R. Sciortino: The ground surface elevation in the reservoir varies from about 26 to 41 ft NAVD88, with the higher ground	VES	
P.E.	Resources - Reviewed	SEMINID	Ailliex C.3.2	C-6		List under Paragraph 3, Item 2. Based on the reservoir full stage being 51.7 feet NAVD and the reservoir having average of about 19.0 feet of storage (18.8 and 19.0 feet were both	iligii	the reservoir.	reservoir as well as any limitations/constraints	elevations in the north and the lower ground elevations in the south. Figure C-4 in the updated DPOM in Annex C shows the	163	
	from Water Manger					referenced in the documents) this would indicate the empty stage of the reservoir is 32.9			such as effective storage, etc. that may be	variation in ground surface elevation across the reservoir. Also, text has been added to Filling Method #2 to explain that under		
	Perspective					feet NAVD. This section indicates gravity flow into the reservoir, however the high end of the operating range is normally 31.0 feet NAVD, up to 31.2 feet NAVD in dry conditions to			applicable. Describe how gravity inflow is possible.	this method water conveyed to the reservoir would be stored mostly within the southern portions of each reservoir cell.		
						conserve water.						
Suelynn Kirkland, P.F.	Civil Engineer, Water : Resources - Reviewed	SFWMD	Annex C.3.2.1	C-8		First Bullet. Is the entire facility offline if the DDS-1 gates are closed during reservoir dewatering/maintenance? If not, describe how the remaining operational cell would	high		f Add details to the document describing the operations for the scenario of one of the cells	R. Sciortino: Text has been added to the 5th bullet under C.3.2.1 to explain in general terms about the limitations to reservoir operations when DDS-1 is closed and one of the reservoir cells is taken out of service.	YES	
	from Water Manger					operate.		closed.	being offline and how (if) the rest of the project	Text has been added under C.13.3 that provides some details of how the reservoir would operate in the event either one of its		
1	Perspective								will function to move water through the system and any additional limitations or constraints	cells must be taken out of service.		
									under this scenario.			
Suelynn Kirkland,	Civil Engineer, Water Resources - Reviewed	SFWMD	Annex C.3.2.1	C-8	Engineering	Second Bullet. What analysis was performed to demonstrate that the drawdown at PS-2 will not affect flood control operations of S83/S83X? Specifically, that the project	high	Potential impact to flood control operations at S83/S83X.	Provide results of analysis or reference to the		YES, but would like SFWMD H&H to review the results.	
r.c.	from Water Manger					operations will not further limit S-83/S-83X gate operations due to increased MAGO impacts		operations at 202/283A.	document describing the analysis.	condition in C-41A, when PS-2 is pumping at its max design pumping rate of 1,500 cfs.		
Sugher - Milit	Perspective	CENANAD	Annoy C 4 3	C 13		from a lower tailwater due to drawdown when pumping.	low	Deference to Labor Constitution	Varify and correct if	B. Calcultura. This contains has been deleted from 2.4.3 should be seen that the second secon	VEC	1
Suelynn Kirkland, P.E.	Civil Engineer, Water Resources - Reviewed	5FWMD	Annex C.4.2	C-13	General/Other	Last sentence. Is this sentence meant to reference Lake Okeechobee and EAA SOM, or is it meant to reference the SOM being discussed in the section - Kissimmee River - Lake	IOW	Reference to Lake O and EAA instead of Kissimmee River and Lake Istokpoga	verify and correct if needed.	R. Scioritno: This sentence has been deleted from C.4.2, since it does not belong in C.4.2. A similar sentence is included at the end of C.4.1, and has been kept in C.4.1, since C.4.1 is the appropriate location for this sentence.	TES	
	from Water Manger					Istokpoga Basin SOM?		appears to possibly be out of place.				
Suelynn Kirkland,	Perspective Civil Engineer, Water	SFWMD	Annex C.7.1.1	C-15	Engineering	Item 4. Can also deliver to the C-41A downstream of S-83.	low	Missing delivery to C-414 downstream of	S-Add that can also deliver to the C-41A	R. Sciortino: Text in this section has been revised to address this comment.	YES	+
P.E.	Resources - Reviewed							83.	downstream of S83. This can be done by	The second has been resided to discuss and confinents	- <del></del>	
1	from Water Manger								delivery upstream of S-83 and flowing through S-			
	Perspective								83, or by delivering downstream of S-83 (between S-83 and S-84).			
Suelynn Kirkland,	Civil Engineer, Water	SFWMD	Annex C.8	C-17			high		Add project specific details that may need to be	R. Sciortino: C.8 has been subdivided into C.8.1 and C.8.2, with additional text added to descibe pre-storm and storm operations.	YES	
P.E.	Resources - Reviewed from Water Manger					general pre-storm drawdown.		the project.	considered for pre-storm. Is there a maximum rate of drawdown? Is there a pre-storm level for	J-Tech recommends that C.8 and its sections be refined with SFWMD's input during the PED phase of the project, in coordination with the finalization of the project design.		
	Perspective								significant events?			

Lake Okeechobee S	Arca(s) of Povious	gust 21 through Septembe	er 1, 2023		Signif	icance	Suggested action to remedy /resolve			
Reviewer Nam	Area(s) of Reviewer Experience Agency	Report Section	Page # D	iscipline	Comment of Co	icance   Basis of Concern	Suggested action to remedy /resolve concern	Response	Backcheck	2nd Response / 2nd Backcheck
Suelynn Kirkland, P.E.	Civil Engineer, Water Resources - Reviewed from Water Manger Perspective	Annex C.18	C-20 Engi	neering	Second Paragraph, Last Sentence. Specifies that the pump stations will communicate through SFWMID's Loggernet telemetry network. Loggernet is monitoring only. There is no control via Loggernet. Need to be able to remotely operate from the Operations Control Center.	If Loggernet is specified and used, there will be no ability for remote operations from the SFWMD Operations Control Center in 81 in West Palm Beach. Need ability for remote operations of all jumps and structures associated with the inflow and outflow and movement of water through the project features.	Change reference from Loggernet to Motorola, or remove reference to the type of RTU here, such as " through SFWMD's telemetry network."	R. Sciortino: Text in this section has been revised to address this comment.	YES	
Suelynn Kirkland, P.E.	Civil Engineer, Water Sevures - Reviewed from Water Manger Perspective	6.1.1	6-4 Engi	neering	Paragraph 3, Second Sentence. This sentence indicates the seepage pump station would receive runoff from adjacent farms and C-414 to relieve flooding in the event of a prolonged power outage. Is this the intent of the seepage pump station? Does it improve flood damage reduction for the surrounding offsite areas, does it replace flood damage reduction features that are being removed as a result of the project?	A seepage pump station associated with a project is typically intended to mitigate and return any seepage associated with the project to avoid offsite impacts. This section indicates the intent of the seepage pump station is to receive runoff.		R. Sciortho: The seepage pump station's function is to pump seepage water from the reservoir collected in the perimeter (seepage) canal back into reservoir, to manage seepage losses from the reservoir as well as maintain the stage in Reach 7 of the perimeter canal at its control elevation. The seepage pump station is not designed or intended to be a stormwater/flood protection pump station. This paragraph (last paragraph of 6.1.1) has been removed from Section 6.1.1. The 4th paragraph under 6.1.1 has been revised to explain the purpose of the seepage pump station back-up generator.	YES	
Suelynn Kirkland, P.E.	Civil Engineer, Water Resources - Reviewed from Water Manger Perspective	6.1.1.2	6-6 Engi	neering	This section indicates S-83 may need relocation, but does not reference capacity of S-83 replacement and does not reference the replacement and increased size of S-84 that is described in the Draft Operations Plan. S-83 relocation was not referenced in the Draft operation plan and does not include details here as to the capacity.	Understanding the intended structures to be replaced, their design capacities and operations, and impacts to existing remaining structures.	need replacement and their capacities, and be consistent between the Feasibility Report and the Draft Operations Plan. Also provide analysis that shows project operations will not affect flood control operations by imposing increased	subsection 6.1.1.2. Therefore, this paragraph about potentially relocating S-38 has been revised and moved to be under its own subsection 6.1.1.3. The C-41 conveyance improvements are intended to increase the flow capacity of C-41A downstream of S-83, in order to allow for LOCAR to discharge at a max rate of 1,500 Cfs during PMP events and smaller storm events. When the C-41A	yes	
Jordan Tedio	Policy and Permitting FDEP	Section 203 Study, Executive Summary	ES-10 Wat	er Quality	Line 11 inidcates water quality improvements, but lines 12-14 indicate a small increase in average phosphorus load to the lake. This section is titled Other Benefits and should describe the ancillary water quality improvements. In accordance with the TMDL for Lake Okeechobee, the project cannot increase loading to the Lake. Annex I conclusion says increases in load are smaller than the increased flow and do not increase P loads to the lake.	compliance with TMDL	Replace sentences about loading with description of ancillary benefits for water quality by reducing high lake stages. If last sentence is kept, is should state "will not significantly affect phosphorus loads to the lake." Provide additional clarification that what appears to be a small increase in loading is from water that is being recirculated and increases in load are smaller than the increased flow. Need to clear up "increased loading" and recirculation of water. Would recirculation of water be considered an increase in flow? Does this account for water being "removed" from the Lake and the settling in the reservoir before returning to the lake? Needs to be clear this project is not contributing to increased loading to Lake O which has a TMDL.		Closed	
Jordan Tedio	Policy and Permitting FDEP	Section 203 Study	1-2, 6-29 Wate	er Quality	Page 1-2, Line 23-25 and Page 6-29, Line 18-20. These statements should be edits to be more accurate about what BMAPs may provide.	accuracy	Page 1-2: Line 24 could be revised to say"to help meet' Last sentence in Line 25 should be removed. Same edits for page 6-29.	The wording in these two sections was revised.	Closed	
Jordan Tedio	Policy and Permitting FDEP	Section 203 Study	5-19, 6-23, 6-28, Wat 6-47	er Quality	Table 5-9, Table 6-12, Table 6-14, Section 6.8.4: text states water quality improvements not expected to be affected, but then describes increased loads. In accordance with the TMDL for take Okechobee, the project cannot increase loading to the Lake. Annex I conclusion says increases in load are smaller than the increased flow and do not increase P loads to the lake.	compliance with TMDL	Provide additional clarification that what appears to be a small increase in loading is from water that is being recirculated and increases in load are smaller than the increased flow. Need to clear up "increased loading" and recirculation of water. Would recirculation of water be considered an increase in flow? Does this account for water being "removed" from the Lake and the settling in the reservoir before returning to the lake? Needs to be clear this project is not contributing to increased loading to Lake O which has a TMDL.		Closed	
Jordan Tedio		Section 203 Study	6-39 Polic		The text described DEP's review as it related to water quality. 373.1502 F.S. has other reasonable assurance requirements.		from 373.1502:  1.The project component will achieve the design objectives set forth in the detailed design documents submitted as part of the application.  2. State water quality standards, including water quality criteria and moderating provisions will be met. Under no circumstances shall the project component cause or contribute to violation of state water quality standards.  3. Discharges from the project component will not pose a serious danger to public health, safety, or welfare.  4. Any impacts to wetlands or threatened or endangered species resulting from implementation of the project component will be avoided, minimized, and mitigated, as appropriate.		Closed	
Jordan Tedio	Policy and Permitting FDEP	Section 203 Study	7-2 Police	:y	Lines 21-23: Does not include DEP as cooperating agency, but DEP responded in agreement on May 24, 2023	omission of DEP as Cooperating Agency	revised to include DEP agreed.	DEP was added to this list.	Closed	

Lake Okeechobee S	ection 203 Government Ager		ust 21 through Septembe	er 1, 2023			c: .:c:					
Reviewer Name		Reviewer Agency	Report Section	Page #	Discipline	Comment	Significance of Concern		Suggested action to remedy /resolve concern	Response	Backcheck	2nd Response / 2nd Backcheck
Jordan Tedio	Policy and Permitting FD	DEP	AnnexT	1-5		Discussion and Conclusions need more clarity about "increased loading" and recirculation of water - how would recirculation lead to increased loading? There will be some settling in the reservoir.	high	compliance TMDL	Provide additional clarification that what appea to be a small increase in loading is from water that is being recirculated and increases in load are smaller than the increased flow. Need to clear up "increased loading" and recirculation o water. Would recirculation of water be considered an increase in flow? Does this account for water being "removed" from the Lake and the settling in the reservoir before returning to the lake? Is there a consideration for runoff contributions between reservoir and the lake? Needs to be clear this project is not contributing to increased loading to Lake O which has a TMDL.	Clarification was added to the conclusion.	Closed	
Jordan Tedio	Policy and Permitting FD	DEP	Section 203 Study	7-2	General/Other	References to Appendix A of EIS seem incorrect	low	typo	revise to provide correct refernces to FS not EIS	Appendix A of the EIS is the correct appendix to reference. Appendix A of the EIS has copies of the agency coordination and publi outreach documents; those public outreach documents are not included as an appendix to the Section 203 Study document.	ic Closed	
Jordan Tedio Jordan Tedio	Policy and Permitting FD Policy and Permitting FD		Annex C Annex C	C-4 C-7		Typo - S-68E should be 65-E In Figure C-3, "J" in the legend should be corrected to "S-84+"	low	typo typo	In Figure C-3, "J" in the legend should be	updated text Figure updated	Closed Closed	
Jordan Tedio	Policy and Permitting FD	DEP	Annex C	C-9 and		Typo in Headers	low	typo	corrected to "S-84+"  Correct header from Annex H to Annex C	header updated	Closed	
				throughout	·			11 21 272 552 5		· ·		
Jordan Tedio	Policy and Permitting FD	DEP	Annex C	C-14		Last sentence of section C.5.1 could include better detail about 373.1502 F.S. requirements.	medium	compliance with 373.1502 F.S.	373. 1502 F.S. states "State water quality standards, including water quality criteria and moderating provisions, will be met. Under no circumstances shall the project component cause or contribute to violation of state water quality standards."	language added	Closed	
Jordan Tedio Jordan Tedio	Policy and Permitting FD Policy and Permitting FD		Annex C Annex I	C-14 1-2		Typo in C.6 where S-83+ should be S-84+ a constant settling rate is mentioned but does not include a reference	low	typo understanding assumptions for model	Typo in C.6 where S-83+ should be S-84+ include reference for how the settling rate was	updated text  LAKE OKEECHOBEE WATERSHED RESTORATION PROJECT PHOSPHORUS LOADING SPREADSHEET MODEL - PLSM (Thomas, 2018)	Closed Closed	
Jordan Tedio	Policy and Permitting FD	DEP	Annex I	1-2	Water Quality	Table I-1: FWO line should have a blank cell for Percent Difference from FWO column (	low	typo	determined Table I-1: FWO line should have a blank cell for	pg. 11	Closed	
						difference is N/A)			Percent Difference from FWO column ( difference is N/A)			
Jordan Tedio	Policy and Permitting FD	DEP	Annex I	1-3		Lines 8-9 describe an increase in flow. Please clarify, if TP load calculations did not include Lake O sub-basin, why is the TP increase attributed to water recycled from Lake O only? Would runoff from the Lake O sub-basin also be a cause of the increase?	medium	compliance with TMDL	Need to clear up "increased loading" and recirculation of water as stated in above comments and provide any additional clarification about runoff.	Clarification was added to the conclusion.	Ciosed	
Jordan Tedio	Policy and Permitting FD	DEP	Annex D	D.2-2	Water Quality	Should clarify that the state sets WQ criteria consistent with the Clean Water Act - criteria is not defined in the CWA.	medium	clarification		The text was revised as recommended.	Closed	
Jordan Tedio	Policy and Permitting FD	DEP	Annex I	1-4	Water Quality	Figure I-3: text is not clear/legible due to font size of numbers	low	legibility	format Figure to better read numbers on bar	Figure updated	Closed	
Jordan Tedio	Policy and Permitting FD	DEP	Appendix C	C.1-58	Water Quality	Line 12-13: provide more specifics to the reference to EPA 1997	low	reference	graph Line 12-13: provide more specifics to the	Text was added to include "Air-borne mercury is deposited through precipitation and accumulates in the aquatic food web (EPA	Closed	
Jordan Tedio	Policy and Permitting FD	DEP	Annex D	D.2-2	Water Quality	Unclear sentence: Surface Water Monitoring	low	clarification	reference to EPA 1997 delete "will not be negatively impacted by the	1997)." Julianne provided an edit similar to what was suggested	Closed	
						The goal of surface water quality monitoring is to ensure that surface water quality released from the reservoir will not be negatively impacted by the Project and is in compliance with applicable state and federal water quality standards.			Project and"			
Steve Krupa, PG	Seepage, Groundwater-SFI Surface Water Interactions, Groundwater Flow	FWMD	Appendix A Engineering	A.7-2	Engineering	Makes reference to J-Tech Report May and June 2023 and then August 2023	Low	Would like to see report to see what wor was done.	k Key reports should be an Appendix.	D. Paiko: The May/June investigation was included in Annex B-1, and the supplemental borings will be added as an update to tha report for a future iteration of this report.	tt Comment Closed.	
Steve Krupa, PG	Seepage, Groundwater-SFI Surface Water Interactions, Groundwater Flow	FWMD	Appendix A Engineering	A.8-10	Modeling	Seepage values seem very low for a 1 mile length using a 2D slice model	high	Was there any sensisivty analsyis conducted on the K values to see the ranges of discharges?	Might be best to have a meeting versus a back and forth response	D. Paiko: Ranges with sensitivity analyses are being performed by the 3D seepage team. They will also be provided in the next draft of the report	Comment Closed.	
Steve Krupa, PG	Seepage, Groundwater-SFN Surface Water Interactions, Groundwater Flow	FWMD	Appendix A Engineering	A.8-15		Statement "Based on the investigation and review of past geotechnical reports, it appears that sandy materials are acceptable for embankment construction and are readily available onsite". How is this going to store water if the sand content is high?	high	Inconistances between sections, concerning if the center of the reservoir has a high sand content	Might be best to have a meeting versus a back and forth response	D. Paiko: The sandy materials are present near the surface where borrow materials will be gathered. There will be some seepage loss throught the bottom, but there is also lower hydraulic conductivity units deeper into the profile in most of the explorations performed.		
Steve Krupa, PG	Seepage, Groundwater-SFI Surface Water Interactions, Groundwater Flow	FWMD	Appendix A Engineering	A.8.7-1 and A.8 15		2D- Cross Section Plots: How come the eqipotential lines within the aquifer all disappear on the rapid drawdown and cicular failures plots versus the regular analysis?	medium	Does not seem right, equipotential lines should still be there but maybe more flatened.	Might be best to have a meeting versus a back and forth response	D. Paiko: In the rapid drawdown condition, you no longer have a flow path from a reservoir pool to the downstream toe. We made an extreme assumption that the reservoir goes from full to drained in 24 hours to show the reservoir remains stable in that extreme case. We are happy to provide a demonstration of the model, if needed, but we believe the rapid drawdown equipotential lines are correct as shown.	Comment Closed.	
Steve Krupa, PG	Seepage, Groundwater-SFI Surface Water Interactions, Groundwater Flow	FWMD	Appendix A Engineering			Non Calibrated Steady State Model. This is a little concerning that this is so far along with out a calibrated model with actual field infiltration parameters. This could have a impact on the overall cost of infastructure and operations.		The 3D groundwater models were not calibrated due to schedule and 3D data constraints. It is recommended for the design phase that a time varying 3D groundwater model	Might be best to have a meeting versus a back and forth response. No reference to other District Water Farm investgations or their results. References are listed below.	M. Loinaz. We concur that the model should be calibrated to gain more confidence in the simulated water table, which is key to estimating the volume and direction of seepage. To calibrate a model, two necessary items need to be in place, one is the availability of groundwater level measurements in the area of interest and second, a suitable schedule that allows for developing a preferably integrated model that accounts for the critical water budget components that impact the water table. The schedule should provide for at least six months to one year for development and calibration of a time varying simulation period that includes wet and dry season conditions. Groundwater measurements near the project site are isolated to the few recent piezometer installations by Irech with minimal available readings. Recommendations for the PED phase of the project include groundwater monitoring during the wet and dry season, and development of a calibrated, or at a minimum, a verified model if groundwater monitoring will be limited and not enough data is available for a full model calibration.	3	
Steve Krupa, PG	Seepage, Groundwater-SF	FWMD	Appendix A Engineering	A.9.1	Modeling	Stated in the report says the 3-D Model was used to evluate the following seepage impacts:			in Might be best to have a meeting versus a back		Comment Closed.	
	Surface Water Interactions, Groundwater Flow					<ol> <li>1.) • The amount of flow from the reservoir due to seepage.2.) • The amount of flow that is collected by the seepage management canal (i. a, the Project perimeter canal), 3.) • The effectiveness of various seepage control elevations in the perimeter canal), 4.) • The amount of unrecoverable seepage, if any, that migrates to surrounding areas, and 5.) • The effect of any unrecoverable seepage on groundwater levels in the surrounding areas.</li> </ol>		column D. If the results are there I need I have them pointed out to me. Was the co off wall simulated in the 3-D model? Line 28 in this SS indicates low seepage value: in the canal in the 2-D model also low in the 3D model.	at .	Items 1, 2 and 4 are addressed in Table A.9.3-2 and Table A.9.3-3.  Item 5 is addressed in Figure A.9.3-1 (i.e., it shows the resulting head difference with-vs. without-project with optimized elevations).  For item 3, Table A.9.2-6 shows the initial stages and Table A.9.3-1 shows the optimized stages. The differences between the stage iterations to reach the optimized stages were not quantified in the report, i.e., only the optimized results are shown. The differences in the seepage estimates between initial versus optimized can be added to the report. In general, the project results in a net drawdown which is lower with the optimized stages than the initial control elevations.  The cut-off wall was included and simulated in all model simulations.  Please provide clarification on the last sentence of the comment if a response is needed for this item ("Line 28 in this SS indicates low seepage values in the canal in the 2-D model also low in the 3D model.").	s	
Steve Krupa, PG	Seepage, Groundwater-SF Surface Water	FWMD				Data Not Used in Model - Not Used or Referenced	high	the Caulkins Water Farm Pilot Project -	Should review these reports to look at the impact from Phase I and II Calukins project and	D. Paiko: Reports received - thank you	Comment Closed.	References to the reports were added. Appendix A.7
Steve Krupa, PG	Interactions, Groundwater Flow Seepage, Groundwater-SFI Surface Water Interactions, Groundwater Flow	FWMD				Data Not Used in Model - Not Used or Referenced	high	First Annual Report, Martin County, Florida. 2015 SFWMD WS-49 Hydrogeology of the Caulkins Water Farm Project Martin County, Florida Technical Publication July 2019	associated values  Should review these reports to look at the impact from Phase I and II Calukins project and associated values	D. Paiko: Reports received - thank you	Comment Closed.	
Zhongwei Li		FWMD	Annex A-2.6			The memo provided some needed information but still is brief. Although lots of the information could be located in the model files, for documentation purposes, more information should be added in the technical memo.				Additional content has been added to Anex A-2.6 to address this comment.	Comment Closed.	

Lake Okeechobee			August 21 through September 1, 2023						
Reviewer Nam	Area(s) of Experience	Reviewer Agency		Comment	Significance of Concern	Suggested action to remedy /resolve concern	Response	Backcheck	2nd Response / 2nd Backcheck
Zhongwei Li	Seepage modeling	SFWMD	Annex A-2.6	In the memo the NOAA Atlas 14 rainfall depths in the area are mentioned, the SFWMD rainfall temporary distribution was mentioned. The plots of rainfall temporary distribution for 10-yr and 100-yr storm should be added to the memo as references since this is a storm event simulation.	or concern		The temporal rainfall distribution has been added to memo. See Figure 2.	Comment Closed.	in response, and sections.
Zhongwei Li	Seepage modeling	SFWMD		SS as was set to have constant inflow of 3,400 cfs for 10-yr and 4,150 cfs for 100-yr storm. These numbers are different from what the SFWMD Structure Atlas shows (max flow at S83 and S83X is 48305c), and what's recommended to the LOCAR Dam Breach 2D RAS model (design discharge is 5670 cfs, max discharge is 9000 cfs). Please provide the reference for the values applied in the 1-D RAS model. The same comments apply to 5-65E and 5-84.			The design flows of 5670 cfs and 9000 cfs are for the S-84 structure, the S83 structure flows are 3,830 and 4,150 cfs. The 3,400 cfs will be revised to 3,830 cfs for the 10-year storm and the 4,150 cfs will remain the same for the 100-year storm (see January 1958 USACE publication, Canal 41-A Hydraulic Design Computations Part II Supplement 7).	Comment Closed.	
Zhongwei Li	Seepage modeling	SFWMD		Lake Okeechobee stage was set to be constant at 18.0 ft NAVD88. This is a very high LOK stage. A high stage at the downstream boundary might be a worst case scenario to simulate, however, using 3352_H, 5191_T as reference, the highest historical stage at LOK is 18.7 ft NGVD29 (17.34 ft NAVD88). Please add the source of the 18.0 ft NAVD88 for LOK stage.			These stages were used in the Dam Breach Model, presented in Annex A-2.7 of the LOCAR Section 203 Feasibility Study report.	Comment Closed.	
Zhongwei Li	Seepage modeling	SFWMD	Annex A-2.6	Pages 14-19, the water surface profiles are Maximum Water Surface Profile. Since this is unsteady state analysis, water surface profiles are changing all the time. Please name the figures titles clearly and correctly.			The figure titles have been revised to address this comment.	Comment Closed.	
Zhongwei Li	Seepage modeling	SFWMD	Annex A-2.6	Please add a few representative structure discharge plots in "Results" section, to show the simulated flow at structures during the storm events.			These plots have been added to the memo.	Comment Closed.	
Zhongwei Li Zhongwei Li	Seepage modeling Seepage modeling	SFWMD SFWMD	Annex A-2.6 A.9.1	Please add a "Conclusion" section to explain the model results.  Is cutoff wall part of evaluations? Even cutoff wall is designed from previous study, it is still			A Conclusion section has been added to the memo.  The seepage cutoff wall is a required component of the perimeter dam because it is needed to ensure the stability of the	Comment Closed. Comment Closed.	
Zhongwei Li	Seepage modeling	SFWMD		worth running a scenario without cutoff, and comparing seepage rate out of reservoir with the one with cutoff wall.  Has the model domain been reduced and the area southwest of the C-40 Canal been cut off as presented			perimeter dam; and therefore, all of the 3D seepage models include the perimeter dam seepage cutoff wall.  Yes, the model domain was reduced from the original extent that was submitted in August of 2023. The areas south and west of the C41 canal were removed since seepage impact south of the C41A was found minimal and it is expected that the influence of		
76	Canada dallar	CENTAR	4022	in previous meetings?			the C41 canal will be dominant over seepage in the areas that were removed.	Classical Classical description of the control of t	
Zhongwei Li	Seepage modeling	SFWMD		The hydrostratigraphy shown in Table A.9.2-1 is too coarse for seepage modeling. Reservoir leakage could be sensitive to the hydraulic properties of any shallow, restrictive units (e.g., spodic horizons) that could exist. More detailed layering within unit A may be warranted. In particular, this information is needed to reliably estimate the characteristic leakage length.			It is expected that more hydrostratigraphy data will be collected during the PED phase and included in a refined groundwater model. A recommendation to refine the model layering with a refined hydrostratigraphy was added to the A9 report.	Close with Flag. Additional data will need to be acquired during the next phase of the project. The data acquisition plan should be coordinated with and reviewed by District staff.	
Zhongwei Li	Seepage modeling	SFWMD		Was the model layering scheme depicted in Table A.9.2-1 applied to the entire model domain?			Yes, but the elevations and conductivities were spatially interpolated according to the boring data available, as shown in figure A 9-3 to A 9-8 and extrapolated to the extent of the model domain.	Close.	
Zhongwei Li	Seepage modeling	SFWMD		What was the basis for selecting the inverse distance interpolation scheme with the distance exponent indicated? This interpolation scheme tends to produce a choppy surface. Consideration should be given to another methodology that leads to more realistic surfaces. The figures provided show some abrupt, local variations.			Several interpolation techniques were tested and the IDW method used produced smooth surfaces, while maintaining the data a measured near the boring location. This was stated in the A9 report.	s Close with Flag. The IDW method did not appear to produce a smooth surface as indicated. A better methodology is recommended for the next phase of the project.	
Zhongwei Li	Seepage modeling	SFWMD	A.9.2.2	In Figures A.9.2-2 to A.9.2-7, Are these interpolations (K and surface elevations) implemented through entire model domain?			Yes, the boring data interpolation was extrapolated to the boundary of the model.	Close with Flag. The extrapolation of aquifer parameters beyond the tested areas is generally not recommended. The spatial domain for data acquisition should be expanded, if possible, in the next phase of the project.	
Zhongwei Li	Seepage modeling	SFWMD	A.9.2.2	The bottom elevation of the model is assumed to be a uniform value (-120 ft-NAVD). Please justify this is a no-flow boundary.			This was addressed in the document, please refer to the second paragraph on the Vertical Grid section, pg. A.9-9.	Close with Flag. As indicated in the report, lithologic data should be acquired at deeper depths during the next phase so the locations of the intermediate confining unit can be refined.	
Zhongwei Li	Seepage modeling	SFWMD	A.9.2.2	Please move all figures to the end of the Appendix A.			Placing the figures next to the text where these are referenced is consistent with other appendices in the feasibility report. This format creates a good flow in the content of the document.	Close.	
Zhongwei Li	Seepage modeling	SFWMD		As mentioned previously, cell sizes within three times the characteristic leakage length of the reservoir perimeter should not exceed the characteristic leakage length. Close to the reservoir perimeter, the cell dimensions should preferably not exceed 10% of this length. Preliminary estimates of the characteristic leakage length using the information provided suggest that the minimum cell size near the reservoir perimeter should be close to 6 feet, which is smaller than the 18 feet indicated. As discussed above, further refinement of the characteristic leakage length is recommended. The cell sizes shown in Figure A.9.2-8 (upper right) may be too large. Additionally, the aspect ratio shown may be problematic.			The characteristic length as described in Haltjema et al., (2001) depends on the flow resistance (conductivity and thickness) between the zone underneath the water body (reservoir or canal) and the aquifer. Since this parameter is unknown further investigation needs to be conducted to determine a reasonable assumption for this parameter. Instead, a comparison with the 2i cross section models served to test that the model resolution is adequate since the 2D model resolution is much finer. This comparison showed that the flow and heads predicted by the 2D models with similar layering are closely approximated by the 3I model. Further testing and refinement of the model resolution and numerical grid during the PED phase was recommended in the A9 report.	length is an unknown parameter and additional data are needed to quantify it with sufficient accuracy for model purposes. These data need to be acquired during the next	
Zhongwei Li	Seepage modeling	SFWMD		Average Reference ET in Dry Season in Table A.9.2-3 does not seem to match the value in the model. Please make sure the values in the Table A.9.2-3 match those in the models.			The values on the table show the reference ET, which is converted to potential ET for the various land uses based on typical crop coefficients values. The actual ET was then adjusted to avoid cells drying and allow for model convergence.	Close with flag. Please add the explanation in model calibration section.	See text added to Section A.9.2.4.1, above Table A.9-4, to address this backcheck comment (see tracked changes).  / Comment closed.
Zhongwei Li	Seepage modeling	SFWMD	A92.4	Should a current conditions model be constructed for history matching to the measured plezometer water levels mentioned here?			The data collected to date is insufficient for model calibration, but it was used to verify that the simulated water table is within the range of the available data.	Close with Flag. There needs to be plan for demonstrating that the model is capable of replicating current conditions with acceptable accuracy. This will require a monitoring plan that acquires the data needed for this purpose. Such a monitoring plan should be submitted as part of the next phase.	
Zhongwei Li	Seepage modeling	SFWMD	A.9.2.4.1	Is it assumed that all the rainfall results in aquifer recharge?			Yes, but ET is also extracted. The A.9 report recommends that an integrated model be used to more accurately calculate recharge based on other hydrological processes.	Close.	
Zhongwei Li	Seepage modeling	SFWMD		The conductance values applied to the perimeter seepage canal should be based on cross section modeling as opposed to the formula shown. Depending on the width of the channel, neglecting the effects on bottom sediments may lead to errors since their hydraulic conductivity is usually lower than those of the surrounding soils.			The equation used for conductance of the perimeter canal uses the cross section of the canal. It assumes that the resistance to flow across the aquifer - canal interface is controlled by the aquifer conductivity. This is also true of the 2D cross section models for geotechnical analysis (A.8). A sensitivity analysis was added to the A.9 report that tested the effect of the perimeter canal conductance of the simulated flows and discusses the implications of this uncertainty.		
Zhongwei Li	Seepage modeling			Drain boundaries: please include drain ditches network in the report.			This was added to the A.9 report.	Close.	
Zhongwei Li Zhongwei Li	Seepage modeling Seepage modeling	SFWMD SFWMD	A.9.2.4.1	Need confirm: are only farm canals/ditches (not areas adjacent to major canals/ditches) defined as drain with control elevations?  For perimeter seepage canal, resistance due to accumulated sediments in future may			Yes, the drain cells are those that intersect farm canal/ditches only.  Two sensitivity runs on the perimeter canal conductance were added reducing the canal conductance by one and two orders of	Close.  Close with Flag. The effects of accumulated sediments on future	
				reduce collected seepage rates. Sensitivity analysis of seepage canal conductance also needs to be conducted.			magnitude. The results will be added to the A.9 document.	canal-aquifer interchanges should be investigated in the next phase using cross section modeling.	
Zhongwei Li	Seepage modeling	SFWMD	A.9.3.2	The results shown in Figure A.9.3-1 imply that the perimeter canals capture all the seepage while also extracting ground water from surrounding areas. Cross sectional seepage modeling with refined stratigraphy should be carried out to verify this result.			Cross section modeling was conducted section A8 but the layering differed from the 3D model for the purposes of the geotechnical analysis. Verification of the 3D model with 2D models was added to the recommendations for the PED phase in the A9 report.	·	
Zhongwei Li	Seepage modeling	SFWMD	A.9.3.3	The results shown in Tables A.9.3-2,3 should be verified with more detailed cross section modeling.			Verification of the 3D model with 2D models was added to the recommendations for the PED phase in the A.9 report.	Close with Flag. The recommendation indicated in the response needs to be carried out in the next phase.	
Zhongwei Li	Seepage modeling	SFWMD		Table A.3-3: how are these seepage coefficients compared to those from 2-D cross section models? There may be some differences due to different layering and modeling objectives, but the seepage rates from 2-D and 3-D should be comparable in magnitudes.			The results shown in this section are not comparable due to the different layering and materials used for the 2D model analysis for the purposes of the geotechnical analysis (A.8). In the test comparisons show in section A.9.2.3, the layering and materials used were the same as the 2D models, and thus the flow results were comparable.	Close.	
Zhongwei Li	Seepage modeling	SFWMD	A.9.3.3	Last paragraph: better mention which studies had cutoff walls. If there are cutoff walls, are			Some of the studies mentioned have cutoff walls and some don't. It was stated that the relatively low seepage flow from the	Close.	
Zhongwei Li	Seepage modeling	SFWMD	A93.4	seepage coefficients comparable? Table A 9.3-4: increasing seepage rates due to increased K values (and thus transmissivities) in layers, especially in deeper layers imply cutoff wall depths need to be optimized. Cutoff walls cost and increasing seepage pumping rates need to be balanced when optimizing cutoff wall depths. It is recommended that predictive uncertainty analyses be used to evaluate possible ranges of reservoir seepage outflow. The single-parameter perturbation approach used here may not yield reliable results.			LOCAR reservoir is due to both the effect of the cutoff wall and the low permeability of the materials in the project site.  This was recommended for the PED phase in the A.9 report.	Close with Flag. The recommendation indicated in the response needs to be carried out in the next phase.	
Zhongwei Li	Seepage modeling	SFWMD	A.9.3.5	Once groundwater levels are collected in piezometers installed in the project area, the baseline model (without project) should be revisited and recalibrated using those observed data.			This was recommended for the PED phase in the A.9 report.	Close with Flag. The recommendation indicated in the response needs to be carried out in the next phase.	

Lake Okeechobee			August 21 through September 1, 2023		Cjanifi	Suggested a strange to a suggest of			
Reviewer Nar	Area(s) of me Experience	Reviewe Agency		ge # Discipline Comment	Significance of Concern		Response	Backcheck	2nd Response / 2nd Backcheck
Zhongwei Li	Seepage modeling	SFWMD	2D Seepage Model and Appendix	For all cross section models: What are cross sections lengths? Which types of boundary conditions at each of the model ends? Has boundary conditions effect been tested?			For 2D Seepage Specifically: Cross sections in the models extend a minimum of 800 ft to each side from the crest of the embankment centerline. Boundary conditions are included in the output files and sected on all the surfaces for the reservoir side and are open on the downstream side. Boundary conditions at ends of model were varied in testing and have little impact on the model since the extent of the model has a ratio of more than 6 on each side.		Comment noted.
Zhongwei Li	Seepage modeling	SFWMD	3D Seepage Model	Please present statistics of without- project model calibration.			Statistics were not calculated because this was a soft (or qualitative) calibration or verification. Moreover, it is a steady state model. Nevertheless, a comparison between average observed values and simulated values can be added in subsequent deliverables.	Open: A scatter plot between average observed values and simulated values, and contours for both without and with projects should be added in subsequent deliverables. Looking it the model, there are massive drain cells except for those for perimeter seepage canal, these drains will remove seepage from entire model domain, is this realistic? Checking the mode results, groundwater contours in model domain do not look reasonable.	/ Comment closed.
Zhongwei Li	Seepage modeling	SFWMD	3D Seepage Model	Table 2: water budget look questionable. For both 2D and 3D models, Flow into seepage canal shall be a sum of Flow through embankment and flow into the seepage canal underneath. Total seepage loss from reservoir (not listed) shall be a sum of Flow into seepage canal and Flow beyond seepage canal (deep seepage). Please verify.			The 3D flow reported is only through a cross section of the canal. The total flow will be added in the next deliverable. Since we don't have the USACE 2D model, we can only report what is in the documentation for the 2D model.	Open- Please compare Seepage Coefficients from 3D model with those from 2D model. the coefficients are very small which may be caused by cut-off walls, but need confirm them from 2D seepage models.	Section A.9 of Appendix A of the LOCAR Feasibility Study Report has been updated to address this backcheck comment.  // Comment closed.
Zhongwei Li	Seepage modeling	SFWMD	3D Seepage Model	The order of model development shall be adjusted. A without project model (or existing conditions) model is developed and calibrated first, and a with-project model is then constructed and to compare the simulated head elevations of the without-project model.			That is what was done, the recharge was first adjusted in the without project model and then applied to the with-project model. The report can be revised to make this clearer.		J. Communications of Contractions of Contracti
Zhongwei Li	Seepage modeling	SFWMD	3D Seepage Model	Model domain may be restricted to the project area, which is surrounded by Lake Istokpo	oga,		The model area includes the areas south of the C41A canal in order to assess the seepage impact south, which can be more	Closed.	
Zhongwei Li	Seepage modeling	SFWMD	3D Seepage Model	Kissimmee River and C-41A Canal.  What is northwestern boundary? Should it be Lake Istokpoga and defined as a constant			susceptible to seepage impact.  Agree, the CHB for Lake Istokpoga has been added.	Closed	
Zhongwei Li	Seepage modeling	SFWMD	3D Seepage Model	head boundary? The seepage canal is usually simulated with Drain Package in MODFLOW, in which seepag canal stages are fixed or specified. Drain collects seepage from the reservoir and adjacen			Concur, the seepage canal boundary will be revised to a drain to represent the flow pumped out of the canal.	Closed	
Zhongwei Li	Seepage modeling	SFWMD	3D Seepage Model	areas. Please justify why River Package is used to simulate seepage canal.  Section 3.1: For the results in Figure 5, whether or not a cutoff wall is used? Head different are the control of the control	nce		The cutoff wall was used in all with project models. The recharge raised the baseline (without project) water table by as much as		Section A.9 of Appendix A of the LOCAR Feasibility Study Report has been updated to
				between with- and without- project is not anticipated to be significant for different recharges, which needs to be investigated. Need present groundwater contours for entire model domain for both with- and without- project.	е		12 feet in some areas near the reservoir, and on average around 6.5 feet in the C41A basin and 7 feet north of the C41A canal. Head contours with and without project will be added. This lower water table without recharge will produce larger head differences when the project is added.	groundwater level decreases with project along the perimeter seepage canals. Is this caused by lower control elevation in seepage canals than without project? in such sense, total seepage rates (from both reservoir and landside) should be estimated.	address this backcheck comment.  / Comment closed.
Zhongwei Li	Seepage modeling	SFWMD	3D Seepage Model	in Table 5, in most reaches the flow intercepted by the seepage canal is similar in magnit to the flow out of the reservoir. However, Figure 5 shows large head increases beyond th seepage canals, which flows cause such large head increase all around the reservoir. Plea explain.	e		Table 5 correspond to the lower left image on Figure 5, which shows relatively low head differences.	Closed.	
Zhongwei Li	Seepage modeling	SFWMD	3D Seepage Model	Need run and present a scenario without cut-off wall for with-project conditions. Optimiz cut-off depths is also need conducted.	ring		The cutoff wall depth was determined in coordination with the project's geotechnical group. Per the geotechnical group, the 60' cut-off wall is required for dam stability and therefore other depths were not evaluated with the 3D seepage model.	Closed.	
Mark Wilsnack	Seepage modeling	SFWMD	2D Seepage Model and Appendix	Do the cross section models include the extra resistance to seepage imposed by canal bottom sediments?			No. This is a great question. A quick check performed on one model suggested a sediment layer could raise the phreatic surface a the perimeter canal to above the sediment if the hydraulic conductivity of the suggested sediment layer is decreased sufficiently. This may be a great analysis to explore in a subsequent Engineering Design Phase beyond the Feasibility study.		
Mark Wilsnack	Seepage modeling	SFWMD	2D Seepage Model and Appendix	Section 3.2 What is meant by, " close proximity to the K-42 concept"?			USACE issued a memorandum in 2017 for a similar conceptual phase evaluating two locations called K-42 and K-05. The K-42 concept footprint is essentially the same location as the LOCAR Alternative 1. Therefore, the soil properties and hydraulic conductivity parameters proposed by the Corps were used in this preliminary J-Tech analysis due to the accelerated timeline requiring a seepage/stability TM prior to results from an ongoing subsurface investigation. As mentioned in the J-Tech TM, the ongoing investigation will be used to confirm or adjust those parameters. The Corps TM is reference #8 in Section 1.1 (USACE, 2017.).	Close with Flag, Understood - please include this information in the current report.	Section A.7.4 of Appendix A has been revised to address this comment.
Mark Wilsnack	Seepage modeling	SFWMD	2D Seepage Model and	In Table 3.2.1, the soil classifications for the surficial soils suggest that their saturated Kh			This is correct. The hydraulic conductivity for the surficial soils was estimated using the NRCS mapping tool and the values for	Close with Flag. Just to be clear, Table 3.2.1 appears to suggest	The referenced conductivities were taken from the USACE report. Revisions have been
			Appendix	value should be the same or higher than the Kh value for Sand with Silt and Miscellaneou due to some clay content inherent to the latter. However, Kh for the former is given to be 26.08 ft/d while Kh for the latter is 85.04 ft/d. is this correct?			both layers were presented on the USACE TM referenced above. The surficial soils are 2-feet thick and will have little effect on the model given the presence of the seepage wall. All hydraulic conductivity parameters will be reviewed with the results of the ongoing geotechnical investigation performed by J-Tech (June 2023) and will be modified, if necessary.	e that clay has a higher hydraulic conductivity than sand with silt This should be revisited when the new geotechnical data have been acquired.	made in the updated report (Engineering Appendix A, Section A.7).
Mark Wilsnack	Seepage modeling	SFWMD	2D Seepage Model and Appendix	Appendix: Figure 3.3-3 or an additional accompanying figure should also display model results between the southern seepage canal and C-41A.			Model does include C-41A canal at Cross Section B. An additional figure will be added/presented to reflect this.	Close.	
Mark Wilsnack	Seepage modeling	SFWMD	30 Seepage Model and Appendix	The model appears to be based on the same existing geotechnical and hydrostratigraphic information as the cross-section seepage models. This does not include any results of the current geotechnical investigation results. Hence, this model should be considered as preliminary only. The hydrogeologic conceptualization and aquifer parameters used in the modeling effort should be revisited after the completion of the study that is currently underway. In particular, seepage from the impoundments into adjacent seepage canals to be affected by shallow hydrostratigraphy (e.g., spodic layers). It is recommended that, insofar as is possible and feasible, the current study be used to refine the hydrostratigrap within the top 20 feet or so of the surficial aquifer. Previous research on this type of ground water modeling has demonstrated that seepage rates from surficial impoundments can be sensitive to spatial discretization (Haitjem et al. 2001; Hunt et al., 2003). Nearly all of the seepage from these impoundments will originat within a distance of 3 times the characteristic leakage length from the perimeter leves. Hence, it is important that enough data be collected to estimate this length. The maximu model cell sizes within this zone should not exceed the characteristic leakage length of the surficial aquifer under the impoundment. For best seepage accuracy, the model cell sizes within this zone should not exceed 10% of the characteristic leakage length. Prior to construction, rainfall and water levels within the entire project area and over a distance beyond should be monitored for at least one wet season and one dry season to establish a set of baseline conditions that the existing-conditions model can be calibrate to. To the extent possible, canal base flows should be included in the monitoring plan as well. The three monitoring wells mentioned in the report are insufficient for this purpose	is an an e al., te m		Yes, the model is considered preliminary and will be refined with spatially distributed hydrogeology. The model grid is also currently being refined to add more resolutions between the reservoir and the seepage management cana. We anticipate this type of information and evaluation will be done for the design phase of the project.	Close with Flag. The model resolution along the first 3 L characteristic leakage lengths within the reservoirs should be revisited as well.	Section A 9 of Appendix A of the LOCAR Feasibility Study Report has been updated to address this backcheck comment.
Mark Wilsnack	Seepage modeling	SFWMD	3D Seepage Model and	Section 2.1: The project features displayed in Figure 1 should also be shown with an aeria	al		Figure 1 shows the topography with transparency so that the areal image can be seen in the background. Another image can be	Close with Flag. This addition to the report should be made.	Section A.9 of Appendix A of the LOCAR Feasibility Study Report has been updated to
Mark Wilsnack	Seepage modeling	SFWMD	Appendix 3D Seepage Model and	image as the base map.  Section 2.5.1: The embankment K value differs from the value given in Table 3.2.1 of the	2-D		added without topography zoomed to the project features with the aerial imagery.  The embankment K will be corrected to matcht the 2D model.	Open. Since all head losses associated with the interchange	address this backcheck comment.  Section A.9 of Appendix A of the LOCAR Feasibility Study Report has been updated to
			Appendix	modeling report.  How were the control elevations given in Figure 3 determined?  In general, the formula for river conductance neglects vertical and convergence head loss associated with ground water flow into the channel. These losses can be significant unde certain circumstances. However, it appears that seepage rates computed with this model under the conditions of interest were verified through comparisons to corresponding seepage rates computed with a 2017 cross section seepage model. The latter model shot be submitted for review to verify its results. In particular, does the cross-section model account for the effects on accumulated bottom sediments on seepage rates? What hydrogeologic stratigraphic conceptualization is it based on?	ses r I		The conductance equation shown does not show the full flow equation that is calculated in MODFLOW. The head losses are taker into account in the flow equation, i.e., $Q = \text{dH x C}$ . The 2D model used in the comparison was developed by the USACE. The assumptions made are for the hydrostratigraphic conceptualization described in their 2017 memo.		address this backcheck comment.
		1							

Lake Okeechobee Section 203 Government  Area(s) of	Agency Review A			Significance	Suggested action to remedy /resolv	1/4		
Reviewer Name Experience	Agency	Report Section Page # Discipline	Comment	of Concern	Basis of Concern concern	Response	Backcheck	2nd Response / 2nd Backcheck
Mark Wilsnack Seepage modeling	SFWMD	Appendix	Section 2.5.2: The discussion given in the first paragraph indicates that the model boundary conditions are influencing the model results within the project area. This suggests that the boundaries either need to be moved further away or reformulated so that they are more physically realistic.  Mitigating the types of structural model errors discussed here through the addition of an assumed recharge rate and then adjusting the recharge for the sole purpose of achieving history matching goals does not appear to be sound modeling practice. An attempt should be made, insofar as is possible, to reduce model structural errors through incorporation of the missing hydrologic processes mentioned. Even if this was done, however, achieving a meaningful calisation will not likely be possible with only three sets of water level data that are not well distributed and no flow data. Consequently, the use of Nuil-Space Monte Carlo or similar predictive uncertainty techniques to assess the uncertainties inherent to the simulated comparisons of with and without project conditions is recommended.			Stage boundaries along water bodies are a typical type of boundary in groundwater models and they are expected to influence the nearby heads, as they are a representation of the influence that channel stages have on adjacent groundwater levels. Moreover, these boundaries are located several miles outside the project area. Recharge is a function of various hydrological processes for which model parameters are calibrated in order to achieve measured heads. For example, ET parameters, soil storage, saturated hydraulic conductivities, etc., are parameters that when calibrated influence the recharge rates and produce different simulated heads.  The project schedule and limited data availability does not allow for model calibration where all these processes are calibrated individually in a time-varying model. The use of recharge in the model as currently set-up is purely to act as a mechanism for establishing baseline water table conditions. It is not intended to represent the exact pathways that establish the baseline water table. The results presented in the technical memo demonstrate the need to simulate an accurate baseline water table. The results presented in the technical memo demonstrate the need to simulate an accurate baseline water table, as it shows to have a large impact on the precideted seepage impact of the project. Given the timeframe available for this feasibility analys is a simplified methodology for establishing the baseline water table condition is required. It is suggested to move forward by verifying the baseline water table condition established by the mechanism of recharge with control elevation data available in the model domain (via ERP documents and monitoring well data). By doing so the baseline water table can be verified as reasonable (or adjusted in needde). The mechanism that produces the baseline water table is in dependent of the ability of the model to estimate the impact of seepage since head differential is what drives the seepage impact.	negligible effects on model results in the project area. This is true for the type of Dirichlet boundary condition used here since this boundary condition implies that ground water can enter or exit the model domain without resistance. Depending on the conditions modeled, this could inflate the effects of the boundaries on the project area. If the boundaries cannot be modified or moved further away from the project area, then it is suggested that a sensitivity analysis be conducted to ascertain their effects on modeled results and model-based conclusions. Adjusting the recharge rate as the sole means for achieving calibration is not recommended since the resultant	Section A.9 of Appendix A. of the LOCAR Feasibility Study Report has been updated to include some sensitivity analyses with recommendations for additional sensitivity analyses in future phases of the project.  / Closed with Flag. A baseline monitoring plan and model history matching approach should be prepared at the beginning of the next phase of the project. All of this should be done in consultation with SFWMD and USACE staff.
Adami, Millionarda Casarana ana dallara	CENTAR	2D Course Model and	Carting 2.4. The wife consistence of the last last last last last last last last			We will be a selected as the control of the control	One This second will exceed a second to a second to seco	Control to A Control to A State 1 OCAD For the Up Control to A Control to A
Mark Wilsnack Seepage modeling	SFWMD	Appendix	Section 3.1: The uniform recharge rate specified in Figure 5 is 0.0012 inchey(day. This rate does not appear to be physically meaningful. Is this rate strictly the result of model history matching or is it intended to represent a specified hydrologic condition? Comparing the results shown in the upper right display of Figure 5 with the results given in the lower left display reveals that increasing the recharge north of C-41A from 0.0012 inches/day to 0.012 inches/day has a substantial effect on model results. This should be further explained. It is agreed that the model result comparisons contained in the lower right display of Figure 5 do not appear meaningful. The comparisons can be improved by incorporating the existing agricultural water management features into the model. How is the increase in seepage of 42 fcs distributed spatially? Do the existing agricultural water management features into the model.			We are working on estimating water budgets for the C41A basin to provide physical meaning to the recharge values. The spatial distribution of the flow to the farm fields will be calculated with the revised approach and will be put in the context of typical farm field discharge capacities.	Open. This comment will remain open pending review of the new information mentioned.	Section A.9 of Appendix A of the LOCAR Feasibility Study Report has been updated to address this backcheck comment.  Closed with Flag. A different approach to incorporating recharge and agricultural water management practices into the model will be needed in the next phase of the project. All of this should be done in consultation with SFWMD and USACE staff.
Mark Wilsnack Seepage modeling	SFWMD	Appendix	water management systems have the capacity to handle this increase? Section 3.2: The unit seepage rates in Table 5 are specified with respect to the head difference between the reservoir and the seepage canal. Seepage rates are also dependent on water levels beyond the seepage canal. The total seepage loss of 3.4 fs in Table 5 translates to 10.5 acre-feet per day. Was the spatial distribution of this extra seepage determined? Do the water management systems within the impacted areas have the capacities to handle this increase? What is the resultant increase in base flow to C-41A?			The seepage out of the project area was calculated for each reach. The spatial distribution within each reach was not calculated, more detailed spatial distribution of the seepage canal flow and the flow to C41A can be added in the subsequent deliverable.		Section A.9 of Appendix A of the LOCAR Feasibility Study Report has been updated to address this backcheck comment.  / Closed with Flag, A more comprehensive review of these seepage impacts is recommended for the next phase of design.
Zubayed Rakib H&H modeling	SFWMD	CFD Wave and Overtopping Analysis	It is not clear if the CFD model is 2D or 3D. How does the interisoFoam solver treat the air- water interface in the CFD model? Is it a RANS based solver?			The CFD overtopping model is a 2D model (similar to a wave flume) with only one cell in the y direction. The model solves the RANS equations (described in the open-foam literature as RAS) with a kOmesgaSST turbulence model defined. The interisoroam solver is derived from the interioam solver, which is a Volume of Fluid (VDF) based solver and is modified to use the isoAdvector scheme. Section 5.1 was edited to indicate the model was set up in a 2D geometry.	turbulence closure used in the Tech Memo.	A single cell in the lateral direction is analagous to a 2D physical modeling flume (with similar limitations) and significantly less computational demands than a 3D model.  Due to computational requirements, a full 3D model is not feasible for running numerous runs at this stage of the process. Typically a limited number of 3D runs would be made during the detailed design which, normally results in slightly lower modeled overtopping. Added details to Section 5.1 on turbulence model dexcribe in the previous response.  / Comment closed.
Zubayed Rakib H&H modeling	SFWMD	CFD Wave and Overtopping Analysis	What was the mesh type used (such as: hexahedral/tetrahedral, structured/unstructured)? Please indicate the assembly method applied and total number of cells in the model domain.			The model uses an unstructured mesh. The mesh was initially generated as a structured hexahedral mesh with the OpenFoam command blockMesh which defines the overall model mesh. This was then modified using the command snappyHexMesh, adding higher definition (finer mesh with smaller cells) at the surfaces/boundaries and where required. The overall number of cells is approximately 160.000 (~10% of level 0, ~70% of level 1 and ~20% of level 2). This discussion has been added to Section 5.2.		
Zubayed Rakib H&H modeling	SFWMD	Overtopping Analysis	interIsoFoam solver does not provide a scheme for imposing free surface boundary conditions. How were the wall and free-surface boundaries treated in the CFD fluid domain? Also based on literature review, velocity prediction by interIsoFoam can have severe over and underprediction. Please consider adding some supporting description and literature review of the solver.			Re: the free-surface boundary. The Volume of Fluid (VOF) solver uses a alpha water parameter to define the fraction of water in each cell, being 0 fully air and 1 for fully water. A cell with a mix of water and air at the free surface will have a value between 0 and 1. This generates some smearing at the water surface, and the isoAdvector scheme is used to determine a more precise surface within those cells and deals with the sharp change from the 2 fluids. Added supporting reference which supports the use of VOF solvers for wave tank applications.	free surface boundaries for the interIsoFoam solver. Some more literauture review on the interIsoFoam solver will	Added detail from the previous response to Section 5.1.  This revision is shown in the updated version of the CFD modeling memo, which is Annex A-2.3 of Appendix A of the LOCAR Feasibility Study Report.  / Comment closed.
Zubayed Rakib H&H modeling	SFWMD	CFD Wave and Overtopping Analysis	How was the surface roughness represented in the CFD model?			Schwitt B. Mindt C. Davidson Let al Bound McCalloreastive Description and Communicative to the Communicative to th	Open. Please indicate it in the Tech Memo. On page 10, it is stated that the roughness height of the ground around the reservoir was defined as 0.03m, which is the value suggested for fallow fields. For the embankment, the roughness height was defined a of 0.01m. It's quite confusing with the response that a smooth surface was defined.	The roughness values stated on page 10 were for the Atmospheric Boundary Layer model that was used to model the wind as it transitioned from the land surrounding the reservoir, over the embankment, and over the water. This model was used to define the wind field for wave growth modeling.  The overtopping modeling used a separate CFD model which defined the embankment on the water side as a smooth surface. A statement indicating this was added to Section 5.1.  This revision is shown in the updated version of the CFD modeling memo, which is Annex A-2.3 of Appendix A of the LOCAR Feasibility Study Report.  / Comment closed.
Zubayed Rakib H&H modeling	SFWMD	CFD Wave and Overtopping Analysis	Section 5.2: The use of terms 'lowest' or 'highest' grid resolution can be confusing. Please consider replacing with 'fine' and 'coarse' resolution terminologies.			When discussing the different levels inside the mesh we have added that the low resolution level has the largest cell size and the highest resolution has the smallest cell size. We use coarse and fine when referring to two individual meshes as a whole. We feel using the same terminology for the individual meshes and the different areas within each mesh would be confusing so have kept the descriptions as is with the exception of adding "largest" and "smallest" cell sizes when describing the lowest and highest levels, respectively, within the mesh.		
Zubayed Rakib H&H modeling	SFWMD	CFD Wave and Overtopping Analysis	The wave height in the CFD setup was increased by 10% to ensure that it matched the design value at the toe of the embankment. Was this modification verified?			Measurements were taken of the wave conditions at the toe of the embankment. These are shown in Table 5-3. An additional 10% was added to Design Case 2 in order to achieve the target wave height for this case. This is discussed in the text surrounding	Closed	
Zubayed Rakib H&H modeling	SFWMD		Please discuss the wave energy at toe of the crown wall and scouring potential at the toe.			Table 5-3.  The focus of this TM is on freeboard requirements and overtopping and therefore scour potential is not addressed at this time. Structural design and potential scour issues will be addressed during detail design. At this point in the conceptual design, the	Closed	
Zubayed Rakib H&H modeling	SFWMD	CFD Wave and Overtopping Analysis	A 3.5-foot-high crown wall with a bull nose has been recommended for the preliminary embankment design based on Design Case 1 in the CFD study. However, the parallel study (J-Tech 2023) that addressed all five design cases resulted in a required wall height of 4.1 feet. Isn't Case 1 the critical scenario? Should the other cases also be modeled using CFD?			structural design and potential scour issues will be adoressed during detail design. At this point in the conceptual design, the crown of the embankment fronting the wall has a layer of soil cenent, so scour should not be an issue.  Other cases were not initially modeled due to time constraints. All five design cases have been modeled using CFD.	Closed	
Zubayed Rakib H&H modeling  Zubayed Rakib H&H modeling	SFWMD	CFD Wave and Overtopping Analysis	Please discuss the model uncertainty analysis considering both the CFD and ACES analyses.			Added a discussion of modeling uncertainty to section 6.1  Navignum contropping volumes are included in TANG 5.3 and discussed in the following paragraphs.	Open. While the generic discussion on model uncertainty is useful, they are not LOCAR project specific. Could the uncertainties in CFD and ACES analyses used for the LOCAR project be quantified?  Closed	Because the wave wall was removed from the design, this technical memorandum is a reference document only and no longer represents the geometry of the reservoir design for the feasibility study. Estimates of uncertainties specific to the LOCAR project, if needed, should be addressed in the PED phase based on the geometry of the reservoir and approach used for evaluating overtopping.  This revision is shown in the updated version of the CFD modeling memo, which is Annex A- 2.3 of Appendix A of the LOCAR Feasibility Study Report.  / Comment closed.
Zubayed Rakib H&H modeling	SFWMD	CFD Wave and Overtopping Analysis	Please discuss the maximum overtopping volume from CFD results.			Maximum overtopping volumes are included in Table 5-3 and discussed in the following paragraphs		

Lake Okeechobee	Section 203 Government Area(s) of	Reviewer	ugust 21 through September 1, 2023		Significance		Suggested action to remedy /resolv	e		
Reviewer Nam Zubayed Rakib	ne Experience H&H modeling	Agency SFWMD	Report Section Page # Discipline CFD Wave and	Comment  Was long term settlement estimate considered in recommendation of the elevation of the	of Concern	Basis of Concern	concern	Response  No. It was assumed that embankment height is the final height after settlement is done and construction will account for	Backcheck Closed with flag. Please include a discussion on these	2nd Response / 2nd Backcheck Added text at the start of Section 5.2 indicating that dimensions are final dimensions after
Zubuycu numb	Tracting the state of the state	55	Overtopping Analysis	crown wall? Please discuss the assumptions (if any) on the permeability effects of the embankment.				settlement based on results of the geotechnical analysis. Modeling assumed no permeability in the embankment. This is reasonable as the embankment slope and crown has a soil cement surface.	assumptions in the Tech Memo.	settlement. Added text in Section 5.1 on assumption about permeability.
				enion arrent.				reasonable as the embankment slope and crown has a son cement surface.		This revision is shown in the updated version of the CFD modeling memo, which is Annex A-2.3 of Appendix A of the LOCAR Feasibility Study Report.
Zubayed Rakib	H&H modeling	SFWMD	CFD Wave and Overtopping Analysis	Please comment on the rare face overtopping rates at the crown wall.				It is unclear what this comment is asking. Overtopping is measured at the rear of the wave wall, so represents the overtopping flows/volumes that will potentially land on the embankment	Closed with flag. Please indicate the overtopping measuremen location in the Tech Memo.	t Overtopping measurement location is shown on Figure 5-1. A centence indicating that overtopping rates were measured at the rear face of the wave wall was added to the paragraph preceding the figure.
										This revision is shown in the updated version of the CFD modeling memo, which is Annex A-2.3 of Appendix A of the LOCAR Feasibility Study Report.
Zubayed Rakib	H&H modeling	SFWMD	CFD Wave and Overtopping Analysis	Please discuss the wave loads on the crown wall.				The focus of this TM is on freeboard requirements and overtopping and therefore wave loading on the crown wall is not addressed at this time. Structural design based on the dynamic loads on the wall will be addressed during detail design.	Closed	
Liqiong Zhang	H&H modeling	SFWMD	CFD Wave and Overtopping Analysis	Design Storm Events is DCM-2 (Haapala et al. 2006) a widely used/referred     Memorandum for defining combinations of extreme winds and precipitation?				All DCMs were developed jointly by the SFWMD and USACE for the Comprehensive Everglades Restoration Plan. DCM-2 has been used to develop design cases for all of the CERP reservoirs.	Closed	
Ligiong Thang	H&H modeling	SFWMD	CFD Wave and	Page 6: Please add more details on the ABL model from openFoam, including governing				Edited the TM to discuss turbulence model and associated variables used following guidance from Hargreaves. Also refer to the	Closed	
Liqiong Zhang		SFWMD	Overtopping Analysis	equations, turbulence modeling etc. Discuss the turbulence closure used.				OpenFOAM model website for governing equations for the simpleFoam solver.		
Liqiong Zhang	H&H modeling	SPWWID	CFD Wave and Overtopping Analysis	What is the convergence criterion for model simulation? Table 5-1: Please clarify the criteria used to determine the simulation results convergence on the correct solution.	3			No convergence criterion was defined, however the models were run for over 1000 waves which is considered a good number of waves to capture the overtopping capacity of the structure (a common number for physical modeling). To check that values had converged, the mean discharge was plotted as a function of time to observe that it had converged to a value, with larger overtopping events having little impact in the resulting mean discharge. This is described in the text of Section 5:2. Table 5-2 from the draft TM, which presented overtopping results for different grid sizes was removed from the TM.	coarse and finer mesh model runs indicate that the model results converged". This does not indicate model convergence,	Single solution. Because the overtopping model is a dynamic model in which each individual wave can impact the average overtopping value, the model results were plotted to determine that the model had been run for a sufficient amount of time so that the average value was insensitive to the influence of the largest waves.  Moved "The mean discharge for the initial runs was plotted as a function of time to observe that the run length was sufficient so that the mean discharge converged on a singsle value and that large overtopping events had an insignificant impact on the resulting mean
										discharge." from Section 5.2, Model Geometry, to Section 5.1, Modeling Approach. This describes the approach to determining that the model converged on the average overtopping rate and is probably more appropriate for the model approach than the model geometry section.  This revision is shown in the updated version of the CFD modeling memo, which is Annex A-2.3 of Appendix A of the LOCAR Feasiblity Study Report.
										/ Comment closed.
Liqiong Zhang	H&H modeling	SFWMD	CFD Wave and	Shouldn't at least three mesh sizes be tested to determine whether the mesh resolution is				Three mesh sizes were tested for the ABL model, a coarse, finer mesh and in between.	Open. Please list the cell sizes of the medium mesh in Table 5-1	The three mesh sizes tested for the Atmospheric Boundary Layer model are described in
			Overtopping Analysis	adequate?						Section 3.2. Only two mesh sizes documented in Table 5.1 were used to test the overtopping model described in Section 5. No medium mesh size was tested for the overtopping model.
										This revision is shown in the updated version of the CFD modeling memo, which is Annex A- 2.3 of Appendix A of the LOCAR Feasiblity Study Report.
										/ Comment closed.
Liqiong Zhang	H&H modeling	SFWMD	CFD Wave and	3.2 Model Inputs and Assumptions: "The model sensitivity to model cell size was evaluated				Cell size in the vertical dimension was selected using the Hargreaves et all (2007) approach, as mentioned in the following	Closed.	
Halana Thana	11011	SFWMD	Overtopping Analysis  CFD Wave and	for the cell dimensions in the horizontal (x and y) directions." Please explain why the mesh independency analysis was only conducted on the horizontal direction.				paragraph. As a check of the modeled wind profile, the 10 m windspeed was checked in front of the embankment to ensure it wa at the target wind speed.		
Liqiong Zhang	H&H modeling	SFWMD	Overtopping Analysis CFD Wave and	Page 7: According to Hargreaves et al.'s approach (2007), what is the vertical mesh size for the top layer?  Table 5-2: The simulated Vmax with the coarse and fine meshes were 348 m/s and 494				Hargreawes, et al (2007) does not explicitly give the top cell size, but it is a geometric progression from the 1 m thick bottom cell, consistent with their approach.  This is difficult to predict. Some differences could occur, however these numbers are in the same ballpark and within variability		
Liqiong Zhang			Overtopping Analysis	m/s, respectively for the bullnose case. It seems fine mesh would yield higher Q and V than coarse mesh. If mesh sizes are reduced further, will the Q and V exceed the thresholds? Please explain.				expected random waves	Please clarify the reasons for replacing this table. The response	The earlier Table 5-2 represented results of preliminary modeling that had been completed at the time the June 31, 2023 draft was submitted. Since then, the geometry of the reservoir changed (resulting in changes in water levels) and additional model runs were able to be made to address after the other of the design scenarios. The earlier Table 5-2 (which only addressed design case 1 due to time constraints) was no longer valid for the new geometry and was removed. The present version of this TM represents runs made for the new reservoir footprint (which still included a wave wall along the embankment). Note that the CFD approach was not carried forward for the final version of the design which did include a wave wall and no further modeling was done for the final geometry.  This revision is shown in the updated version of the CFD modeling memo, which is Annex A-2.3 of Appendix A of the LOCAR Feasibility Study Report.  / Comment closed.
Liqiong Zhang	H&H modeling	SFWMD	CFD Wave and Overtopping Analysis	How long did it take to run a simulation with coarse and fine meshes, respectively? Just curious.				The finer model took over 108,000 s (30 hrs) for approximately a 6000 s model run.	Closed.	
Liqiong Zhang	H&H modeling	SFWMD	CFD Wave and	It is not clear how the MIKE21 wind/wave results were used as input for the CFD model				The coarser model took about half that time for the same 6000 s model run.  This appears to be two separate comments, one for the overtopping model and one for the wind.	Closed.	
Enquoting Entiting	Tida Tillodelling	Si Willio	Overtopping Analysis	setup. Please list the model input for ABL model like section 4.3				For the overtopping analysis, a section on Wave Inputs (new section 5.3) was added to describe how the time series of waves was		
								generated.		
								A bullet list of ABL model input has been added to section 3.2 and text reorganized consistent with this list.		
Liqiong Zhang	H&H modeling	SFWMD	Dam Breach Model	3.0 Hydrology: PMP directly obtained from the previous study for this area or constructed using HEC-MetVue or HEC-HMS should be applied, instead of "No additional rainfall on the surface (outside of the reservoir) was assumed for both breach conditions."				Rain-on-grid modeling will be developed for PMP and 100-yr rain events for the second phase of modeling.	Closed	Closed.
Liqiong Zhang	H&H modeling	SFWMD	Dam Breach Model	For precipitation temporal distribution, the SFWMD has the standard 3-day rainfall				Noted.	Closed.	Closed.
				distribution which could be applied to simulate the rainfall event. Or, NOAA Atlas 14 rainfall also provides different temporal distribution for various durations.						
Liqiong Zhang	H&H modeling	SFWMD	Dam Breach Model	3.1 Model Domain: Is the east boundary along the Kissimmee River aligned with the big levee				It is not, however, in the next iteration, the applicability of model domain will be tested.	Closed with flag. Please indicate it in the Tech Memo.	The memo has been updated to discuss the revised boundary.
				all the way to the Lake Okeechobee? Please clarify						
Liqiong Zhang	H&H modeling	SFWMD	Dam Breach Model	4.2 Model Topography: what percentages of 1 meter USGS DEM and 1/3 arc-second NED raster are for the whole model domain?				1/3-arc DEM was used only to fill missing parts in Indian reservation.	Closed	Closed.

Lake Okeechobee Se	Area(s) of		gust 21 through September 1, 2023	Significance	Suggested action to remedy /resolve		
Reviewer Name	Experience		Report Section Page #	Discipline Comment of Concern Basis of Concern	Concern  Response  Although water control structures will be included in the modeling, pump stations will not be included.	Backcheck	2nd Response / 2nd Backcheck
Liqiong Zhang	H&H modeling	SFWMD	Dam Breach Model	Model Components: the important hydraulic structures especially pump stations, need to be identified through historical data analysis, and be included into the model to reflect the main operation and physics of the study area.	Although water control structures will be included in the modeling, pump stations will not be included.	Open. please darify why pump stations will not included.	Structures that would have the most impact on the results were prioritized for inclusion in the model. It was agreed that the capacity of the pump stations would not have a big impact on the results.  See latest version of the dam breach modeling memo, which is Annex A-2.7 of Appendix A of the LOCAR Feasibility Study Report.  / Comment closed.
Liqiong Zhang	H&H modeling	SFWMD	Dam Breach Model	4.5 Boundary Conditions: The perimeter of the model domain along Lake Okeechobee is recommended using one or a few lake stage boundaries instead of a normal depth with a slope of 0.0001. The normal depth assumption is not appropriate here due to two reasons: 1), not a realistic boundary; 2), this assumption would result in overestimated inundated area and underestimated maximum inundation depth. Other boundaries need to be reassessed and verified through historical data analysis. For the downstream boundary condition, why not set the boundary on the actual levee or road around LOK or the HHD dike? That would be a more reasonable boundary than a random line across the "mostly flat topography". The structures on the HHD dike will have flow based on the operation, which could be applied to set the boundary condition. Also, C-4 38/Kissimmee River, C-40, C-41 are all flowing out of the model domain, outflow boundary conditions should be set up at the outlet of these canals.	The model domain will be extended to the shoreline of Lake Okeechobee. The boundary condition labeled "Outlet" that has normal depth assigned to it will be removed. Three structures along C-41A, Kissimmee River, Herbert Hoover Dike where water enters from the model domain enters Lake Okeechobee will be included in the model with appropriate stage/flow conditions.	Closed with flag. Please indicate it in the Tech Memo.	These details are now included in the memo.
Liqiong Zhang	H&H modeling	SFWMD	Dam Breach Model	4.6 Breach Parameters: It's well known that there are significant uncertainties in breach parameters. It's recommended using Monte Carlo simulation to provide a more robust statistical dam breach output if possible.	Noted. However, this is outside the scope of work.	Closed.	Closed.
Kang Ren	H&H modeling	SFWMD	CFD Wave and Overtopping Analysis	P. 5. a) To estimate the maximum wave conditions generated across the LOCAR during extreme design wind events through wave transformation modeling (STWAVE); b)  Assessment of the embankment crest and wave wall configuration based on the predicted volume of overtopping for the design wave conditions using empirical methods (EurOtop). It is acceptable to apply the STWAVE and EurOtop models to calculate the above parameters.	Noted	Closed	
Kang Ren Kang Ren	H&H modeling  H&H modeling	SFWMD	CFD Wave and Overtopping Analysis CFD Wave and Overtopping Analysis	PoP-D1 Table 3.1-3.2 "Table 3.1 shows that the maximum wind set-up (Case 1) is 1.2 ft, which is close to the calculation of 1.16 ft based on the DCM-2 formulation, while in Table 3-2, the maximum wind set-up (Case 1) is 1.0 ft, close to the calculation of 1.1 ft based on the DCM-2 formulation.  P16. Table 4-1 and Table 4-2: Maximum water level elevation = NFSL (50.6 ft) + Precipitation + wind setup; with the exception of Design Case 1 where Maximum water level = PMF water level from the PMF Rotuling Assessment (57.4 ft NAVD88) + wind setup Why would the wave run-up not be considered in this formulation, and why is the wave run-up not shown in the above tables.	Noted  The tables are intended to summarize the design wave conditions and still water levels adopted as input into the overtopping calculations. Wave run-up is not an input into these calculations, but rather calculated as part of the maximum overtopping volume estimate.	Closed	
Kang Ren	H&H modeling	SFWMD	CFD Wave and Overtopping Analysis	P. 20 Table 4-5 summarizes the results for this analysis based on the East Cell (most conservative scenario), including the percentage of overtopping waves which is a function of the 2% wave run-up height (EurOtop, 2018).  Please add the wave run-up results to Table 4-5.	Added	Closed	
Lichun Zhong	H&H modeling	SFWMD	Dam Breach Model	Peage 6/42, Section 3.0 HydroGay. It is stated that "Two dam breach conditions were evaluated: PMP and Sunny Day". A standard Dam Breach Analysis suggested a 100-yr storm condition be simulated besides PMP condition. A non-breach scenario for each storm events should also be simulated (Sunny Day condition would only have the breach scenario). Why only PMP and Sunny Day conditions were evaluated and not the other conditions?	Based on the quick turnaround, two worst case scenarios were selected and were modeled.	Open. Is this information updated with the latest model? The workshop *8/28 = 9/1/2023) shows that 5 scenarios are simulated: 3 breach scenarios: Sunny day, 100-77 2-hr, PMP; 2 no-breach scenarios: 100-yr and PMP. Please confirm and update teh responses to comments. Please include a table showing all the simulated scenarios in the tech memo.	Since the original model was developed, the dam breach model is now being run for sunny day, 100-year, and PMP for the breach scenario and 100-year and PMP for the no-breach scenario.  / Comment closed.
Lichun Zhong	H&H modeling	SFWMD	Dam Breach Model	Page 6/42, Section 3.0 Hydrology. It is stated that "for PMP breach condition, as the LOCAR Alt1 has no contributing drainage area, only the precipitation falling directly on the reservoir was considered". Although LOCAR Alt1 has no contributing drainage area, the precipitation falls on the surrounding areas of the reservoir would contribute to the inundation depth after breach happens since the surrounding areas would have water from the storm before the breach happens. Hence, the whole model domain should have precipitation. HEC-RAS now has the capability to apply gridded precipitation (with Hec-MetVue) to spatially distribute rainfall over the model domain. If this grid file isn't available, as a simplification, precipitation could have a uniform distribution across the model domain. Breach could be set to be triggered right after the 3-day design storm event.	Following scope change, a rain-on-grid model will be developed to model the PMP breach conditions applying PMP depth across the basin using uniform distribution.	9/1/2023". The workshop presentation shows that the PMP breach scenario will spatially distribute PMP precipitation	The PMP precipitation is being spatially distributed across the model domain as described in the memo.  See latest version of the dam breach modeling memo, which is Annex A-2.7 of Appendix A of the LOCAR Feasibility Study Report.  / Comment closed.
Lichun Zhong	H&H modeling	SFWMD	Dam Breach Model	Page 8/42, Section 4.2.1 Features. This section is too brief. More details are needed to show how the many canals (C-41A, C-38/Kissimmee River, C-41, C-40, etc.), levees (L-48, L-49, LD 4, L-59, L-61, etc.), structures (S83, S84, S84X, S65E, S65EX, S154, S266, S208, S72W, etc. Too many to list) in the model domain are represented in the model.	Per the scope, a limited number of water control structures were included in the modeling, however, in the next iteration of the memo, more details will be added to include information on water control structure representation in the model.	Closed.	
Lichun Zhong	H&H modeling	SFWMD	Dam Breach Model	Page 8/42, Section 4.2.1 Features. It is stated that "It was assumed to be less conservative to route the dam breach flood wave with no water in the canal systems; therefore, no changes were made to the merged DEM raster to represented canals and the Kissimmee River." This statement is confusing. Does it mean the canal cross sections were not burned into the terrain, since LURAB CPM would not have canal bathymetry since the bathymetries were under water? As a standard treatment, at least the major canals/river (C-41A, C-38/Kissimmee River, C-41, C-40, etc.) bathymetries inside the model domain should be burned into the terrain to reflect the hydraulic system in the model domain. The canals could have an initial water level set up so there'll be water in the canal, and precipitation on the model domain would also fill the canal. Either way, canals should not be treated like flat surface and canal cross sections should be burned in the terrain to capture the hydraulics system. If no recent survey data are available for the major canals, the design cross sections could be applied as a simplified solution.	The LIDAR DEM used in the modeling had well represented canals and Kissimmee River. However, following the scope change, th major canals C-41A, C-38/Kissimmee River, C-41, C-40 within the model domain will be burned in the terrain to be used in the dam breach modeling.	e Closed.	
Lichun Zhong	H&H modeling	SFWMD	Dam Breach Model	Page 8/42, Section 4.2.1 Features. It is stated "A total of 7,870 buildings were identified within the model domain. To better represent the hydraulics around built-up structures, these buildings were assigned an elevation of 10 feet above the ground and added to the merged DEM raster." For a dam breach analysis, the DEM terrain should be applied directly to get the inundation depth. Buildings details are considered in the risk assessment and loss analysis after dam breach analysis. Assign an elevation of 10 ft above the ground to the buildings could result in misleading inundation depth.	Representation of buildings will be removed from the terrain data.	Closed.	
Lichun Zhong	H&H modeling	SFWMD	Dam Breach Model	Page 10/42, Section 4.3.1 Model Mesh. This section is too brief. More details are needed to show that the model mesh setup captured the needed hydraulic details in the model. For example, breaklines should be drawn on the major roads (SRO), SROS, 8759, etc.), levees (L-48, L-49, L-59, L-61, etc.) and canal banks, since these infrastructures would serve as welrs to block flow when dam breaches and are important features in dam breach analysis. Cells along the breaklines should be refined to capture the details of the topo. A mesh independency analysis is recommended even though it is planning phase to provide reliable preliminary estimations.	Following the scope change, additional breaklines will be added to represent major roads (SR70, SR78, SR79), and levees (L-48, L-49, L0-4), L-59, L-61) and can banks (C-41A, C-38/Kissimme River, C-41, C-40) and cells along the breaklines will be reviewed to check if additional refinements are needed to better capture the details of the topo.		

Lake Okeechobee Se			ust 21 through September 1, 2023	C. 15		Is any to the term of the term		
Reviewer Name	Area(s) of Experience		Report Section Page	Significance   Significance   of Concern	Basis of Concern	Suggested action to remedy /resolve concern Response	Backcheck	2nd Response / 2nd Backcheck
	H&H modeling	SFWMD	Dam Breach Model	Page 12/42, Section 4.3.3 Bridges. The two bridges where SR70 crosses C-41A and C- 38/Kissimmer River are represented. The detail of the bridge dimensions should be included. These two bridges are bridges on major roads, but the simulated bridges do not have piers. Also, without the canal cross sections burned into the terrain, the bridge hydraulics won't be rightly represented.		The canal cross-section will be burned in the model and bridge representation will be shown in the next iteration of memo.	Closed.	
Lichun Zhong	H&H modeling	SFWMD	Dam Breach Model	Page 15/42, Section 4.5 Boundary Conditions. This section is also too brief. More details are needed to show how the upstream and downstream boundary conditions were chosen. For upstream boundary condition, it is stated that "the Lake Istokpoga regulation schedule was referred to as provided in the 6-207 pump structure book page. Zone A regulatory release of 6,900 cf swa sued as an inflow boundary condition from Lake Istokpoga in Co-41.A". Why G 207 pump structure which is on C-41 was referenced here instead of 5-68 and 5-68X, the spillways directly sending water from Lake Istokpoga to C-41A? The Istokpoga regulation schedule show that for Zone A "5-68 and 5-68X from capacity of 3000 cf s; 5-68 and 5-68X secondary capacity up to 6900 cfs". However, if LOCAR has a dam breach, it is unlikely that 5-68 and 5-68X would still have high releases. Even if regulatory releases are to be made, a firm release of 3000 cfs might be more reasonable. Or more reasonably, the regulatory releases might be stopped temporarily when LOCAR breaches. More discussion on this upstream boundary condition is needed. For the downstream boundary condition, why not set the boundary on the actual levue or road around LOX for the HID dike? That would be a more reasonable boundary than a random line across the "mostly flat topography". The structures on the HID dike vill have flow based on the operation, which could be applied to set the boundary condition. Also, C-38/Kssimme River, C-40, C-41 are all flowing out of the model domain, outflow boundary conditions should be set up at the outlet of these canals.		*-5-68 and 5-68X was referred to for the Lake Istokpoga regulatory releases. In the next iteration of the memo, the source will be corrected.  *Worst case scenario was being modeled for the dam breach modeling, and therefore, 6900 cfs was released from Lake Istokpoga along with dam breach the reservoir. However, following the scope change, 3,00 cfs will be released from Lake Istokpoga.  *The model domain will be extended to the shoreline of Lake Okeechobee to capture communities that may get inundated.  *Three structures along C-41A, Kissimmee River, Herbert Hoover Dike where water enters from the model domain enters Lake Okeechobee will be included in the model with appropriate stage/flow conditions once the data is received from the SFWMD.		
Hongying Zhao	H&H modeling	SFWMD	PMP-PMF Model	The simulated routing scenarios covered a period of 23 to 24 days, during which the total rainfall amounted to 7.2 feet. Assuming an initial water level of 5.0.6 ft NAVD and no discharge (0 c5) during the routing period, incorporating this rainfall into the reservoir will lead to peak stages reaching 57.79 ft NAVD. Analyzing the routing results, Scenario I indicates a volume removal of approximately 1.0.6 ft from the reservoir, while Scenario 2 suggests a removal of about 0.34 ft. Considering the boundary conditions in HEC-RAS, the peak stage at the C41A Canal measures approximately 31.78 ft NAVD upstream of 5-83. Notably, there are significant head differences between the reservoir and the surrounding areas, which can result in substantial seepage volumes. Understood there will be a separate section tailing about seepages. But excluding seepage from this step might result overestimated peak stages.		The DCM does not require a seepage evaluation for this analysis. Excluding seepage flow is more conservative in terms of predicting the peak stages. However, seepage flow is an additional flow from the reservoir that is not accounted for in the total allowable discharge. A seepage scanario with simple assumptions could be added to see implications with and without but there would be uncertainty associated with the seepage quantities.	sensivity testing.	During the PED phase, this seepage scenario for PMF Scenarios 1 and 2 should be simulated using the updated/improved LOCAR 3D seepage model to be prepared during the PED phase; to determine the contribution that seepage outflow from the reservoir would make to lowering the MWSL simulated in PMF Scenarios 1 and 2. If DCM-2. Design Case 1 governs the freeboard requirement for the reservoir perimeter dam, then the results from these two PMF seepage simulations could be considered in determining the required freeboard for the perimeter dam. Appendix A, Section A.3A has been updated to include the recommendation that this PMF seepage scenario be simulated using the updated/improved LOCAR 3D seepage model during the PED phase.
Hongying Zhao	H&H modeling	SFWMD	PMP-PMF Model	The 35.4 CSM is for a 10 yr event. Please check the pre/post requirement for other less frequent event.		The maximum allowable assumption during the PMP is being revised.	Open. In the revised report, the maximum allowable assumption during the PMP was increased from 658.4 cfs to 1500 cfs, but no justification was provided.	The justification for setting the maximum allowable stormwater discharge limit for the reservoir to 1,500 cfs is provided in Section A.S.3.3 of Appendix A of the LOCAR Feasibility Study Report. An abbreviated version of this justification is repeated in Section 6.1.1.2 of the main body of the LOCAR Feasibility Study Report and in Section 2.1 of the main body of the LOCAR Draft EIS Report.  // Comment closed.
Hongying Zhao	H&H modeling	SFWMD	PMP-PMF Model	In the routing model, a pump station was coded into the HEC-RAS model to represent the gated outflow culverts. What will be the dimensions for the equivalent gated outflow culver? What will be the operation rules for the gated outflow culvert to achieve the intended discharges.		This can be calculated once the flow ratings for the designed gated culverts have been determined.	closed.	
Hongying Zhao	H&H modeling	SFWMD	PMP-PMF Model	We were able to rerun of the HEC-RAS model at the District's machine. See the two screenshots of model output below. The model simulation results suggested 57.26 ft NAVD for eastern cells and 58.60 ft NAVD for eastern cells. These numbers don't match the results summarized in section 3.3 and table 8. The model simulation results suggested a maximum outflow of 665.85 cfs from Eastern cell and a peak discharge of 473.27 cfs from Western cell. These two peak discharges don't match the results summarized in section 3.3 and Table 8. The total discharges exceed the allowable discharge of 35.4 CSM.		The screenshot provided shows cell outflow (gate flow + spillway flow) while the table only refers to spillway outflow. Maximum allowable discharge is being revised, and new model files will be provided.	closed.	
Hongying Zhao	H&H modeling	SFWMD	PMP-PMF Model	The HEC-RAS model suggested different peak stages for western and eastern cells. Is the design intent to equalize the peak stages in these two cells as suggested in table 8? If yes, the dimensions of DDS-1 need to be reviewed to accomplish this		This will be consulted with the project team when the revised PMP scenarios are conducted.	closed	
Hongying Zhao	H&H modeling	SFWMD	PMP-PMF Model	From cross section 36954 to 35000, in addition to the discharges from West Cell to the canal? The peak flow increased 471 cfs? Are there any other discharges to the canal?		No discharges to C41A modeled except for cell outflow. Model is being revised and updated model files will be provided.	closed	
Hongying Zhao	H&H modeling	SFWMD	PMP-PMF Model	From cross section 35000 to 25000, in addition to the discharges from East Cell to the canal, the peak flow increased 663 cfs? Are there any other discharges to the canal?		No discharges to C41A modeled except for cell outflow. Model is being revised and updated model files will be provided.	closed	

January 2024 Agency Technical Review

Appendix H

# AGENCY TECHNICAL REVIEW REPORT – LOCAR FEASIBILITY STUDY

Lake Okeechobee Component A Storage Reservoir

**BLACK & VEATCH PROJECT NO. 418143** 

#### **PREPARED FOR**



South Florida Water Management District

24 JANUARY 2024



## South Florida Water Management District | Agency Technical Review Report - LOCAR Feasibility Study

Reviewed by:	Amy Eagis	1/24/2024
	Signature	Date
	Amr Ewais	_
	Printed Name	
Reviewed by:	J. Berswill Signature	1/24/2024 <b>Date</b>
	Jeffrey A. Beriswill	
	Printed Name	
Approved by:	Signature A m. S	1/24/2024 Date
	Jon Dinges	Date
	Printed Name	

# **Table of Contents**

1.0	Introduction			
2.0	ATR R	ATR Reviewer Resumes		
3.0	Charge Questions			
4.0 Summa		nary of Review	. 3	
	4.1	Document Quality Control	. 3	
	4.2	Table of Comments and Resolutions	. 3	
	4.3	Significant or Unresolved Comments	. 4	
5.0	Signif	icant Correspondences	. 4	
6.0	Techn	ical Review and ATR Certification	. 4	
7.0	Limita	tion	. 4	
	_	PENDICES		
	_	Reviewer Resumes		
	ndix A. ndix B.	Guidance to Reviewers		
	ndix C.	Table of Comments/Resolutions		
	ndix D.	Significant Correspondences		
	ndix E.	Statement of Technical Review		
	ndix E.	ATR Certification		
Appei	iuix F.	ATR Certification		
LIST	OF TAI			
Table	1	List of Reviewers	. 2	
Table	2	Review Comment Level of Significance	. 4	

# 1.0 Introduction

The purpose of the Lake Okeechobee Component A Storage Reservoir (LOCAR) is to construct a 200,000-acre-feet (ac-ft) reservoir for storing water north of Lake Okeechobee during wet periods. This stored water will be used during dry periods, providing operational flexibility to draw and store water from both the lake and the basin to enhance its littoral ecosystems. LOCAR, also known as Component A in the US Army Corps of Engineers (USACE) Central and Southern Florida Project Comprehensive Review Study: Final Integrated Feasibility Report and Programmatic Environmental Impact Statement (a.k.a. Yellow Book), is a crucial element of the Comprehensive Everglades Restoration Project (CERP). CERP, approved by Congress as a framework for natural system restoration under Section 601 of WRDA 2000, comprises 68 components.

The primary objective is to detain water during wet periods, releasing it to Lake Okeechobee during dry periods, with a storage goal of 200,000 ac-ft. Augmenting storage capacity north of Lake Okeechobee will enhance flexibility in timing and water distribution to the lake, Northern Estuaries, and throughout the Lake Okeechobee Watershed. Storing water during wet periods will mitigate the duration and frequency of both high and low water levels in Lake Okeechobee, which are stressful to the lake's littoral ecosystems and result in damaging discharges from the lake affecting downstream estuary ecosystems.

The South Florida Water Management District (SFWMD) is the state agency responsible for managing water resources in south Florida and serves as the non-Federal sponsor for Federal water resources projects, including the Central Everglades Restoration Project (CERP).

SFWMD commissioned the development of a Feasibility Study (FS) to document the effects of implementing LOCAR. The FS has been prepared pursuant to Section 203 of the Water Resources Development Act (WRDA) of 1986, as amended, for submission to the Assistant Secretary of the Army for Civil Works (ASA[CW]). The Jacksonville District, U.S. Army Corps of Engineers (Corps), is the federal agency acting on the District's behalf and intends to prepare a National Environmental Policy Act (NEPA; Title 40 of the Code of Federal Regulations (CFR), Chapter V, Parts 1500 through 1508) assessment to support the ASA(CW) review of the FS. SFWMD initiated the LOCAR FS in 2023 as the non-federal interest in response to Florida Governor's Executive Order 23-06.

In accordance with USACE Engineer Regulation (ER) 1165-2-217, an Agency Technical Review (ATR) of the FS is required and the ER enables engagement of engineering consulting firms to conduct the ATR. Accordingly, SFWMD selected Black & Veatch Corporation (Consultant) to conduct the ATR services as independent review in accordance with the ATR process in Engineer Regulation (ER) 1165-2-217, Civil Works Review Policy, dated 1 May 2021. The purpose of this report is to provide a summary of the ATR as outlined in Section 5.10 of ER 1165-2-217.

As per the scope of work provided by Black & Veatch to SFWMD under EXHIBIT "B-9" STATEMENT OF WORK - CONTRACT NO. 4600003988-W010 - Lake Okeechobee Component A Storage Reservoir (LOCAR) Feasibility Study, This ATR report is based on the following:

The ATR team of reviewers is to perform an independent review of the PDT work and is not to make project decisions. The Project Delivery Team (PDT) of the South Florida Water Management District (SFWMD) is responsible for the work product/design.

- The corporate intent is for the ATR process to ensure overall technical analyses and approaches are correct and compliant with all pertinent USACE guidance to achieve high quality work products and facilitate vertical alignment early in work product development.
- The level of review provided in this report is commensurate with the significance of the information being provided by SFWMD.

## 2.0 ATR Reviewer Resumes

For all disciplines required for the ATR listed below, each of the personnel meet the requirements of Level 3 reviewers having a minimum of 15 years of specialized experience and being a recognized expert in their field except for Jhon Arbelaez-Novak, who has 12 years of experience. The following is the list of reviewers and their associated disciplines.

Table 1 List of Reviewers

Reviewer Name	Discipline
John Bianco, PE	ATR Project Manager/Environmental Engineer
Jeff Beriswill, PE	Team Leader/Geotechnical Engineer
Amr Ewais, PhD, PE	Geotechnical Engineer
Todd Schellhase	Structural Engineer
Heriberto Torres	Civil/Construction Engineer
Zan Kugler	Mechanical Engineer
Joe Santogatta	Electrical Engineer
Kevin Shelton	Environmental Scientist
Renee Murch	Hydrologic & Hydraulic Modeler
Terry Hull	Hydrologic & Hydraulic Modeler
Todd Bednar	Cost Estimator
Bryce Weinand	Climate Change
Dave Friesen	Real Estate
Drew Ackerman	Water Quality Modeling
Dusty Miller	Environmental
Eric Gates	Environmental
Jhon Arbelaez-Novak	Environmental

Resumes for each of the reviewers are provided in **Appendix A**. The list of reviewers and their resumes were provided to SFWMD on December 14, 2023. Additional reviewers were added for specific areas of expertise in climate change, real estate, water quality modeling, and other environmental/permitting issues. The mechanical engineer was also changed due to staff availability.

# 3.0 Charge Questions

The ATR Team reviewed the work products against published guidance in general accordance with Appendix C.2 of ER 1165-2-217. In addition, a brief Guidance for Reviewers document was developed and provided to the ATR Team during project orientation (see **Appendix B**).

# 4.0 Summary of Review

### 4.1 **Document Quality Control**

The Document Quality Control (DQC) procedure was implemented to ensure the ATR was conducted in accordance with ER 1165-2-217 and aligned with the scope provided by Black & Veatch to SFWMD under EXHIBIT "B-9" STATEMENT OF WORK - CONTRACT NO. 4600003988-W010 - Lake Okeechobee Component A Storage Reservoir (LOCAR) Feasibility Study. The quality control procedures were conducted by both by Black & Veatch and SFWMD.

DQC was conducted by the Reviewers' team lead in Black & Veatch and the SFWMD technical lead or under their supervision ensuring:

- All sections of the feasibility study were reviewed in timely manner.
- Each reviewer provided at least one comment.
- Each reviewer considered the Charge Questions described in Section 3.
- All reviewers adhered to the Guidance for Reviewers in providing their comments outlined in Appendix B.
- Timely delivery of all specified deliverables.

#### 4.2 Table of Comments and Resolutions

The ATR Team had 163 comments on the FS documents provided by SFWMD. The comments were input in the spreadsheet template provided by SFWMD and are provided in **Appendix C**. For each comment the significance, basis for the concern, and suggested remedy were provided.

All of the 163 comments were resolved as documented in **Appendix C.** The Project Development Team(PDT) reviewed each comment and provided a response. If necessary, the ATR Team provided a backcheck comment to the response, which was then followed by a second response from the PDT. When the PDT made a modification to the existing documentation, the ATR Team reviewed the modifications that were provided using "Track Changes". Many of the comments were agreed by SFWMD and the PDT to be addressed in the subsequent preconstruction engineering and design (PED) phase of the project.

#### 4.3 Significant or Unresolved Comments

The level of significance was based on the guidelines provided in **Table 2**.

Table 2 Review Comment Level of Significance

Level	Description	
Critical	Fundamental issue highly likely (near certain) to influence plan selection, justification, or ability to implement. Tagged as critical in comments.	
High	Fundamental issue that has a 50% or greater chance to influence plan selection, justification, or implementation	
Medium	Fundamental issue that has less than 50% chance to influence plan selection, justification, or implementation	
Low	Technical, legal, or policy discrepancy/inconsistency that affects clarity, understanding, or completeness of study documents, but does not influence plan selection, justification, or implementation	

Based on the criteria in **Table 2** most of the comments were low to medium levels of concern. Ten comments were considered to be high levels of concern in the areas of Real Estate, Socioeconomics, Pump Station Design, Groundwater, and Geotechnical, as detailed in **Appendix C.** All the high concern comments were resolved.

# 5.0 Significant Correspondences

The ATR review was expedited with the majority of the correspondences relating to schedule and information sharing. Three key correspondences from early in the review process consisted of the following:

- Submittal and Acceptance of Reviewer Qualifications
- Submittal and Acceptance of Work Plan
- Orientation Meeting Memorandum

**Appendix D** includes emails for the submittal and acceptance of the Reviewer Qualifications and the Work Plan, as well as the Orientation Meeting Memorandum.

# 6.0 Technical Review and ATR Certification

The ATR Technical Review Certification and the ATR Certification are provided in **Appendices E and F**, respectively. They were prepared based on the templates provided in Appendix D of ER 1165-2-217.

# 7.0 Limitation

The ATR was performed in accordance with ER 1165-2-217, dated 1 May 2021 and in accordance with generally accepted engineering principles and practices. The review is limited to the information provided by SFWMD and our understanding of the project. Neither design calculations nor field investigations were conducted by Black & Veatch. No other warranty is expressed or implied.

## **Appendix A.** Reviewer Resumes

BLACK & VEATCH A-1

### John Patrick Bianco, PE

#### Civil Works PM | Dam & Levee Safety | Black & Veatch

John Bianco is a Senior Civil Works Project Manager at Black & Veatch [August 2020 - Present] possessing over 40 years of US Army Corps of Engineers (USACE) experience involving water resource projects. John most recently served as the HQUSACE's Senior Technical Advisor for Dams/Levees as well as the Special Assistant for Dam Safety. Previously he was a key strategic leader within USACE's North Atlantic Division (CENAD) as the Chief, Business Technical Division (BTD) and Chief, Sandy Coastal Management Division. At CENAD he executed the Technical Director duties for CENAD's Regional Production Center (RPC) and was the Regional Dam Safety (DSO) and Levee Safety Officer (LSO). Was technically responsible for the structural integrity and the key life safety aspects of over 50 dams (USACE owned) and 200+ levee segments/systems (either federally owned & operated by USACE or were federally designed and turned over to local sponsors for operations and maintenance (O&M) activities). During the past 5 years, John served 4 of those years as the USACE (DoD) representative on multiple National Committees for FEMA that included the Interagency Committee on Dam Safety (ICODS) and the National Dam Safety Review Board (NDSRB). He was also the lead USACE Senior Advisor for DoD dams located on Army, Air Force, Navy and Marine Installations and was instrumental in the Army's adoption, utilization and application of Portfolio Management, Consequence Assessments, and Risk-Informed Decision Making. During his career, Mr. Bianco has performed detailed technical hydrology and hydraulic design on numerous levee/floodwall projects located within Northeastern US that included the Passaic River Main-Stem Flood Damage Reduction project (> \$2 B), located in Northern, NJ; the Green Brook Flood Damage Mitigation Project (> \$ 500 M), and numerous others. He has extensive experience with civil works dams, levees, floodwalls, fill/dune coastal projects, large size diversion tunnels, channels, bridges and various line-of-protection interior drainage facilities. He also has strong familiarity with USACE's planning, design, construction, rehabilitation and major modifications repairs associated with civil works infrastructure.

#### **WORK EXPERIENCE**

United States Army Corps of Engineers (USACE); Washington, DC & Avon-by-the-Sea, NJ | June 2016 – June 2020

#### USACE Senior Technical Advisory and Special Assistant for Dam Safety. Served at HQUSACE

performing a wide variety of National leadership roles within the USACE Dam Safety Community of Practice (CoP). Assigned as the lead for USACE responses to Congressional inquiries related to the Oroville Dam Spillway Incident; designated lead coordinator for Inter-Agency collaboration effort seeking to synchronize responses between USACE, FERC, FEMA and BoR; has supported the USACE PROSPECT Training course in developing newly improved training module sessions for USACE internal Dam Safety DS-101 and DS-102 training sessions; has been the HQ proponent assigned to improve effectiveness and efficiencies within the geographically dispersed Regional Dam Safety Production Centers; member of the USACE Dam Senior Oversight Group (DSOG); Chair of the Dam Safety Steering Committee (DSSC); have led, participated on and been heavily engaged in key project decisional briefs with HQUSACE Senior leadership and ASA(CW) staff members. Has also briefed HQ Senior leadership with regard to USACE's Response and Recovery actions for past and many recent large scale hurricane activities (Harvey, Irma, Maria, Florence, Michael) and other major natural disasters across the Mid-west, the Central US, PR and in North/South Carolina.

#### Key and/or selected assigned activities from June 2016 to June 2020:

Lead USACE Senior Technical Advisor with regard to Department of Defense (DoD) - Dams on Installations. Lead USACE senior level technical support individual assigned to drive, coordinate and standardize USACE-wide support to the DoD Dam Safety Programs for Army, Air Force, Navy and Marines. Support plans developed have included the application/utilization of USACE support services to include Portfolio Management (PM), Consequence Assessments (CAs), Risk-Informed Decision Making (RIDM) processes aimed to improve effective use of limited resources (manpower and funding) in strategic investment decisions. Efforts have been designed to enhance USAC's critical dam safety technical support to G9 (formerly



OFFICE LOCATION
Overland Park, Kansas

#### **EDUCATION**

MS, Environmental Engineering, Johns Hopkins University, 1982

BS, Civil Engineering, Rutgers University, 1977

### PROFESSIONAL REGISTRATION

PE – Civil - 1984, NJ, 24GE02966900

PROFESSIONAL ASSOCIATIONS

ASDSO USSD

YEAR CAREER STARTED 1977

YEAR STARTED WITH B&V 2020

OACSIM), HQIMCOM and Land Holding Commands (LHCs) while creating new methodologies, processes and procedures for use within the Army Command levels. Currently working with Army command in finalizing development of USACE Support Plan for Army Dams that includes the rewriting of AR 420-1 and DA Pamphlet 420-1-3. Have developed & led presentations for USACE Support Plan to DSSC, DSOG and HQUSACE Senior Leadership. Led activities with regard to the selection and adoption of USACE's Lead District (Ft Worth) in support to the Army Dam Safety Program.

Lead USACE individual assigned to the 2016 Independent External Peer Review (IEPR). Assignment included the initiation, coordination and finalization of all sites to be visited during 1-year review of the USACE Dam Safety program including HQUSACE, RMC (East & West), DSO Workshop (Galveston, TX), DSOG briefings, three MSC's, three Districts and three Projects, as well as the Agency wide coordinator for the development of USACE detailed Responses Plan to the IEPR's 14 findings/35 recommendations. Worked to establish with USACE a continual follow-up action plan to ensure implementation of the 2016 IEPR Dam Safety improvements occur within a time phased approach across the Agency.

RMC Activities, DSOG's and RARG's. Have attended and actively engaged thru participation at multiple DSOG meetings in support to RMC Director (Chair). Have participated and dialoged with regard to USACE Safety Program Priority meetings that generate a rank-ordered listing of Fiscal Year planned activities to include Work Plans for current budgetary funding opportunities. Acted as the technical champion within USACE by urging the study of Non-breach flooding scenarios associated with operational releases in light of risk communication workshop priorities. Have attended, participated and led research related discussions at USACE's 2019 Engineering Research Development Center (ERDC) Innovation Summit (Sept 2019) that linked cross cutting technologies spanning multiple organizational and Engineering disciplines. Was heavily involved with USACE's Research Area Review Group (RARGs) by aiding in the development of critical R&D strategies investing limited funding by priority for the Navigation business line, the Flood Risk Management (FRM) business line, the Dam and Levee Safety program and the Environmental Community of Practice. Utilized "Engineering with Nature" concepts to bridge items of concern among the key entities.

National Committees – Assigned as the USACE lead to FEMA's Interagency Committee on Dam Safety (ICODS) and the USACE alternate to the National Dam Safety Review Board (NDSRB). These committees/organizations are assigned to collaborate with and fully support FEMA's mission within the National Dam Safety Act. Served as the Department of Defense (DoD) representative at ICODS/NDSRB Meetings, which includes levee safety. Coordinated and reported back to FEMA and other Federal, State, Local and Academia participants on all assigned USACE efforts spanning from sub group proceedings to special high-level Board actions. Worked closely with FEMA dam safety representatives in developing key implementation guidance for roll-out methodologies of their \$400 Million High Hazard Potential Dams Grants Program that spans across all 50 States. Prepared presentations, briefings and assigns tasks, as necessary, to USACE subject matter experts (SME) to assist ICODS or NDSRB with their understanding of the technical challenges, potential issues and realistic opportunities in the advancement of the National Dam Safety Program within the United States.

#### AECOM Technical Engineering Services; Piscataway, NJ | September 2013 – June 2016

Senior Manager for Major Projects: After joining AECOM in September 2013, Mr. Bianco continued with design, development and coordination of large scale life safety projects that included the performing of dam and levee safety inspections; review and oversight of the Northampton Levee/Floodwall Project, in MA and the Port Alleghany Levee/Floodwall System in PA; independent technical review of the South River Levee/Tidal Gate facility in northern NJ; performed detailed inspections and report documentation on the North Ellenville Levee System in upstate New York and the South Orange Levee System in Orange, NJ; and, was the lead technical designer for the Passaic Valley Sewage Commission (PVSC – Newark, NJ) for their Levee/Floodwall design. He also served played a key role as a National Technical Advisor within AECOM's Dam/Levee Safety Programs and development of the Flood Response/Recovery Strategies. Has been working with and leading design teams associated with projects for Federal, State and Municipal clients that own and operate a portfolio of dams and levee systems. Has been actively engaged in supporting State Agencies connected with FEMA's Emergency Action Response and Recovery efforts following major disasters.

Colorado Front Range Flooding, Project Management Office (PMO) Assistance to State of Colorado [Sept2013 – Dec2013] - Served as AECOM's senior technical advisor to the Governor appointed Colorado Recovery Officer (CRO) and Governor's staff. Provided hands-on technical support to the State's response and recovery efforts associated with the devastating September 11-14, 2013 flooding along the Front Range. Developed processes to streamline and provide the CRO with real-

time situational awareness for timely and prioritized assignments of limited field resources. Strategies targeted areas that were severely devastated from the flood event with water, food and shelter given the highest response priorities. AECOM support to the CRO PMO effort was ultimately intended to assist the State of Colorado in expediting the short, mid and long-term recovery process of impacted entities (residents, municipalities, communities and counties) to normalcy and maximize efficient and effective use of FEMA's Hazard Mitigation and HUD's Community Development Block Grant – Disaster Recovery funds (CDBG-DR).

Air Force Dam Safety Management Program Facility Criteria (AF-DSMP) [Sept2014 - Dec2015]. Was the principal writer/developer of this assignment to Air Force by developing a comprehensive and streamlined plan to effectively, efficiently and safely manage their National inventory of dams. Prepared the Facility Criteria (FC) document (FC 3-310-09) to bring AF policies, procedures and methodologies into compliance with FEMA's Federal Guidelines for Dam Safety. The FC guidelines encourage that strict dam safety standards, practices and procedures be employed by all AF field offices having projects identified within the National Inventory of Dams (NID). Visited 22 of 39 Air Force dams including all designated high (5) and significant (3) hazard potential dams located at the US Air Force Academy, Colorado Springs, CO; Arnold Air Force Base, Manchester, TN; and, Joint Base McGuire-Dix-Lakehurst (JB-MLD) in Central, New Jersey. Coordinated closely with USACE, the USBoR and FEMA dam safety engineers during the early development phase to rapidly develop an understanding of the latest technical guidance (if any), identification of major revisions under consideration and an estimation of what/when new guidance may be issued potentially impacting the direction of the Air Force FC. Prepared the FC emphasizing that life and public safety are paramount but fully recognized that detrimental consequences to economic concerns (property damage), environmental issues and the loss-of-use of the facility (inability to meet mission execution) are significant and contributing factors when considering how to manage their existing inventory of dams. Documented and initiated the strategic framework for portfolio prioritization schemes to aid Air Force in racking and stacking projects.

NYCDEP Class B Dams within New York State – Technical Engineering Assessments [Mar2015 - Sept2015]. Performed duties as the technical design manager for the development of five (5) engineering assessments for Seven Hills, Muscoot, Lake Gleneida, Lake Gilead, and Kirk Lake Dams. Analysis were prepared in response to NYSDEC regulatory guidance and team was provided a very short timeline to produce these technical documents. Assembled and lead the technical team that assessed the geotechnical and structural stability of each dam, oversaw and reviewed the hydraulic assessments of the hazard classification (dam break analysis) at each dam, as well as the hydrologic and hydraulic ability of each project to pass the criteria designated Spillway Design Flood (SDF) and ability to meet NYSDEC drawdown criteria timelines for the spillway and outlet work structures. Led the writing, documenting and preparation of individual reports for delivery to the client and NYSDEC on a very tight timeline (five months – start to finish).

Passaic Valley Sewage Commission (PVSC) PMO – Design of Levee/Floodwalls, Newark, NJ [Apr2015 – June 2016]. Assigned as the Design Leader within the AECOM|HDR JV for the floodwall portion of a suite of FEMA related funding projects (powerplant, storm drainage system, pump stations and floodwall). Projects are to substantially improve PVSC's plant resiliency and operational capability during future flood/storm surge events. Contributing FEMA funding is a direct response to the PVSC facility being heavily damaged and taken off line during Superstorm Sandy in late October of 2012. The JV team is currently developing the preliminary design (~ equal to a 30 % Concept) for two (2) independent ring floodwalls to protect the Nation's 5th largest Water and Waste Water Treatment Plant (WWTP). Technical design includes coastal engineering analysis and modeling (wave dynamics, wave forces, MIKE21 modeling, vessel impact analysis and developing overtopping rates), accommodating sea level change (SLC) and freeboard determination with technical support encompassing structural design and analysis (floodwall geometry, foundations, width, pile support techniques that include either micro-piles or H-piles or soil founded support over existing tunnel features, swing and roller gate at closure sites, man-door gates at Newark Bay frontage; geotechnical design and analysis for seepage and stability analysis of an existing berm feature, developing pile capacity curves as floodwall support features; civil site layout including plans and profiles, gate closure features, layouts and sizing, and preliminary and detailed cost engineering and estimating. Leading the team to develop a detailed Basis of Design Report (BODR) to be utilized within an RFP to acquire the Final Designer for the floodwall. CWE ~ \$ 100 million.

North Ellenville Levee/Floodwall Systems (New York) & the South Orange Levee/Floodwall Systems (New Jersey) — Periodic Inspection Reports (PIR) [October 2015 — June 2016]: Performed and led the technical aspects of the Periodic Inspections (PI) of the North Ellenville Flood Risk Management Project (FRMP) to include assessments of the general condition based on a review of available data and visual on-site inspections. The PI process included a thorough review of

operations and maintenance (O&M), operational adequacy, structural stability, and historical design criteria. Inspections were intended to identify pertinent levee safety issues, to facilitate an understanding the changes in current design standards and to foster communication with the public sponsor about the FRMP's overall condition. The integrity (to function as intended) of a flood damage reduction system depends on numerous and constantly changing internal and external conditions and is evolutionary in nature and through continued inspection, maintenance, repair, and rehabilitation can there be a reasonable chance that safe conditions can be maintained. USACE has moved to a more pronounced risk analysis process to manage levee systems that includes (1) risk assessment, (2) risk communication, and (3) risk management. For levee systems, the risk is the likelihood of inundation of the protected area and its adverse consequences. Inundation can result from levee breaches, overtopping, or poor interior drainage. Adverse consequences include the loss of life, property and income, undesirable environmental effects and the loss of use of the system if significantly damaged or rendered non-functional against a future storm event.

Rebuild by Design (RBD) – New Meadowlands Project, Feasibility Study, EIS, Design and Construction Administration Services [February 2016 – June 2016]. Assigned as the Flood Risk Mitigation Design Leader and was responsible for the initial layout and design of coastal impacted levee/floodwall systems being proposed along the Hackensack River. Utilized prior technical experience related to civil works facilities that included dams, levees, floodwalls, seawalls, bulkheads, beachfill/dune coastal projects, large size diversion tunnels, channels, bridges and various types of interior drainage facilities for these levee/floodwall systems. Gathered, reviewed and acquired relevant existing data and documents pertaining within the project area to develop conceptual layouts into workable and logical alternative project alignments. Initiated evaluation on a potential surge barrier to be located downstream of the proposed project site. Reported data and data gaps to NJDEP with a detailed collection plan to fill data gaps. Led design team efforts in preparing plans for feasible alternative components associated with levee/floodwall alignments. Prepared design assessments for consolidated progress actions to meet upward NJDEP and HUD reporting requirements. Attended, detailed and presented key levee/floodwall layout concepts/alignments at meetings with NJDEP staff supporting the updating of impacted community relation efforts.

#### United State Army Corps of Engineers (USACE); Brooklyn, NY | 2003-2013

Chief, Business Technical Division, GS-0810-15. Planed, directed and independently managed resources, fiscal allocations and activities of CENADs Business Technical Division (BTD). Set broad policies, objectives and strategic goals of subordinate staff in developing the technical members of the region's 1,400-member Engineering and Construction (E&C) involved in workload exceeding \$2.0 billion per year. Actively led regional subject matter experts consisting of 10-18 technical members including: Dam & Levee Engineers, Geotechnical, Structural, Mechanical, Electrical, Architectural, Construction Management, Hydrology, Hydraulic, Coastal, Environmental, Cost and Value Engineering disciplines. Maintained close contact with national BTD Chiefs, HQUSACE and North Atlantic regional E & C technical leadership. Worked through the regional and/or national teams to influence policies and procedures by elevating/bringing regional issues to national forums for discussion, debate and resolution. Maintained Life and Public Safety issues (within regional Dam, Levee, Bridge and Hydraulic Steel Structures Safety programs) as highest priority; worked to increase utilization of Regional Technical Specialists (RTS) to improving the overall quality of engineering and construction products delivered to Military, Local, State and Federal customers. Executive Technical Director with final and authoritative Leadership over the North Atlantic Division (CENAD) Regional Production Center (RPC) - New England District (Dams and Hydraulic Steel Structures (HSS)), Philadelphia (Bridges) and Baltimore (Levees) Districts. Briefed, interacted and led technical discussions within CENAD's and USACE's executive leadership and governance boards: Regional Command Council (RCC); Regional Management Board (RMB); National Management Board & National Command Council. Chaired A/E Section Panels as requested/required to assist subordinate Districts in executing their complex mission responsibilities. Deployed in support of USACE efforts to assist hurricane teams for Katrina, Irene, Lee & Sandy for response and recovery efforts within the impacted areas.

Key Project via USACE - Hurricane Sandy Recovery Efforts [November 2012 - June 2013]. Assigned to lead a new mission as the Chief of the North Atlantic Division's Sandy Coastal Management Division. Responsibilities included the establishment of the organization; locating office space for 22 new team members; hiring temporary and permanent staffs; managing 5 major program areas (Flood Control and Coastal Emergencies; Operations & Maintenance; General Investigations, Authorized but Unconstructed projects; & On-Going Project Studies); overseeing multi-State Public Affairs efforts/Strategic Messaging for media interests. Provided technical management and oversight to the \$4.5 B recovery efforts assigned to the North Atlantic region by establishing Command & Control over Sandy mission response & recovery efforts that include an Integrated Master Schedule (centerpiece for Mission Execution) for 153 discrete USACE projects; coordinated relationships among numerous Federal, State and local Agencies, Local Sponsors, Academia, Non-Governmental groups and the general public, incorporated

National Disaster Recovery Framework efforts (Presidential Task Force) and the Federal Disaster Coordinating Officer, Joint and Recover Field Offices within the New York/New Jersey impacted area. Led a national USACE technical team to revise current engineering & scientific design criteria/standards within USACE's Coastal Engineering Manual (CEM) to properly account for global Sea Level Rise (SLR) and Climate Change (CC).

#### United State Army Corps of Engineers (USACE); Brooklyn, NY | 1998-2003

Infrastructure Team Leader; GS-0810-14. Technically managed all team activities in support of CENADO's E&C mission by supervising a staff of 10-12 technical specialists in the areas of Architecture, Environmental, Geotechnical, Mechanical and Structural Engineering. Served as a Divisions regional technical specialist identifying/assembling national USACE teams to accomplish difficult and/or complex missions assigned to CENAD. Actively leader within Corps team of Hydrology and Hydraulic experts focusing on returning the Corps of Engineers to a world-class engineering organization. Designated as Project Manager by HQUSACE's to lead a national Corps-wide review team in support of the FTA's & NYC's \$4.3 Billion MTA/LIRR East Side Access project. Was engaged and a supportive Corps member in response to the World Trade Center, Pentagon attacks and follow-up global Army operations. Developed and implemented strategies for detailed thematic enterprise GIS overlays in connection with Future Operations assessment analysis dealing with Military Planning purposes. Maintained a strong commitment to subordinate employees by working with them to reshape/adjust their professional careers due to mission and functional changes.

#### United State Army Corps of Engineers (USACE); Various Locations | 1990-1998

Senior Hydraulic Engineer. Served as a key senior USACE National independent technical consultant in the fields of hydrology, hydraulics (H&H) and coastal engineering for all USACE for the planning, design and operation of water resource projects and planning investigations. Applied technical expertise against a broad range of policies, laws and regulations, procedures and methods. Developed technical criteria and guidelines for national policy implementation dealing with risk and uncertainty applicable to dams, levees, flood-risk damage reduction projects and the Corps Coastal Engineering Program. Served as HQ's R & D Program Manager for the Coastal Engineering program and co-chaired the national Tidal Hydraulics Committee. Worked with HQ's staff on full development of technical engineering and operational policy modifications pertaining to highly controversial levee vegetation management practices. Provided authoritative technical policy interpretation in response to MSC and District questions regarding H&H design within programs or individual project elements as well as large complex systems.

Passaic River Basin Levee/Floodwall Project & Multi-Intake Diversion Tunnel designs: Served as final technical authority and was fully responsible for planning, scheduling and the adequacy of all portions of the hydrology, hydraulic, civil site layout, cost engineering and structural elements of the \$2 Billion Passaic River Flood Damage Reduction Project. Used independent and technical engineering judgment while exercising a full range of supervisory control over 14-28 civil, hydrologic, hydraulic, coastal, structural, CADD specialist & cost estimating personnel. Developed detailed Scope of Works (SOW's) & negotiated numerous task orders for large scale brokered segments with 5-7 Corps Districts (US wide) and 8-12 National/Local A/E firms. Planned & negotiated A/E design support contracts for levee designs, flood gates, hydraulic grade control weirs, CADD support contracts, tunnel design and complex inlet/outlet structures. Coordinated, scheduled & reviewed detailed multi-dimensional numerical models developed by Engineering Research Developmental Center (USAC E – Vicksburg) and St. Anthony Falls Hydraulic Labs. Directed and performed risk & uncertainty studies for critical levee & tunnels elements. Worked closely with widely dispersed virtual design teams to minimize feature cost, reduce environmental impacts, gain resource agency approvals and local sponsor acceptance of the Passaic Recommended Plan. Articulated technical policies & design features within USACE, resource agencies, other federal, state and local agencies as well as the local sponsor - NJDEP. Attended and presented as the technical leader at over 100 public meetings throughout northern New Jersey.

#### **Earlier Federal Service - - - ALL Employment with USACE:**

- Hydraulic Engineer; New York City, NY | 1985-1990
- Hydraulic Engineer; Baltimore, MD | 1978-1985
- Junior Engineer in Training (JET); Tulsa, OK | 1977-1978

### Jeffrey A. Beriswill, P.E.

#### Southeast Dams Practice Lead

Mr. Jeffrey Beriswill has more than 37 years of geotechnical design and construction experience. His expertise includes numerous types of water supply reservoirs, tailings dams, process water cooling ponds, and dredged materials management areas within a variety of geologic settings. In addition, Mr. Beriswill has been involved in dam inspections, forensic evaluations, and dam rehabilitation projects. He has also been involved in geotechnical investigations and foundation designs for a variety of structures such as pipelines, intake structures, retaining walls, spillways, and commercial buildings. He has managed the design and/or construction QA/QC of over 60 miles of cutoff wall systems in a variety of geologic settings and 70 miles of soil-cement and roller compacted concrete dam facings. His experience includes the design and construction of construction shoring systems, cofferdams, and several deep cutoff wall systems.

Mr. Beriswill's extensive knowledge and experience directing activities associated with water resources and geotechnical projects range from market development, technical reviews, engineering analyses and supervision, and organization of field and laboratory testing programs. His broad background allows him to effectively and efficiently plan and operate projects on time and within budget. He is responsible for all aspects of project management for geotechnical and multidisciplinary projects.

#### PROJECT EXPERIENCE

South Florida Water Management District | C-43 Reservoir Package 4 Engineering During Construction; La Belle, Florida | 2019 - ongoing

**Project Manager – Black & Veatch.** Providing Engineering During Construction (EDC) services for the \$530 million construction of 19 miles of reservoir embankment, canal improvements, and 15 ancillary water control structures for the 10,500-acre C-43 Reservoir located adjacent to the Caloosahatchee River. The dam is an earthen embankment with soil-cement slope protection within the interior. Seepage control consists of 19 miles of an approximately 70-foot deep soil-bentonite cutoff wall, vertical chimney and horizontal sand drains, and a toe drain. Work includes review of submittals and requests for information by the contractor, evaluation of potential change orders and value engineering proposals, and completion of design changes, as required. Full-time resident engineers verify and review results of the contractor's quality control program and the District's quality assurance program. \$9.3M

## Palm Beach Aggregates, LLC | C-51 Reservoir; Palm Beach County, Florida | 2010 - ongoing

**Project Manager – Black & Veatch.** Design, permitting and engineering during construction for a water supply reservoir with more than 70,000 acre-feet of storage volume constructed in a limestone quarry. The project includes over 5 miles of soilbentonite cutoff wall through limestone and soil, and 250,000 cubic yards of roller compacted concrete within a 6,000-foot long auxiliary spillway and the interior slope of the perimeter embankment. \$5M.



OFFICE LOCATION
Tampa, Florida

#### **EDUCATION**

Master of Civil Engineering (Geotechnical), University of Florida, 1987

Bachelor of Science, Civil Engineering, University of Florida, 1984

### PROFESSIONAL REGISTRATION

PE - 1989, FL, 41823

PE - 1991, GA, 021237

PE - 2015, NC, 022671

PE – 2019, SC, 36971

PE - 2016, IL, 062.067791

### PROFESSIONAL ASSOCIATIONS

- Society for Mining,
   Metallurgy, and Exploration
- American Society of Dam Safety Officials

YEAR CAREER STARTED 1986

YEAR STARTED WITH B&V 2018

### South Florida Water Management District | L-8 Reservoir, Pump Station, and Inflow Structure Design/Build; Palm Beach County, Florida | 2012 - 2014

**Project Manager – Amec Foster Wheeler.** Supported the Archer Western/Jacobs design-build team by directing portions of the final geotechnical design and development of construction plans associated with the modifications to the existing L-8 Reservoir in Palm Beach County to include a pumping station and associated inflow structure more than 40 feet below sea level. The project also included placement of revetment materials on the upstream embankment slope to protect against wave action. The lower portion of the earthen embankment was armored with roller compacted concrete utilizing on-site processed aggregates, while anchored turf reinforced vegetative mat was used on the upper portion of the slope and crest road. Provided assistance in seepage and stability modeling for dewatering and rapid drawdown conditions. Also, assisted in the roller compacted concrete mix design and development of detailed construction specifications and drawings.

## South Florida Water Management District | STA-1W Expansion No. 1 Design and Construction; Palm Beach County, FL | 2014-2018

Project Director - Amec Foster Wheeler. Provided geotechnical engineering support services to MWH Americas, Inc. for the site investigation and design of a 6,500-acre expansion of the STA-1W stormwater treatment area located immediately west of the Arthur R. Marshall Loxahatchee National Wildlife Refuge. The project is a component of the Restoration Strategies projects identified to assist in meeting the Water Quality Based Effluent Limit (WQBEL) that would achieve compliance with the State of Florida's numeric phosphorus criterion as determined by the EPA. The project included the design of embankments, canal conveyances, spreader canals, culverts, and spillways. Directed the collection of field and laboratory test data, lead the development of the geotechnical data report and the geotechnical design report, completed seepage analyses for selected levee and control structures, and assisted in the development of the preliminary design report. Also provided the resident engineer and engineering support services during construction. \$2M

#### U.S. Army Corps of Engineers | C-44 Reservoir Phase 1 Construction; Martin County, Florida | 2013 - 2015

**Project Director – Amec Foster Wheeler.** Responsible for providing geotechnical support to the construction contractor, Phillips & Jordan, Inc., for the first phase of construction of a water supply reservoir and associated stormwater treatment areas. The project included construction of an intake canal from the existing C-44 Canal and two permanent access roads. Tasks included development of the construction quality control plan, set up and operation of an on-site laboratory approved by USACE, field inspection and testing of earthwork and concreter, and engineering support relating to design and constructability issues associated with the project.

#### Manatee County | Lake Manatee Dam Phase | Repairs; Bradenton, Florida | 2014 - 2015

**Project Director – Amec Foster Wheeler.** Oversaw design, permitting, and construction management of emergency repairs associated with an in-stream reservoir constructed in the 1960s. Repairs predominately consisted of the construction of temporary work platforms, a 3,000-foot-long, 90- to 110-foot-deep trench remix deep (TRD) cutoff wall through the central portion of the earth embankment, and a 300-foot-long jet grout wall in the vicinity of the principal spillway. Close cooperation was required between the owner, state, contractor, and engineer to meet the accelerated repair schedule. \$1.5M

#### Peace River Manasota Regional Water Authority | Peace River Reservoir; Manatee County, Florida | 2007 - 2009

**Project Manager – Dunkelberger Engineering & Testing, Inc.** Geotechnical support to MWH for the construction quality assurance and quality control for a 600-acre water supply reservoir. The project included operation of a CMEC-certified on-site materials testing laboratory, installation of 5 miles of soil-bentonite cutoff wall, placement of compacted earthfill, and both flat plate and stair stepped soil-cement on the upstream slope of the embankment as erosion protection.

### Amr Ewais, PhD, P.E.

#### Geotechnical Engineer

Dr. Amr Ewais serves as the geotechnical engineer for Black & Veatch. He has more than 18 years of diverse practical (9 years) and research expertise in geotechnical, geo-environmental and structural engineering. He is registered professional engineer in Ontario, Canada and Colorado, USA as well as being nationally certified tunnel inspector (NCTI).

He has a strong background in liner systems and numerical modelling of complex geotechnical and geo-structural (tunnelling) problems. Dr. Ewais was responsible for planning and execution of geotechnical studies, analysis, and evaluation of field data, reviewing of formal reports outlining foundation and site preparation recommendations, and field inspection of foundation construction. He participated in projects ranged from earthen embankments and water impoundments structures, abandoned mine lands mitigations, geosynthetics, pipe rehab, tunnelling, ground, and infrastructural modelling, to structural design and analysis. Dr Ewais's main tasks included managing geotechnical design projects, developing, and executing field and laboratory inspections and investigation, project budgeting, performing engineering analyses, preparing, and reviewing geotechnical reports and proposals, and consulting with clients.

Dr. Ewais has strong experience in collecting and analysing data resulting in publishing 9 journal, 4 conference papers and many unrefereed publications in geotechnical and geoenvironmental engineering fields (h-index=10 & i10-index=10). He gave over thirty presentations and participating in workshops and conferences as panellist, presenter and/or attendee. E.g., Being a panellist in a workshop with leading experts in the field of geosynthetics at BAM Institute in Berlin, Germany.

#### **PROJECT EXPERIENCE**

Lake Manatee Dam Phase II Repairs, \$4.4 million, Manatee County, Florida,

**Senior Geotechnical Engineer** providing geotechnical support and field supervision for installation of deep soil mixing columns and stability and seepage analysis from riverbanks at for repairing spillway of 4,700-foot-long, 27-foot-high earth embankment dam.

Natural Resources Conservation Service and Spanish Trail Land and Cattle Company, LLC, Spanish Trails Ranch, \$640,766, Charlotte County, Florida.

**Lead Geotechnical Engineer** for the geotechnical field and laboratory investigations, engineering analysis and reporting for 3.5-acre water impoundment area includes analysis for embankment up to 18-foot-high to restore historic, natural ecological condition which existed prior to agricultural manipulation. The project included designing seven water control structures.

Florida Inland Navigation District, IR-14, \$163,888, Vero Beach, Indian River County, Florida.

**Lead Geotechnical Engineer** for the geotechnical field and laboratory investigations, geophysical surveys, engineering analysis and reporting for 30-acre Dredged Material Management Area.

Florida Department of Environmental Protection, Well Grade Road Improvements 85,805, Fakahatchee Strand State Preserve, Florida.

**Lead Geotechnical Engineer** for the geotechnical field and laboratory investigations, engineering analysis and reporting for Restoration Design and Permitting Dan House Prairie. The project included designing of culverts and embankments for surface water control.



## OFFICE LOCATION Tampa, Florida

#### **EDUCATION**

Ph.D. in Civil Engineering – Queen's University, Ontario, Canada, 2014.

M.Sc. in Geotechnical Engineering – Ain-Shams University, Cairo, Egypt, 2007.

B.Sc. in Civil Engineering – Ain-Shams University, Cairo, Egypt, 2004.

### PROFESSIONAL REGISTRATION

PE – Colorado, PE.0059128 PE- Ontario, Canada, 100213728

## PROFESSIONAL CERTIFICATION

OSHA10

#### **SOFTWARE**

Seepage and Slope analysis: GeoStudio. Numerical model: MIDAS GTS NX, SAP2000, RISA. Contaminant migration: POLLUTE. Pile modelling: ENSOFT LPILE. Lidar/Cloud analysis: CloudCompare.

#### **LANGUAGES**

English Arabic

### YEAR CAREER STARTED 2004

YEAR STARTED WITH B&V

Grove Land Reservoir and Stormwater Treatment Area, Project Development and Environment Study Phase III, Okeechobee and Indian River Counties, Florida.

**Senior Geotechnical Engineer** involved in geotechnical investigations for a 5,683-acre parcel that will be used as reservoir (including dams and control water structures) to provide average annual daily water supply of between 84.5 mgd and 100 mgd to the St. Johns River. The north portion of the reservoir is in the St. Johns River Water Management District, Indian River County, whereas, the south portion is in South Florida Water Management District, Okeechobee County.

#### Manatee County, Environmental Site Assessment (ESA) and Geotechnical Investigations, Manatee County, Florida.

**Lead Geotechnical Engineer** performing the geotechnical field and laboratory investigations, geophysical surveys, engineering analysis and reporting to constructing a stormwater reservoir.

#### Denver Water, Goose Haven Reservoir Expansion, Cell 2A, Boulder County, Colorado.

**Senior Geotechnical Engineer** involved in designing the dam filters for dam of the reservoir. The expansion is meant to provide 5,000 acre-feet of permanent, year-round storage space available to Lafayette and Boulder.

#### Ministry of Agriculture and Fisheries of Sultanate of Oman, Wadi Al-Zyhimi Recharge Dam, Oman.

**Geotechnical Engineer** involved in designing and performing slope stability and seepage analysis for (~ 82 ft height and 6560 ft long) rockfill dam with impermeable core, Oman.

#### Discharge dam and drainage collection ponds, Alumbrera, Argentina

**Geotechnical Engineer** involved in assessing lifetime evaluation of exposed PE geomembrane liners. The evaluation included conducting testing and site investigation and analysis.

#### Fishpond, Middle East.

**Geotechnical Engineer** involved in assessing the lifetime evaluation of exposed PE geomembrane liners. The evaluation included conducting testing and site investigation and analysis.

2 Amr Ewais, PhD, P.E.

### Todd F. Schellhase, P.E., S.E.

#### Structural Engineer

Mr. Schellhase is a structural engineer with 33 years of experience performing structural analysis and design of hydraulic structures for hydropower, water supply, and water treatment projects.

As lead structural engineer for the \$250 Million design/build Water Works Park II Water Treatment Plant in Detroit, Michigan and the \$310 Million design/build Water Corporation wastewater treatment plant expansions in Perth, Australia Mr. Schellhase was responsible for all aspects of the structural design during his tenure; structural system selection, design standards, staffing and budget projections, quality control and construction conflict resolution.

In addition to Mr. Schellhase's extensive project experience he also has significant staff management experience. From 2004 to 2008 Mr. Schellhase was the Structural Engineering Department Manager for the Black & Veatch Water Division in North America.

Mr. Schellhase has additional experience inspecting existing structures, evaluating their condition and designing structural improvements to extend the structure's useful life.

Mr. Schellhase has also designed several bridges, the most notable being a 1,234-footlong multi-span highway bridge for the Republic of El Salvador.

#### **PROJECT EXPERIENCE**

Tennessee Valley Authority | Pickwick Landing Dam Semi-Quantitative Risk Assessment; Hardin County, Tennessee | 2022

**Structural Subject Matter Expert.** Performed independent quality control review for the Pickwick Landing Dam SQRA report.

Metropolitan St. Louis Sewer District | Branch, Baden, Harlem, and Mill Creek Pump Station Gates; St. Louis, Missouri | 2016-2022

**Structural Engineer and Gate Designer.** The St. Louis pump station projects include replacement or rehabilitation of 18 flood control large gates and associated hydraulic actuators. The gates are part of the Mississippi River flood protection system protecting the City of St. Louis. Mr. Schellhase developed gate and actuator procurement documents as well as design/build tender documents.

California Department of Water Resources | Thermalito Part 12; Oroville, California | 2018-2019

**Large Gate Subject Matter Expert.** Served as the large gate subject matter expert at three one-week Potential Failure Mode Analysis Workshops for three hydro-electric system components downstream from Oroville Dam.

Water District No. 1 of Johnson County | Phase V Water Treatment Plant; Johnson County, Kansas | 2007

**Preliminary Structural Design Engineer.** Provided preliminary structural design for 30 mgd water treatment plant including operations building, high service pump station, residuals building and aerators.

Zone 7 Water Agency | Altamont Water Treatment Plant; Livermore, California | 2007

**Preliminary Structural Design Engineer.** Provided preliminary structural design for 24 mgd water treatment plant including operations and maintenance building, membrane



OFFICE LOCATION
Overland Park, Kansas

#### **EDUCATION**

Master of Science, Civil and Environmental Engineering, University of Wisconsin -Madison, 1989

Bachelor of Science, Civil and Environmental Engineering, University of Wisconsin - Madison, 1987

### PROFESSIONAL REGISTRATION

PE #18859, Idaho, 2019 PE #133829, Texas, 2019 PE #23648, Kansas 2014 PE #48467, Washington, 2011 PE #35502, Maryland, 2008 PE #GE04606500, New Jersey, 2006 SE #5619600-2203, Utah, 2004 SE #16048, Nevada, 2003 SE #72426PE, Oregon, 2003 PE #6201044888, Michigan, SE #081-005536, Illinois, PE #26209, Missouri, 1993 PE #28921, Wisconsin, 1992

YEAR CAREER STARTED 1990

YEAR STARTED WITH B&V 1990

and chemical buildings, flocculation and sedimentation basins, solids handling and dewatering facilities, pump stations, finished water reservoir, guard house and miscellaneous yard structures.

Las Vegas Valley Water District | Cactus Pump Station; Las Vegas, Nevada | 2007

**Lead Structural Reviewer.** Provided consultation and quality control review for 47 mgd pumping station and 30 MG reservoir.

Missouri-American Water Company | Shoal Creek Raw Water Pump Station; Joplin, Missouri | 2006

**Lead Structural Engineer.** Performed structural analysis and design for raw water pump station. Pump wetwell elevates pre-fabricated pump station above river flood level.

Southern Nevada Water Authority | IPS-1 Pump and Motor Replacements, Alfred Merrit Smith Water Treatment Facility; Las Vegas, Nevada | 2005

**Lead Structural Engineer.** Evaluated structural capacity of existing pump station bridge crane runway to support a new 35 ton bridge crane in addition to the existing 25 ton bridge crane. Reviewed anchorage design for 20 new vertical turbine pumps.

Little Cottonwood Water Treatment Plant Improvements | Metropolitan Water District of Salt Lake and Sandy; Salt Lake City, Utah | 2004

**Lead Structural Engineer.** Performed structural analysis and design for 7 MG 270' diameter finished water reservoir, 110 mgd finished water pump station, flow control vault, connection structure, overflow and pig retrieval structure and meter vault.

Water District No. 1 of Johnson County | Missouri River Intake Low River Pumping Improvements; Johnson County, Kansas | 2003

**Lead Structural Engineer.** Performed structural analysis and design of foundation and cantilevered platform to suspend 4 low river level intake pumps over the Missouri River.

### Heriberto A. Torres, PE

#### **Engineering Manager**

Heriberto has more than 30 years of field experience in civil and environmental engineering with hands on experience in different projects including chemical control programs, dams, roads, local and federal government and industrial. Heriberto's project management experience includes navigating complex projects, and successfully implementing forbearance schedules which decreased or eliminated liquidated damages while maximizing resources to stop project delays and cost overruns. He has outstanding inspection skills evidenced through a solid record of delivering projects ahead of schedule maintaining quality standards. This expertise and his skills as a project manager ensure the success of his projects. In addition, Heriberto is knowledgeable in environmental regulations such as local and federal laws/programs such as: Spill Prevention Control and Countermeasures (SPCC), Storm Water Pollution Prevention (SWPP), Erosion and Sedimentation Control Plan (CES Plan), Underground Storage Tanks (UIC), Emissions Permits for Power Generators (PFE), Occupational Safety and Health Administration (OSHA), Standard Contracting and other environmental regulations.

#### PROJECT EXPERIENCE

South Florida Water Management District | C-23 Estuary Discharge Diversion Indiantown, FL | 2023-

**Construction Manager** \$46MM project for the construction of Pump Station, earth canal, two concrete culverts and spillway for the diversion of flow to the C44 storm treatment area. Performed construction management role coordinating contractor and SEWMD officers.

South Florida Water Management District | Sta 1 West-Water Treatment area construction; Belle Glade, FL | 2021- 2023

**Project Manager/QC Manager.** \$96MM project for the construction of Sta 1 West-South Florida Water Management District Water Treatment area construction. Worked on the management of 5.6 miles of trapezoidal concrete lined canal serving as a liaison between the subcontractor and general contractor finishing the task in schedule. Performed quality control assessment and daily inspections for all aspects of construction and commissioning subsequent sections of the canal for immediate water conveyance in coordination with the quality assurance team.

## U.S. Army Corps of Engineers | C10/C12 Culvert Construction HHD Reconstruction; Pahokee, FL | 2018-2021

**Project Manager.** Managed a \$40MM USACE project for the reconstruction of Herbert Hoover Dike Culverts C10 and C12. Successfully took over a project from a notice to cure to a satisfactory evaluation in USACE's CPARS evaluation system and reducing for more than a year existing project delays. Responsibilities included, the preparation of forbearance schedule, progress payments, project cost control and general quality control of the project.

U.S. Army Corps of Engineers | C10A Culvert Construction HHD Reconstruction; Canal Point, FL | 2017 - 2018

**Assistant Project Manager.** Performed duties of project manager in \$60MM project for USACE developing schedule updates and pay applications. Successfully developed a management team for the construction of culvert supervising multiple subcontractors.



OFFICE LOCATION Coral Springs, FL

#### **EDUCATION**

MS, Environmental Engineering, New Mexico State University, Las Cruces, New Mexico, 1999

BS, Civil Engineering, New Mexico State University, Las Cruces, New Mexico, 1991

### PROFESSIONAL REGISTRATION

PE - 2017, FL, PE80216 PE - 1998, PR, PE14527

### PROFESSIONAL CERTIFICATES

Construction Quality Management Certificate US Army Corps of Engineers

OSHA 30-hour certificate.

Six Sigma Green Belt Certificate GE Water

YEAR CAREER STARTED
1993

YEAR STARTED WITH B&V 2023

Supervised the implementation and execution of the construction at a Culvert project and company safety programs and Accident Prevention Plan, providing support to the site safety officers in interpretations of EM 35-1-1 (USACE Safety Manual) and OSHA regulations.

#### U.S. Army Corps of Engineers | C5A/C5 Culvert Construction HHD Reconstruction; Moore Haven, FL | 2015 - 2017

Quality Control Manager. Successfully implemented Quality Control program for \$35 million culvert USACE project. Supervised the implementation and execution of the construction at a Culvert project and company safety programs and Accident Prevention Plan, providing support to the site safety officers in interpretations of EM 385-1-1 (USACE Safety Manual) and OSHA regulations. Executed USACE Construction Quality Management of the Three Phase Construction Program (Preparatory Meeting, Initial Meeting and Follow up Meetings) for all definable features of works. Prepared, revised and submitted for Government all documentation regarding construction submittals, RFI's, supplemental design information (SDI's), as built drawings and O&M manuals final delivery to the owner as per contract requirement.

#### U.S. Army Corps of Engineers | Portugues Dam Operation; Ponce, Puerto Rico | 2014 - 2015

**Quality Assurance Inspector.** Performed warranty checks for equipment at all the facilities of the dam. Supervised contractors and subcontractors in the commissioning and repair of dam monitoring equipment. Successfully developed procedures and checklist for the operation of valves and releases of water from dam during and after rain events. Coordinated with municipal and state agencies the procedures to be followed in case of emergency. Performed operational testing to the valve house water control for the dam.

## U.S. Army Corps of Engineers | Portugues Dam Construction, \$350M Roller Compacted Concrete Dam; Ponce, Puerto Rico | 2011 - 2014

Quality Control Resident Inspector. Analyzed deficiencies and tests to determine causes and recommends/initiates corrective actions in contractor methods and/or materials as required. Supervised several engineers, construction inspectors and QC Lab technicians responsible for contract quality control functions. Successfully adjusted and maintained corrections and adjustments at (RCC) and conventional concrete for the dam and performed formula inputs to the computerized batching plant. Provided necessary provisions to ensure work quality, administration of contract provisions, and the solution of technical problems during structural site preparation and construction operations. Performed final testing for the water level control valve facility. Coordinated U.S. Army Corps of Engineers the quality and adherence to the construction specifications.

#### Puerto Rico Aqueduct and Authority | Various Civil Work Projects; San Juan, Puerto Rico | 2009 - 2011

Engineering Consultant. Performed civil work projects related to construction of concrete, steel and timber pumping stations, spillways, culverts, and bridges and skill in site preparation to find technical solutions under difficult soil, foundation. Prepared hydraulic and chemical balance engineering design analyses, plans, specifications and cost estimates for water or wastewater treatment facilities. Performed construction inspections for sanitary sewers and pump lift stations for Puerto Rico Aqueduct and Authority. Person in charge of chemical cleanings of desalination units done in budget and schedule. Performed all the chemical analyses for process control and performing all the necessary field adjustments. Performed Phase 1 Environmental Site Assessments for property transactions for 1-acre single sites. Prepared and obtained environmental and construction permits and was involved in the development process con construction projects.

#### PREPA | Design and Mechanical Chemical Treatment Programs; Sa | 1999-2009

**Technical Sales Representative**. Successfully designed and applied mechanical chemical treatment programs for treatment of sea water surface condensers at PREPA polinas, Puerto Ricower plants, maintaining chemical and mechanical cleaning programs within budget and allowing high vacuum results. Maintained key customer accounts during highly competitive situations without decreasing sales margins. Installed and maintained chemical feed systems with automatic feedback control for boiler, cooling and wastewater systems. Installed and serviced water treatment equipment such as softeners and reverse osmosis systems. Provided comprehensive engineering reports to highlight treatment results for in accordance with various industry standards. Successfully provided service and support to pharmaceutical, power, food, public utility, rum distilleries and breweries, adapting and learning the specifics of each industry providing value added service for the chemical treatments.

#### Puerto Rico Aqueduct and Sewer Authority | Various Civil Work Projects; San Juan, Puerto Rico | 1999

**Civil Engineer.** Revised PRASA Sewer and Treatment Plant plans and specifications for construction approval. Performed field inspections during constructions of sanitary sewer systems and pump lift stations. Reviewed the plans and specifications for sanitary sewer systems for the assignment of federal funds under the Federal Grant and State Revolving Funds programs. Construction inspection of sanitary sewer for Puerto Rico Aqueduct and Sewer Authority.



Zan Kugler West Palm Beach, Florida (561) 718-5037 zkugler@yahoo.com

**EDUCATION:** B.S. Civil Engineering, University of Pittsburgh, 1971

M.S. Civil Engineering, New Jersey Institute of Technology, 1979

#### **EMPLOYMENT HISTORY:**

**Zan Kugler, PE, LLC (2010 to Present):** Established in 2010 to continue to provide water resource engineering for both private and governmental clients.

Powell Kugler, Inc. (2004 to 2010): (Retired) (6+) years as Chief Design Engineer and founding partner for the water resource engineering firm of Powell Kugler, Inc. Clients included both governmental and private firms with project scopes primarily for design of water supply and flood protection pump stations in the South Florida area. Assignments include numerous South & Central Florida Flood Control and Everglades Restoration projects for the South Florida Water Management District. The project scopes involve repair and restoration as well as design of new large capacity pump stations. Also provided engineering design services for local city, county as well as agricultural projects including sand transfer pump stations and farm drainage pump stations.

South Florida Water Management District (1984 to 2004): (Retired) (19+) years as Director, Engineering Division and Chief Design Engineer. The South Florida Water Management provides flood protection, water supply as well as restoration and management of natural ecosystems for an area that encompasses all or part of 16 Florida counties. The Engineering Division provided design, environmental permitting, survey, and project management services for the construction of flood control and water supply works, constructed wetlands and environmental restoration projects, emergency operation and recovery projects, repair, modification, or replacement of field operations and administration facilities, inspection and assessment of water control works and administration facilities, findings of fact and technical support for legal claims and litigation, site development, road and bridge construction.

**US Army Corps of Engineers (1972 to 1984):** (12) years with the US Army as a Civil Engineer, the last (4) years as Chief, Construction Section, US Army Corps of Engineers, Miami Area Office, JAX District. Construction projects supervised included the Miami Beach Restoration, Port Everglades Harbor Deepening and a number of other ICWW dredging projects, Fort Jefferson Restoration, Krome Avenue Refugee Center, and the construction of a number of flood control structures and large capacity pump stations of the South & Central Florida Flood Control Project.

**ORGANIZATIONS: Hydraulic Institute:** (20+) years as a standards committee member of the Hydraulic Institute. Participated as a member for the intake, pump acceptance, and vibration standards committees. Was member of first intake standards committee that developed the original standard ANSI/HI 9.8 for the design of pump intakes.

**CERTIFICATIONS:** Professional Engineer - Florida

## Joe Santogatta, P.E.

#### Regional Design Lead Electrical Engineer

Mr. Santogatta is a senior electrical engineer with 16+ years of design, field, and management experience in both commercial and industrial industries ranging from water and wastewater, power distribution, renewable energy, and oil and gas to aerospace, life sciences, and chemical processing.

Some of Mr. Professional's key recent assignments have included:

- Lead Electrical designer for a stormwater pump station upgrade project in Charleston, SC.
- Lead Electrical designer for a wastewater treatment plant expansion project in Ridgeland, SC.
- Lead Electrical designer for a water treatment plant expansion project in Hanahan, SC.

#### PROJECT EXPERIENCE

#### Charleston Water System | HWTP Master Plan CIP Optimization; Hanahan, SC | 2023

Lead electrical designer responsible for analyzing the electrical distribution system at the Hanahan Water Treatment Plant as part of an overall Capital Improvements Program master plan being developed for Charleston Water System. Responsibilities include the analysis of the existing distribution system, the distribution master plan, and an analysis of the existing electrical power equipment on site in order to provide recommendations for electrical upgrades necessary to ensure the efficient operation of the existing plant and provide new capacity for expansion projects included in the overall CIP plan.

## Charleston Water System | HWTP Gibson RWPS and Dewatering Improvements Project; Hanahan, SC | 2022-Current

**Lead electrical designer** responsible for the design of a new electrical distribution system associated with a raw water pump station and dewatering improvement project. Responsibilities include specification of electrical equipment for early procurement, design of a medium and low voltage electrical distribution system, and the design of a new electrical building.

### City of Charleston, SC | Concord Street Pump Station Rehabilitation; Charleston, SC | 2022-Current

**Lead electrical designer** responsible for the design of a new electrical distribution system for a stormwater pump station rehabilitation. Responsibilities include the specification and recommendation of electrical equipment for CMAR early procurement, the analysis of proposed equipment, and the design of the electrical distribution and control system for the pump station and electrical building.

### Beaufort-Jasper Water & Sewer Authority | Cherry Point WRF Expansion; Okatie, SC | 2022-Current

**Lead electrical designer** responsible for the electrical design of a wastewater plant expansion project from 7.5 mgd to 11.25 mgd with future plans to expand to 15 mgd. Responsibilities include an analysis of the existing site distribution and backup generation system and the electrical design associated with new backup generation as well as a new UV facility, pump station, EQ system, dewatering building, bioreactor, and other systems necessary for the capacity expansion.



OFFICE LOCATION Charleston, SC

#### **EDUCATION**

BS, Electrical Engineering, Clarkson University, 2006

### PROFESSIONAL REGISTRATION

PE – 2014, SC, 31781

YEAR CAREER STARTED 2006

YEAR STARTED WITH B&V 2022

## National Aeronautics and Space Administration (NASA) | Various Jet Propulsion Laboratory Facility Projects; Pasadena, CA | 2018-2022

**Electrical facilities engineer** for JPL responsible for the planning, design, and management of engineering projects on lab ranging from routine improvement projects to entire laboratory and clean room designs to facilitate the needs of new state of the art research and development projects including mission critical facilities. Responsibilities on all projects included preliminary research and design, generation of a cost estimate for design and construction, complete design including CAD drawings and modeling, coordinate review sessions with in-house safety and code compliance teams, and provide construction design support through to project completion.

#### Amgen Inc. | Laboratory and cold room upgrades; Thousand Oaks & San Francisco, CA | 2015-2017

Lead electrical engineer and engineer of record on several biopharmaceutical laboratory and cold room upgrades for Amgen facilities in Thousand Oaks and San Francisco, California. Responsibilities included the design of both the electrical distribution system and lighting design for various facility projects to meet the requirements of the client and the stringent California Title 24 energy code.

#### Dyno Nobel | St Helens Nitrogen Plant; St Helens, OR | 2015

**Electrical field engineer** responsible for coordinating the installation of a new medium voltage smart Motor Control Center and other electrical plant upgrades with the Dyno Nobel turnaround team.

#### Southern Company Nicor Gas | Natural Gas Compressor Facility; Naperville, IL | 2012-2014

**Lead electrical engineer and engineer of record** responsible for the complete electrical design for new natural gas compressors at various Nicor Gas compressor stations throughout Illinois.

#### Western Area Power Administration (DOE) | 115kV Substation Bay Addition; Lakewood, CO | 2010

**Lead electrical engineer** responsible for the design of an addition to a high voltage substation for the Department of Energy.

#### United States Department of Defense | Pueblo Chemical Agent-Destruction Pilot Plant; Pueblo, CO | 2006-2009

**Electrical field engineer** responsible for field engineering work as part of a multi-billion dollar one of a kind chemical weapons destruction plant in Pueblo, CO. Responsibilities included design of work packages, field sketches, schedules, material take-offs, and cable pulling plans and tension calculations. Responsibilities also included the inspection and testing of grounding systems, conduit layouts, megger and hi-pot testing, visual inspections, and equipment testing prior to start-up activities.

2 Joe Santogatta, P.E.

### Kevin Shelton, PWS, CERP

#### Senior Scientist/Project Manager

Mr. Kevin Shelton has 34 years of ecological experience with a focus on state and federal regulatory permitting requirements. He has created master plans for mitigation and restoration of large tracts of land and designed small and innovative on-site mitigation efforts. His work in incorporating public education and recreation in his mitigation and public interest designs has resulted in improved mitigation success as well as cost savings to his clients. Mr. Shelton has experience in wetland delineations including use of methods defined by 62-340, F.A.C. and USACE 1987 Manual and its regional supplements. He has conducted benthic surveys including seagrasses, benthic infauna, and corals. He has a wide variety of experience with wildlife surveys and monitoring including listed species such as crested caracara, Florida sand skink, shorebirds, and manatees. He is an FWC-approved primary observer for marine endangered species observations for explosive underwater demolitions and aerial surveys as well as an FWC-authorized Gopher Tortoise Agent. Additionally, Mr. Shelton has more than 16 years of experience with zoo and aquarium operation and design.

#### **PROJECT EXPERIENCE**

Manatee County/Carollo Engineers, Lake Manatee Dam Phase II Final Repairs, Manatee County, Florida, \$1.5 million (July 2020 to Ongoing)

**Permitting Task Lead/Senior Ecologist.** Responsible for ecological/environmental evaluation of the project and permitting the project through the FDEP and USACE. Project addressed the heavily damaged seepage control system for the Service Spillway and downstream riverbank stability.

### Stream and Lake Biological Monitoring, Orange County, Florida, \$151,000, WSP (2018 to 2019)

Senior Scientist. This project consists of biological sampling at 10 streams and 20 lakes in Orange County as assigned by the Orange County Environmental Protection Division (OCEPD) to assess the biological health of the subject waterbodies and to assist OCEPD in future management efforts. Macroinvertebrate sample collection using the SCI method has been completed at 10 locations, including streams in reference locations with limited human impacts and streams in more urbanized locations. During sampling events, WSP provided SCI sampling methodology training to OCEPD staff. In addition to the SCI, a habitat assessment (HA), rapid periphyton surveys (RPS/algal survey), and linear vegetation surveys (LVS) were conducted during each stream sampling event. SCI samples were shipped to and analyzed by WSP's in-house taxonomic laboratory. Aquatic macroinvertebrates were collected, preserved, and identified in the laboratory to the lowest practical taxonomic level following FDEP SOPs. WSP is also performing aquatic vegetation sampling using the lake vegetation index (LVI) on up to 20 lakes throughout the County.

## South Fort Meade Mine Stream Reclamation and Monitoring, Mosaic Fertilizer, LLC, Florida, WSP (2009 to Ongoing)

**Senior Scientist.** WSP developed natural channel designs for stream construction or enhancement of various reclaimed stream systems within the SFM Mine. Following construction, biological, water quality, and hydrologic monitoring were conducted. Biological monitoring includes collecting and identifying fish species, and conducting FDEP HA, SCI, LVS, and RPS to assess macroinvertebrate, algal, and floral communities. Water quality monitoring includes collecting water quality samples and measuring



#### OFFICE LOCATION

Tampa, Florida

#### **EDUCATION**

Bachelor of Science, Environmental Science and Policy, University of South Florida, 2015, United States Associate of Arts, Biology, Santa Fe College, 1993, United States Associate of Science, Zoo Animal Technology, Santa Fe College, 1993, United States

### PROFESSIONAL ASSOCIATIONS

Society of Wetland Scientists - Professional Society for Ecological Restoration International -Professional Tampa Bay Association of

Enviromental
Professionals - Member
Florida Association of
Enviromental
Professionals - Member
The Wildlife Society Florida Chapter - member
American Association of
Zoo Keepers – Member

YEAR CAREER STARTED 1989

YEAR STARTED WITH B&V 2023

water quality field parameters with a multiparameter sonde to determine the stream's physicochemical properties. Hydrologic monitoring activities include installing and monitoring staff gages, measuring flows with an ADV, and developing/maintaining rating curves.

#### Synoptic Biological Monitoring of Springs, St. Johns River Water Management District, Florida, \$308,000, WSP (2015)

Senior Scientist and Dive Supervisor. Assisted with this large-scale project developing a baseline set of ecological data in 14 spring-fed rivers across the state. The scope of the project was highly interdisciplinary, including many facets of hydrological and biological monitoring, specifically to capture the variability of physicochemical parameters, submerged aquatic vegetation (SAV), benthic macroalgae, epiphytic algae, and macroinvertebrate communities. Project objectives included developing a baseline set of biological community and distribution data that can be used to assess current ecological conditions to compare to historical and future conditions in spring ecosystems. Collected SAV and algae from the benthic zone in each spring-fed river, which required the services of the WSP Dive Team at deeper locations. Divers or snorkelers conducted observational monitoring for percent coverage estimates and biomass collection of all SAV species, and epiphytic and macroalgal communities. Detailed current velocity profiles were conducted across river channels, along with densiometer estimates for riparian canopy cover. Water chemistry measurements were taken using in-situ water quality multiparameter sondes.

#### Roosevelt Creek Stormwater Facility Improvements, Pinellas County, Florida, \$77,953, WSP (2017 to 2020)

**Project Scientist.** Conducted wetland delineations and habitat evaluations in the proposed project area. Evaluated potential wildlife conflicts. Developed wetland restoration plans for a 68-acre site and assisted with stormwater designs to ensure appropriate hydrology. Provided preliminary permitting feasibility analysis and conducted pre-application meetings with regulatory agencies.

#### Cranberry Lane Drainage Improvements, Hillsborough County, Florida, \$78,897, WSP (2017)

**Senior Scientist.** Conducted a wetland delineation and functional evaluation for expansion of a stormwater treatment wetland. Provided environmental resource permitting services through the Southwest Florida Water Management District.

#### Hilochee WMA Hydrologic Restoration, Florida Fish and Wildlife Conservation Commission, \$119,543, WSP (Ongoing)

**Senior Scientist.** Conducted wetland delineations and habitat evaluations within the Hilochee Wildlife Management Area to support hydrologic restoration of the property. Evaluated potential wildlife benefits of the project. Assisted with hydrologic improvement designs. Developed a report summary of project benefits and preliminary permitting feasibility analysis. Provided environmental resource permitting services for the hydrologic improvement projects within the WMA.

## Lake Conine Treatment Wetland Modifications, Polk County Parks & National Resources, Florida, \$89,700, WSP (2015 to 2017)

**Senior Scientist.** Provided design and permitting services for the development and restoration of a 34-acre treatment wetland to restore a low quality, dehydrated wetland along the southeast shore of Lake Conine in Winter Haven, Polk County. The design was intended to improve lake water quality via nutrient load reductions. Provided wetlands delineation and functional assessments, wetland hydrology and planting plans, and park design. Provided environmental resource permitting services for state and federal authorizations.

## Lake Gwyn Restoration and Flood Protection (West), Polk County Parks & National Resources, Florida, \$150,000, WSP (2015)

**Senior Scientist.** Provided wetland restoration design and permitting services to restore a historic lake that had been dewatered by the introduction of a large ditch in the 1940s. Designed excavation contours to maximize wetland function and diversity of wildlife habitats. Developed bid specifications including planting plans and exotic species removal and controls. Designed recreational and educational components of the park. Provided environmental resource permitting services for state and federal authorizations.

#### Lake Gwyn Restoration Construction Services, Polk County Parks & National Resources, Florida, WSP

**Senior Scientist.** Provided construction inspection services for this wetland restoration project. Primary concerns were soil management, plantings, and exotic species eradication.

#### Lake Gwyn Restoration and Flood Protection (East), Polk County Parks & National Resources, \$180,000, WSP (Ongoing)

**Senior Scientist.** Provided wetland restoration design and permitting services to restore a historic lake that had been dewatered by the introduction of a large ditch in the 1940s. Provided wetlands delineation and functional assessments, determined seasonal high water and normal pool elevations. Designed excavation contours to maximize wetland function and diversity of wildlife habitats. Developed bid specifications including planting plans and exotic species removal and controls. Designed recreational and educational components of the park. Provided environmental resource permitting services for state and federal authorizations.

#### Gilshey Branch Wetland Monitoring, Mosaic Fertilizer, LLC, \$6 million, WSP (2005 to Ongoing)

**Project Scientist.** Conducted mitigation success monitoring services for 265 acres of reclaimed wetlands including depressional marshes, headwater cypress swamp, and riparian corridors. Quantitative measures of vegetative cover included square-meter and belt transect sampling. Calculated relative cover of each species as well as total cover and qualitatively compared to field observations. Performed a wildlife utilization survey of each wetland. Prepared reports for submittal to the regulatory agencies including narratives, table, graphs, and figures. Provided recommendations for wetland improvements such as exotic species controls and hydrology modifications.

#### Lake Seminole Environmental Restoration Dredge, Pinellas County, Florida, \$1 million, WSP (2016)

**Project Scientist.** Conducted data collection and interpretation, environmental resource permitting, and construction design services. Provided professional environmental resource permitting services in support of County's Lake Seminole Sediment Removal Project involving dredging of one million cubic yards of nutrient laden sediments, dewatering, and disposal.

#### Lake Apopka Experimental Dredging Restoration Project, Orange and Lake Counties, Florida, WSP (2016)

**Project Scientist.** Provided professional environmental resource permitting services in support of St. Johns River Water Management District's dredging of Lake Apopka and deposition of material in Cells F & G. Coordinated ERP applications for FDEP and USACE approvals. Coordinated Section 106 Cultural Resource surveys and clearances. Conducted agency meetings and negotiations. Assisted with investigations of future disposal options within the North Shire Restoration Area.

#### Mosaic Desoto Mine USACE Permitting, Mosaic, Desoto County, Florida, WSP (2013)

**Project Scientist.** Assisted Mosaic with the permitting of a large phosphate mine in Desoto County. Developed permitting support documentation, including alternatives analyses, mitigation strategies, and USACE Section 404 applications.

#### Jahna Maclenney Sand Mine, E.R. Jahna, Baker County, Florida, WSP (2012 to Ongoing)

**Project Scientist.** Conducted extensive wetland delineation and evaluation, as well as an ecological survey, on a 960-acre site in preparation for environmental permitting for a proposed sand mine. Effort included wetland delineation based on 62-340, F.A.C. and USACE 1987 Manual with formal determination conducted by FDEP and USACE. Site was also surveyed for the presence of T&E species involving literature searches, mapping, and on-site surveys.

#### Jahna Mills Mine Expansion, E.R. Jahna, Hernando County, Florida, WSP (2012)

**Project Scientist/Manager.** Conducted preliminary wetland delineation and evaluation and an ecological survey on the 112-acre site in preparation for environmental permitting for the proposed sand mine expansion. Performed wetland determination based on 62-340, F.A.C. Site was also surveyed for presence of T&E species involving literature searches, mapping, and on-site surveys. An environmental constraints report was delivered to client that included narrative, maps, figures, and photographs.

## Westshore Waterway Environmental Enhancement: Data Collection and Interpretation, Preliminary Design and Permitting, City of Tampa, Florida, \$615,000, WSP (Ongoing)

**Project Manager.** Provided professional environmental resource permitting services in support of City's Waterway Management Project involving dredging of several residential canals. Conducted extensive existing data collection and interpretation, compilation of a preliminary design report, and environmental resource permitting services. Navigated through very contentious public involvement and negotiated atypical permitting methods for expedited processing.

#### Lake Seminole Sediment Removal: Design and Permitting, Pinellas County, Florida, \$1.2 million, WSP (2010 to Ongoing)

**Project Scientist.** Provided professional environmental resource permitting services in support of the County's Lake Seminole Sediment Removal Project involving dredging of 1 million cubic yards of nutrient laden sediments, dewatering, and disposal. Conducted data collection and interpretation, environmental resource permitting, and construction design services. Conducted tree, wetland, gopher, and wildlife surveys and assisted with gopher tortoise relocation.

### Renee R. Murch, PE

#### Planning and Water Resources Project Manager

Ms. Murch joined Black & Veatch in 2022 and has worked on a variety of projects including regional, sub-regional, and site-specific modeling applications. Her areas of expertise include the development and application of hydraulic, hydrologic, groudwater, integrated, and statistical models to support minimum flow and level (MFL) development, flow equalization basin (FEB) design, restoration of surface water resources, simulation of regional- and local-scale hydrologic conditions, and application of statistical modeling and machine learning applications including regressive models, artificial neural networks, trend analysis, and Markov Chain Monte Carlo (MCMC) probabilistic simulations.

#### **PROJECT EXPERIENCE**

Water Resources Projects

St. Johns River Water Management District | Indian Lake System Hydrologic Modeling in Support of Determining Minimum Flows and Levels; Volusia County, FL | 2020-2022

Project Manager and Project Engineer. Collected site-specific data and develop a revised model of the Indian Lake system including Indian Lake, Scoggin Lake, and Coon Pond and their contributing basins using HSPF. New basin boundaries were developed using available LIDAR and contour data. Lake bathymetry of Scoggin Lake, Indian Lake, and Coon Pond was surveyed to better represent the stage/storage/surface area relationships of each waterbody. HSPF special actions were used to account for the lake leakage. Leakage into or out of the lakes is dependent on the head gradient between the lake stage and the aquifer elevation. Responsibilities included data review, basin field verification, data collection of lake bathymetry, model conceptualization, documentation of all project tasks, and project management.

Tampa Bay Water | Integrated Hydrologic Model and Integrated Northern Tampa Bay Model Training; Clearwater, FL | 2017-Present

Project Manager and Project Engineer. Assisting Tampa Bay Water (TBW) staff in the development and presentation of material for several IHM/Integrated Northern Tampa Bay (INTB) trainings. Working alongside TBW, was responsible for preparation of training material, including slide decks, example model scenarios, and post-processing utilities. Developed an R script to create shapefiles of IHM Binary Reader post-processed output using IHM Extra Action within the IHM User Interface (UI). Trainings were grouped into several major topics, including IHM basic skills, consolidated wellfield scenarios, and diversion and irrigation scenarios with the INTB. Training material was presented over training sessions ranging from 1-day to 4-day, both inperson and online. Training exit surveys taken by attendees indicated that the training was well-organized, easy to understand, and presented by knowledgeable facilitators.

South Florida Water Management District | Internal Works and Dam Breach Modeling for Flow Equalization in the C-139 Basin; Hendry County, FL | 2018-2019

**Project Engineer.** The South Florida Water Management District desired a low hazard low head reservoir to serve as a flow equalization basin (FEB) in Hendry County located in the C-139 Annex. The FEB would store excess water that would exceed the capacity of the neighboring stormwater treatment areas (STA5 and STA6). Hydraulic models were developed to represent the internal works and perform a breach analysis for the proposed FEB. ICPRv4 was used to develop two models to represent the internal embankments of the proposed FEB and model the draining and filling of the FEB at the design flow rate of 690 cubic feet per second. The design scenarios examined the



OFFICE LOCATION
Tampa, FL

#### **EDUCATION**

MSCE, Civil Engineering, Water Resources, University of South Florida, 2002

BS, Civil Engineering, University of South Florida, 2000

PROFESSIONAL REGISTRATION

PE - 2006, FL, PE 64678

YEAR CAREER STARTED 2002

YEAR STARTED WITH B&V 2022

hydraulic efficiency of the inflow and outflow canals, potential scour, and the time required to fill the reservoir to capacity. An additional 4 ICPRv4 models were developed to perform a dam breach analysis to examine multiple failure scenarios of the earthen dam. The dam breach simulations utilized LIDAR data and estimated the flood wave propagation across the landscape. Maps of inundated areas were identified and documented. Responsibilities included all ICPRv4 modeling and documentation of results.

South Florida Water Management District | Mecca Hydrogeologic Study and Groundwater Flow Modeling Strategy Plan; West Palm Beach, FL | 2015-2018

Project Engineer. The Mecca Farms property owned by the district is approximately 1,920 acres of land that was once a former citrus grove located in northern Palm Beach County. The district's plan for the property is to design and construct a water storage facility at the site. MODFLOW groundwater modeling of the proposed Mecca Reservoir will aid in the evaluation of wetland and aquifer impacts and recovery due to the reservoir construction. The groundwater modeling is designed to supplement the seepage modeling and hydrologic and surface water modeling. The overall objective is to assess the effects of the proposed Mecca impoundment on groundwater elevations adjacent to the project site and to assist in the design of project features. Utilized Perl scripts for post-processing of groundwater model results which were compared to the District's results as a proof-of-concept and incorporated into a submittal of a groundwater modeling strategy plan for the Design Documentation Report for the Restoration Strategies Loxahatchee River Watershed Restoration Replacement Mecca Project. Developed and calibrated 3 micro-scale transient MODFLOW models to simulate field pump tests in order to determine realistic calibration ranges for aquifer and canal parameters. Performed quality assurance/quality control (QA/QC) on MODFLOW packages, post-processed model simulation results and documented model development and simulations.

South Florida Water Management District | Peer Review for Caloosahatchee River (C-43) West Basin Storage Reservoir Freeboard Analysis and Separator Dam Update; West Palm Beach, FL | 2016

**Project Manager and Peer Reviewer.** Provided peer review services for a freeboard analysis and separator dam design of C-43 West Basin Storage Reservoir. Recommendations based on review of the model documentation included modifying the analysis to assume that outlet structures are wide open during the design event, the need to recommend a final freeboard height in the documentation and modifications to the documentation to provide additional modeling details. Responsibilities included review of consultant reports, participation in conference calls, and documentation of the peer review.

South Florida Water Management District | Peer Review for In Situ Vegetation Resistance Studies of Water Conservation Areas; West Palm Beach, FL | 2014

**Project Engineer and Project Manager.** This project provided the district with peer review services for several publications that focused on the characterization of in-situ vegetation resistance in water conservation areas (WCAs). The peer review focused on the review of field experiments and the appropriate generalization of those experiments to other systems. Responsibilities included review of district reports, participation in conference calls, and documentation of the peer review.

South Florida Water Management District | Peer Review for Dam Breach Study for L-36, L-35A, L-37, and L-30 Levees in Broward and Miami Dade Counties; West Palm Beach, FL | 2015

**Project Engineer and Peer Reviewer.** Provided peer review services for a levee breach study using FLO-2D models to perform breach and floodplain analyses. The peer review focused on model conceptualization, calibration, and breach and floodplain simulations. Recommendations based on review of the model documentation included the consideration of multiple breaches, additional discussion on selection/calibration of Manning's *n* values, and additional discussion of empirical equation validation. Responsibilities included review of District reports, participation in conference calls, and documentation of the peer review.

South Florida Water Management District | Everglades Landscape Model Application Simulations: Alternative Scenarios for WCA-2 and WCA-3; West Palm Beach, FL | 2009

**Project Engineer.** This project assisted the district in the evaluation of ecosystem restoration scenarios using the Everglades Landscape Model (ELM). The sub-regional ELM was temporally extended for Water Conservation Area 2 (WCA-2) to 2005 for alternative analyses, and the 1-kilometer grid regional ELM was modified in order to evaluate the effect of hydraulic changes on Water Conservation Area 3 (WCA-3). It was desired to examine the effect that these hydraulic changes would

Renee R. Murch, PE

have on the amount of total phosphorous (soil TP) in the area surrounding the Miami Canal, as well as in WCA-2. Results assisted the District in proceeding with ecosystem restoration and decompartmentalization strategies for the Everglades.

## South Florida Water Management District | Preliminary Water Quality Treatment Analysis for the Lake Point Property; Martin County, FL | 2008

**Project Engineer.** This project involved the application of DMSTA2, to conduct a flow analysis for a system of proposed stormwater treatment areas in Martin County, FL. An uncertainty analysis was conducted by interfacing DMSTA2 with uncertainty analysis software Crystal Ball in order to produce a range of expected values for the expected total phosphorous (TP) removal (tons/year) based on expected TP loading rates and net settling rates for phosphorous removal. Results of this project assisted the District in determining the feasibility and practicality of converting the Lake Point Ranch area into a stormwater treatment area (STA) over the next few decades.

#### Hillsborough County | Hillsborough County Wellhead Protection Study; Hillsborough County, FL | 2019-2020

Project Engineer. Hillsborough County's wellhead protection map was approximately 20 years old. Many changes to the municipal water system were made since the map was developed. The county contracted with Black & Veatch to develop a new wellhead protection map to more accurately zone land development based on updated modeling technology and current pumping practices. The Integrated Hydrologic Model (IHM) is the best available process model defining the hydraulics for the region including the County and surrounding area. The IHM was used to develop a single layer MODPATH model of the Floridan Aquifer System. The IHM provided all the boundary conditions for the MODPATH model including upper face flux, lateral fluxes, river fluxes, and General Head Boundary fluxes. The MODPATH model was verified with against the IHM results to prove it was identical to the IHM results. The MODPATH model was used to develop the 10-year travel paths for the potable supply wells in and around Hillsborough County. Responsibilities included IHM simulations, extraction of water balance terms from the IHM, transfer of water balance terms to MODPATH model, and visualization and documentation of methodology.

#### City of Zephyrhills | Consumptive Use Permit Renewal; Zephyrhills, FL | 2018 - 2019

Project Engineer. The City of Zephyrhills, as part of their water supply plan, requested a modification to their municipal water supply permit. The modification included increases in pumping as well as the relocation of one of their wells to address water quality issues. This project utilizes the IHM to predict impacts in both the surface water system and the groundwater system. The alternative simulations involved the incorporation of pumping seasonality and return flows into the City's rapid infiltration basins (RIBs). MFL sites near Zephyrhills (Hillsborough River above Crystal Springs and Crystal Springs) have long term measurements and have significant surface water and groundwater interactions. The Southwest Florida Water Management District has allowed only insignificant impacts throughout the entire Hillsborough River watershed and has prevented measurable impacts in both surface water flows and groundwater heads. The Integrated Hydrologic Model was used to evaluate the impacts associated with changes in pumping in the area. Responsibilities include all model pre-processing, simulation, post-processing, and documentation.

#### St. Johns River Water Management District | Peer Review of the Lake Weir HSPF Model; Palatka, FL | 2019

**Project Manager and Project Engineer.** Performed a review of an HSPF model developed for Lake Weir, located within the St. Johns River Water Management District. The review focused on available data, model conceptualization, and model calibration. It was found that overall, the model generally follows standard engineering practice and uses the best available data. Several recommendations were made, including the reconsideration of DCIA percentages, modifications to the long-term simulation UCI, and a sensitivity analysis. Responsible for all model review and documentation of the review.

#### Southwest Florida Water Management District | Microsoft Access Training; Brooksville, FL | 2019

**Project Manager and Project Engineer.** Developed and facilitated a 1-day workshop for District staff focusing on database development and application in Microsoft Access. The first half of the workshop focused on database background and design. The second half of the workshop focused on the IHM database and updates to the database using update and append queries. The workshop was developed due to the District's need to increase staff proficiency in Microsoft Access since it is used for the IHM.

### Terry Hull, P.E.

#### **Technical Lead**

Terry Hull has 37 years of experience in hydrology and hydraulics including multidimensional dynamic modeling; water supply; shoreline stability/protection; levee fragility; sediment transport, sedimentation, and geomorphology; hurricane surge; wave mechanics and loading; littoral processes; bridge scour; and water quality in streams, estuaries, and marinas. His experience also includes modeling and design of projects involving environmental and ecosystem restoration, flood control, dredging, recreation, and navigation projects. Mr. Hull has applied a wide variety of numerical modeling tools that include the U.S. Army Corps of Engineers (USACE) RMA-2, RMA-4, HEC-RAS, HEC-ResSim, ADCIRC, and STWAVE; DHI's MIKE-SHE, MIKE-11, and MIKE-21; the U.S. Environmental Protection Agency's (EPA) SWMM and EFDC; and others. He has applied these models for over 5,000 miles of water bodies. Mr. Hull brings a proven ability to manage and execute complex engineering and scientific projects from planning and permitting through design and construction. Mr. Hull has primarily served local, state, and federal clients, including all five Florida water management districts, the Florida Department of Environmental Protection, the South Carolina and Florida Departments of Transportation, Louisiana Department of Natural Resources, USACE, and the Federal Emergency Management Agency (FEMA). He was recently selected by the National Institute of Building Sciences for three panels of experts to perform an independent review of scientific and technical data used by FEMA to develop Flood Insurance Rate Maps and offer scientific and technical expertise to determine the appropriateness of the study methods and results. An active member of the engineering profession, he has received honors that include the 2013 National Society of Professional Engineers (NSPE) Distinguished Service Award, the 2012 James F. Shivler, Jr., P.E. Award for Outstanding Service to the Engineering Profession, the 2012 Florida Engineering Society (FES) Award for Outstanding Service to the Engineering Profession, the 2009 State FES Engineer of the Year, and the 2008 FES Outstanding Service to a Student Chapter Award

#### PROJECT EXPERIENCE

Boma Flow Equalization Basin (FEB) Conceptual Design, South Florida Water Management District, Glades County, FL, 2021

**H&H Engineer.** Reviewed and ranked 6 design alternatives to expand regional storage in the Caloosahatchee River Watershed to mitigate harmful freshwater releases to the Caloosahatchee Estuary. Criteria included cost, complexity, storage, water quality, adaptability, etc.

Computational Fluid Dynamics Modeling to Support Pump Station Designs, U.S. Army Corps of Engineers, Palm Beach and Dade Counties, FL 2022

**Quality Manager.** Provided quality assurance by overseeing a quality control team for CFD and physical modeling for two pump stations – S356 and S426 – in South Florida to support USACE designs. Also served as liaison with the physical modeler. Dr Checks was used to resolve comments from USACE and SFWMD.

Bridge Hydraulic Studies, Florida Department of Transportation, Various Rivers, FL. 1990 – 2023.

**Project Manager, Principal-in-Charge, or Engineer of Record.** Directed over 40 bridge hydraulic studies in Districts 2, 4, and 5. These studies included the dynamic hydraulic modeling of over 1,000 river miles, primarily using tools such as HEC-RAS (1- and 2-D), UNET, TRANQUAL (in-house developed 2D dynamic model), and RMA2. Performed and directed calculations of pier, abutment, and contraction scour, as well as potential channel migration.



OFFICE LOCATION
Jacksonville, FL

#### **EDUCATION**

MS, 1999, Engineering Mechanics (Fluid Mechanics with Coast Engineering emphasis), University of Florida

BS, 1985, Engineering Science and Mechanics (Bio-Fluid Mechanics), University of Tennessee

### PROFESSIONAL REGISTRATION

PE – 1990, FL, 42600 PE – 2000, SC, 20436 PE – 2000, NC, 26116 PE – 2001, LA, 29663 PE – 2002, TX, 89819 PE – 2009, TN, 113541 PE – 2010, PR, 24330 PE – 2019, VA, 061914

### PROFESSIONAL ASSOCIATIONS

Past-President 2014-15, Florida Engineering Society

Member, UNF College of Computing Engineering and Construction Dean's Leadership Council

#### SPECIALIZED TRAINING

- FES/FICE Leadership Institute
- Business Law, UNF
- Littoral Transport Processes, UF
- Public Speaking Certificate, UNF
- CPM-Based Project Planning and Control, UF
- Fundamentals of Accounting

YEAR CAREER STARTED 1986

YEAR STARTED WITH B&V 2023

Where necessary, studies included erosion protection design to protect against bank erosion. Erosion protection design included walls, rip rap, and gabion mattresses. Studies included bridges over Arlington, St. Johns, Matanzas, Tolomoto, Ft. George, Aucilla, San Sebastian, Middle, Nassau, Trout, and Indian Rivers, as well as numerous other waterways. Currently providing technical oversight and coordination with senior FDOT staff regarding ongoing bridge hydraulic studies including FEMA no-rise studies.

#### Hurricane Erosion and Wave Studies, Pinellas, Charlotte, Nassau, Duval, and St. Johns Counties, FL. 1986 – 2023.

**Lead Engineer, Project Manager, Principal-in-Charge.** Led or performed erosion and wave risk assessments, applying a variety of erosion and wave models, for dozens of private and public ocean-front properties to modify FEMA Flood Zones, obtain FEMA V-Zone fill permits, obtain Coastal Construction Control Line permits, or establish coastal design criteria – wave height, erosion, scour, and wave loads – for proposed structures. He recently directed a successful V-Zone Letter of Map Revisions for Eckerd College in Clearwater, FL and Summerhouse Condominiums in St. Augustine, FL.

Herbert Hoover Dike Dam-break Modeling and Mapping, FEMA and U.S. Army Corps of Engineers (USACE) Jacksonville District, Multiple South Florida Counties, FL. 2006 – 2012.

**Principal-in-Charge.** Directed coupled one- and two-dimensional (MIKE-11/MIKE-FLOOD) hydrodynamic and dam break modeling to simulate several levee/dam failure and inundation scenarios. Probabilistic flood hazard mapping coupled the lake level frequency with levee failure probability curves associated with each lake level failure scenario to produce 1% annual chance downstream flood depths and elevations. This project was jointly funded by USACE and FEMA.

Canal Conveyance Capacity Program North Region, South Florida Water Management District (SFWMD), Okeechobee, Highlands, Glades, Polk and Osceola Counties, FL. 2009.

**Principal-in-Charge.** Provided technical oversight for this task order (under a Dredging and Bank Stabilization Contract) to evaluate the current conveyance capacity conditions and deficiencies in canal segments spanning 92 miles of SFWMD canals. Compared current conditions to design canal conditions. Recommended repair or monitoring for deficient segments and dredging for canals with 10% or greater reduction in canal conveyance capacity (defined by HEC-RAS hydraulic modeling).

#### Saturnia Falls Slough Modeling, GL Homes, Collier County, FL. 2006.

**Expert Witness and Principal-in-Charge.** Provided quality assurance and quality control (QA/QC) and successful administrative hearing expert witness testimony (supporting the South Florida Water Management District for their permit approval) for one- and two-dimensional hydrodynamic modeling (HEC-RAS and FESWMS) of rainfall runoff through a portion of the Corkscrew Swamp system that feeds the Cocohatchee Canal. Modeling addressed the effects of the proposed development on flood levels in the swamp and identified flood level reductions created by proposed wetland restoration alternatives. Other modeling efforts addressed the development's stormwater management system designed to provide flood protection and improve swamp hydration during periods of low flow and seepage through the proposed berm surrounding the development.

Storage Treatment Area 2 Hydraulic Modeling and Design Criteria, South Florida Water Management District (SFWMD), Everglades Agricultural Area. 2005.

**Project Principal.** Directed the 2-D hydrodynamic sheet flow modeling (FESWMS) for a proposed expansion cell to increase the storage and treatment capacity of STA 2. Modeling simulated the effects of drainage structures, canals, and the District's regulation operations. Recommended modifications to the size and location of the inflow and outflow canals, the inflow and outflow control structures, and the elevation of internal works, such as relic ditches and roads, to produce optimal water levels and residence times, produce a uniform flow distribution (minimize short-circuiting that reduces water quality treatment objectives). Additional modeling of internal wind setup and wave runup determined levee height requirements under design storm conditions.

#### Levee Seepage Study, South Florida Water Management District, Multiple Sites, FL. 2002 – 2003.

**Project Manager.** Led a study to quantify seepage rates through 18 District levees. Tasks included conceptual development of two-dimensional, cross sectional seepage models characterizing levee and subsurface properties, analytical modeling of seepage rates (performed by a subcontractor), and detailed report production.

Terry Hull, P.E.

#### St. Lucie Estuary Muck Removal Demonstration Project, SFWMD, St. Lucie County, Florida. 1994.

**Lead Coastal Engineer.** Performed wave modeling (HISWA) and sediment resuspension analyses to quantify the turbidity reduction benefits of dredging to various depths for a range of wind/wave conditions. Wave modeling provided estimates of bottom shear stress (created by waves) under the various depth and wind scenarios. Estimated corresponding reduction of suspended sediment concentrations due to reduced bottom shear estimates.

## West Palm Beach (L10/L12) Canal Conveyance Capacity Study, South Florida Water Management District, Palm Beach County, FL. 1993 – 1994.

**Project Manager.** Led this canal conveyance capacity (CCC) project to identify necessary canal improvements and dredging disposal alternatives. Directed field surveying and HEC-2 modeling of 20 canal miles (including eight bridges, one pump station and a flood control gate) of the District's flood control project to evaluate flood risk and sensitivity of Manning's n. Simulated U.S. Army Corps of Engineers regulatory discharge, irrigation/ water supply, and flood scenarios. Recommended and evaluated canal design and dredging/disposal alternatives to improve conveyance and flood control. The study report was officially recognized by the District's Executive Director as the best CCC report developed for the District. Subsequently developed a study approach for a District-wide CCC program.

#### **SELECTED PUBLICATIONS**

- Hull, T.J., and R.B. Taylor, 1999. Effects of Aeolian Transport on the Ponce DeLeon Inlet Sediment Budget, In: Proc. Fourth International Symposium on Coastal Engineering and Science of Coastal Sediment Processes, ASCE, Reston, VA. (Presented at Coastal Sediments 99 in Long Island, NY).
- Hull, T. J., 1999. Modification of a Hydrodynamics Model for Application to a Tidal Inlet, Masters Thesis, University Of Florida, Department of Aerospace Engineering, Mechanics, and Engineering Science, Gainesville.
- Gosselin, M.S., P.E. Dompe, and T.J. Hull, 1999. Analysis of the Behavior of East Pass Inlet, Florida Using Hydrodynamic and Digital Bathymetric Modeling. In: Tait, L. S. (Ed.) The Florida Model, The Nation's First Statewide Beach Management Program, Proceedings of the 12th Annual National Conference on Beach Preservation Technology, St. Petersburg. Florida Shore and Beach Preservation Association.
- Yanez, M.A., R.B. Taylor, and T.J. Hull, 1992. Analysis of Inlet Behavior Using Digital Terrain and Coastal Modeling Techniques: Ponce DeLeon Inlet, Florida. In: Proc. Fifth Annual Conference, Beach Preservation Technology. Tampa, FL.
- Taylor, R.B., T.J. Hull, and W.F. McFetridge, 1986. Estuarine Hydrodynamic Modeling on a Microcomputer. In: Proc. Fourth Conference on Computing in Civil Engineering, ASCE, Boston, MA. (Publications) Boniface A; McKelvey J G and Nthako S: Planning and Design of the Transfer Tunnel, Lesotho Highlands Water Project: Proceedings SANCOT Tuncon 1992.

# COST ESTIMATOR Todd Bednar



#### Why Todd

- Lead Estimator for 35+ years on major infrastructure projects including 3 new pump station designs and involvement in cost estimation for numerous industrial and water related projects across North America
- Confident with providing cost estimation for complex reservoir, dams, & hydropower projects. Todd is capable of estimating cost for most phases of any industrial and hydropower/hydraulic project.
- Member of the Professional Construction Estimators Association and experienced with leading a multi-disciplinary team of estimators on various projects

Todd Bednar has a diverse career beginning with project field assignments then transitioning into estimating. These field assignments provided him with the knowledge, tools, and experience required for the transition into estimating. The knowledge gained, including labor and equipment productivities, crew sizes, man hour rates, & scheduling, on projects such as nuclear power plants, pharmaceutical, healthcare, & industrial, has provided him with valuable insight into how projects are built. All of this has led to his current assignment as principal estimator.

#### PROJECT EXPERIENCE

#### ABTP Integrated Pumping Station (IPS), City of Toronto | \$1.2B, 2017-Ongoing

**Lead Estimator** – Oversight of all estimating functions. Management of discipline estimators, vendor solicitation, risk analysis, and labor productivities. Scope of work includes deep shafts and tunnels, yard pipe, pump house, odor control, screen building, septage receiving, generator & substation building, distribution chamber, diversion chambers, and integration with existing site facilities within an operating treatment plant.

#### Peace River Regional Reservoir No. 3, SFWMD | \$335M, 2023

**Lead Estimator** – Technical cost review of an engineering & construction proposal for a new reservoir, river water intake, pump station, & transmission pipeline to the new and existing reservoir system.

#### **CAREER**

Black & Veatch (since 2015)

Bradley Construction Company (2014 to 2015)

The Roberts Company (2012 to 2013)

Helm Builders (2006 to 2011)

Turner Construction Company (2003 to 2006)

Lend Lease (1997 to 2003)

Yonkers Industries Inc. (1995 to 1997)

URS Corporation (1989 to 1995)

Fluor Corporation (1984 to 1989)

#### **EDUCATION**

Bachelors, Architectural Engineering & Construction Management, Kansas State University, 1984

#### YEARS EXPERIENCE

39 Years

## PROFESSIONAL REGISTRATION

N/A

## PROFESSIONAL ASSOCIATIONS

Associated Builders & Contractors

Professional Construction Estimators Association



#### C-25 Reservoir and Stormwater Treatment Area, SFWMD, St. Lucie County, FL | \$275M, 2023

**Lead Estimator** – Technical cost review & freeboard analysis of an engineering & construction proposal for a new reservoir, pump stations, & related structures. Review also included freeboard alternatives to reduce embankment erosion due to the wave action of the reservoir during abnormal weather conditions.

#### Pensacola & Kerr Dam Renovations, Grand River Dam Authority, Oklahoma | \$1M, 2023

**Lead Estimator** – Civil & structural renovations to the east & west ends of the dam and monitoring upgrades in the dam access tunnel.

#### Lago Cidra Dam Rehabilitation, Commonwealth of Puerto Rico | \$3M, 2021

**Lead Estimator** – Estimating responsibility for renovations to the existing wet well, dry well, & filtration plant intake structure. Work included dredging to remove sediment buildup, work access using barges, and coordination with the local contractors.

#### Fontana & Melton Hill Dam Pump Back Stations, TVA, North Carolina & Tennessee | \$231M / \$235M, 2020

**Lead Estimator** – Project scope included new pump stations at the existing dams to pump water back into the reservoirs to replenish the water supply and power generation.

#### ABTP WAS Thickening Facility and Substation Upgrades, City of Toronto | \$4M, 2018-2018

**Lead Estimator** – Estimating responsibility for the demolition of existing buildings & construction of a new Waste Activated Sludge building within an active treatment facility.

#### Upper York Water Reclamation Centre, York Region | \$7M, 2019

**Mechanical and Civil Estimator** — Estimating responsible for the underground yard piping and process mechanical equipment and piping on the MF Feed System, Cloth Disk Filters, RO Concentrate Pump Station and Storage facilities.

#### Perris Desalination Facility, Eastern Municipal Water District, CA | \$51M, 2018

**Lead Estimator** — Estimating responsibility for a new desalination facility for the County including microfiltration system, reverse osmosis, ultraviolet light, decarbonation, & chemical systems.

#### Groundwater Replenishment System, Orange County Water District, CA | \$190M, 2018-2019

**Lead Estimator** – Expansion of existing 100-MGD Advanced Water Treatment Facility to 130-MGD capacity. New pump station, microfiltration system, chemical storage, reverse osmosis, ultraviolet light, decarbonation, & sodium bisulfite systems.

#### TransAlta Brazeau Gorge Reservoir Storage project, TransAlta | \$3B, 2017

**Lead Estimator** – The project includes a new pump house and three penstocks, each 10 m in diameter.

Rocky Boys Water Treatment Plant, North Central Montana Regional Water System, Great Falls, MN | \$35M, 2017 **Lead Estimator** – New water treatment plant to serve the northwest region of the state.

#### North Water Reclamation Facility, Fox River Water Reclamation District, Chicago, IL | \$20M, 2017

**Lead Estimator** – Upgrade existing phosphorus removal facility and construct new support buildings.



### Bryce J. Weinand, M.S., B.S.

Bryce J. Weinand is a Senior Air Permitting Specialist. Weinand has experience in air permitting regulations across several of Black & Veatch's global business lines including Power Generation, Water, Oil & Gas, and Federal Projects. Weinand specializes in air permit preparations, air regulation compliance assessments, air emissions calculations, hazardous air pollutant assessments, health risk assessments, greenhouse gas inventories and avoidance assessments, hydrogen feasibility studies, and meteorological and climatological studies.

Weinand is also excited to work with clients to achieve their sustainability goals. He specializes in conducting baseline greenhouse gas assessments, life cycle analysis, and greenhouse gas avoidance projects. Weinand understands the needs of clients and assist them with using the proper GHG methods, determining boundaries, identifying data sources, and conducting the GHG analysis. He is familiar with the many variants of the LCA including cradle to grave, cradle to gate, gate to gate, and many more. Weinand also has significant experience in assisting clients with compliance of EPA's Risk Management Plan (RMP) and OSHA's Process Safety Management (PSM) regulation. He has performed as a scribe and facilitator for process

hazard analyses (PHAs) and Hazard Reviews (HRs) and in performing compliance audits for RMP programs at water, wastewater treatment facilities, and power plant facilities.

#### PROJECT EXPERIENCE

#### Navy ERCIP; NavFac; Confidential, United States; 2022-In-Progress

**Air Permitting Assessment - Black & Veatch.** Responsible for leading the air permitting team to provide federal and state rules related to air permitting for several Naval Facility locations. The air permitting assessment provides the project a summary of federal and state rules regarding air permitting that may impact the project.

## **USACE**; Ft. Stewart Microgrid; Georgia, United States; 2021-In-Progress

Air Permitting Assessment - Black & Veatch. Weinand led the execution of the air permitting assessment for a microgrid project at Ft. Stewart, Georgia for the Army Corps of Engineers, Savannah District. In this role, Weinand led the development of the air permitting calculations and summarized the federal and the Georgia state air quality rules for the microgrid project at 15% and 35% design review. This microgrid project provides new natural gas generation (non-emergency engines), integration of existing natural gas generation, behind the meter (BTM) battery energy storage, and integration of utility scale solar PV. Weinand supported two design review presentations/meetings with the USACE and base environmental staff to discuss the air permitting path.

#### USACE; Ft. Benning Microgrid; Georgia, United States; 2021-In-Progress

**Air Permitting Assessment - Black & Veatch.** Weinand led the execution of the air permitting assessment for a microgrid project at Ft. Benning, Georgia for the Army Corps of Engineers, Savannah District. In this role, Weinand led the development of the air permitting calculations and summarized the federal and the Georgia state air quality rules for the microgrid project at 15% and 35% design review. This microgrid project

## AIR QUALITY SCIENTIST

#### **EXPERTISE:**

Air Permitting; Air Quality Scientist; Consulting Engineering Services; Environmental Consulting; Meteorologist

#### **EDUCATION**

Masters, Science, Atmospheric Science, University of Illinois, 2000, United States Bachelors, Science, Atmospheric Science, University of Missouri, 1998, United States TOTAL YEARS OF

TOTAL YEARS OF EXPERIENCE 25.3

BLACK & VEATCH YEARS OF EXPERIENCE

16.3
PROFESSIONAL
ASSOCIATIONS

Air & Waste Management Association - Member LANGUAGE CAPABILITIES

English

OFFICE LOCATION
Overland Park, Kansas, USA:
United States



provides new natural gas generation (non-emergency engines), integration of existing natural gas generation, behind the meter (BTM) battery energy storage, and integration of utility scale solar PV. Weinand supported two design review presentations/meetings with the USACE and base environmental staff to discuss the air permitting path.

#### **Energy Services of Pensacola; Greenhouse Gas Reporting; Pensacola, Florida, United States; 2018-In-Progress**

Air Quality Scientist - Black & Veatch. Responsible for estimating greenhouse gas (GHG) emissions from operation of the client's natural gas distribution system. The GHG emissions estimate prepared for 2017 and 2018 were calculated in accordance with 40 CFR 98, Subpart W and Subpart NN requirements based on data reported in the client's Annual Reports submitted to the U.S. Department of Transportation and U.S Energy Information Administration. The resulting data was input into the United States Environmental Protection Agency's (USEPA) electronic reporting system (e-GGRT).

## Confidential Client; Air Permitting Services; St. Joseph, Missouri, United States; 2014-In-Progress

Air Quality Scientist - Black & Veatch. Black and Veatch conducts air permitting services with a leading Midwest manufacturer of a variety of herbicides, insecticides, and fungicides for agriculture applications. The work includes assisting the client with estimating volatile organic compound (VOC), hazardous air pollutant (HAP), and fugitive particulate matter emissions that would be released from new projects that install new storage and mixing tanks located at the client's facility. The method to estimate possible air emissions is based on an EPA document regarding batch process emissions from pesticide manufacturing. Black & Veatch will assist the client in determining the air permitting path for each project.

## City of Topeka; RMP Services; Water Treatment Plant; Topeka, Kansas, United States; 2011-In-Progress

RMP Specialist - Black & Veatch. Responsible for assisting the WTP with maintaining compliance with the RMP regulation. The services include an ongoing program to assist the WTP with updating RMP documentation relevant to the WTP's chlorine process system whenever changes to staff, the chlorine process, or other documentation occur. Under this program Black & Veatch has conducted hazard reviews, conducted compliance audits, updated standard operating procedures (SOPs), updated chlorine process drawings, updated the RMP manual, and updated the Emergency Response Plan. Weinand also attended the EPA compliance audit conducted at the WTP and assisted the WTP with the compliance audit process. As a result the WTP did not receive any violations from the EPA compliance audit.

## Various Confidential Clients; Due Diligence; United States; 2010-In-Progress

**Air Permitting Specialist - Black & Veatch.** Performed due diligence reviews of air permits, including construction, operation, and acid rain, as well as compliance histories of several facilities located throughout the United States. Facilities include biomass fired units located in Florida.

Google; Staff Augmentation Role with Google; Mountain View, California, United States; 2022



Senior GHG Specialist - Black & Veatch. Responsible for supporting Google's Sustainability Lead for Data Centers. Responsibilities include researching embodied carbon materials that are used in data center construction and reporting the research to google with Google Slides. Work has also included researching sustainability goals of other data center companies. Workload is determined during weekly calls with Google. Other responsibilities include overseeing projects and managing schedules with other employees at Google.

Sacramento Municipal Utility District (SMUD); EPA Renewable Identification Number (RIN) Application; Sacramento, California, United States; 2021-2022

**Senior GHG Specialist - Black & Veatch.** Assisted team in preparing EPA RINs application for client owned renewable electricity production facilities. Advised on RINs application and general EPA policy for client business strategy setting.

Smithfield Foods; Data Mapping Scope 1, 2, and 3 Emissions from Existing LCA; San Jose, California, United States; 2021-2022

**Senior GHG Specialist - Black & Veatch.** Responsible for leading team to develop methods for mapping out Scope 1, 2, and 3 emissions from the client's existing LCA. Responsible for working with client to identify organization boundaries and data gaps in their existing LCA. Assisted team in populating framework of GHG activities for the Power BI tool that will be developed for the client and allow them to track GHG emission for future years.

## Google; Energy-Water Nexus Cooling Study; Mountain View, California, United States; 2021-2022

**Senior GHG Specialist - Black & Veatch.** Responsible for assisting the team in assessing the LCA impact for two different cooling tower technologies proposed for client's data centers. Work that will be conducted for this project include data processing, gathering data needed for the SimaPro model, assisting with conducting the environmental impact, and preparing a report that summarizes the project.

## Orange County Sanitation District; P2-128 TPAD Digesters; Huntington Beach, California, United States; 2021-2022

Air Permit to Construct - Black & Veatch. Responsible for preparing the air permit to construct application for the installation of new anaerobic digesters, digester batch tanks, digester gas boilers, cooling tower, and odor control unit for digester sludge blending facility. Black & Veatch is currently supporting the preliminary design by outlining the South Coast Air Quality Management District (SCAQMD) that will apply to the emission source installed for the project. Black & Veatch is developing the emission calculations from facility data and will determine the associated emission increase to assess the applicability to SCAQMD Regulation XIII - New Source Review. Black & Veatch also is preparing the screening Health Risk Assessment (HRA) in accordance with SCAQMD Rule 1401.

City of Palo Alto; Palo Alto Regional Water Quality Control Plant; Palo Alto, California, United States; 2021-2022

Advanced Water Purification System Environmental Permitting - Black & Veatch. Responsible for preparing the air permit to construct



application for installation of a new odor control unit. Black & Veatch assessed the Bay Area Air Quality Management District (BAAQMD) rules that would apply to the project and provided regulation interpretation during the design of the project. Black & Veatch developed the emission calculation and BACT analysis for new equipment. Black & Veatch also performed the screening level Health Risk Analysis (HRA) for the new emissions from the odor control unit.

## Confidential; Health Risk Assessment (HRA) Services; Bay Area, California, United States; 2019-2022

Health Risk Assessment (HRA) Risk Reduction Scenarios, Onsite HRA, and HRA On-Call Support Services - Black & Veatch. The wastewater treatment client requested additional Health Risk Assessment (HRA) services in advance of a new rule in the Bay Area Air Quality Management District (BAAQMD) to reduce toxic air contaminant (TAC) emissions from existing sources. The project included three separate HRA tasks. The first task included collaboratively working with the client to develop a list of health risk reduction scenarios to examine. Black & Veatch modeled eight separate HRA scenarios to determine possible strategies to reduce the baseline health risk determined in a previous project. After examining the risk reduction results, the client requested three combined risk reduction scenarios. Black & Veatch modeled the combined risk reduction scenarios, developed a risk reduction scenario report, and presented the risk reduction results to facility management, operators, and facility engineers.

The second task that the client requested includes developing the onsite health risk. Black & Veatch examined two separate scenarios that included a snapshot of the current onsite health risk and a projection of the health risk after two significant projects are completed. The health risk results from the two scenarios will assist the client in demonstrating the potential benefit of the two capital projects at the facility. Black & Veatch prepared a report that contains the method, inputs, and onsite HRA results. Black & Veatch also presented the results of the onsite HRA to client management staff.

The third task of the project involves Black & Veatch providing HRA on-call services to the client as needed. The client requested Black & Veatch be available to provide HRA support services for when the Bay Area Air Quality Management District (BAAQMD) approaches them for the official HRA. The client has requested HRA support services for the duration of BAAQMD Rule 11-18 activities, which may include reviewing the official HRA results, providing comments on the official HRA, and/or attending client meetings with the BAAQMD.

## Southern Europe: EU Innovation Fund Application - GHG Avoidance Estimate; Confidential, Confidential; 2021

GHG Avoidance Estimate - Black & Veatch. Black & Veatch completed a "second stage" greenhouse gas (GHG) emission avoidance application for a proposed floating offshore wind and battery storage project being offered into a competitive solicitation for funding by the European Union (EU) Innovation Fund. The application required following a prescribed methodology set forth by the EU Innovation Fund that calculated an estimate of expected emissions during the operation and maintenance of the project, to be contrasted against baseline GHG emissions, which would be displaced. The process and inputs required knowledge and application of specific technical performance parameters of the proposed project, and associated expected maintenance support. Black & Veatch, with its



understanding of operational and maintenance requirements, developed sound estimates for such support from local ports. The application also required assessment of the scalability of the project, owning to its potential to be replicated and offer similar GHG avoidance benefits. While the methodology was prescriptive, it also allowed for innovation concepts, such as demonstration of new technologies for the benefit of building a sound foundation from which to grow a fleet demonstrating proven commercialization.

## City of San Jose; San Jose-Santa Clara Regional Wastewater Facility; San Jose, California, United States; 2020-2021

New Dewatering Building Air Permit to Construct - Black & Veatch. Responsible for preparing the air permit to construct application for installation of a digested sludge dewatering building. The dewatering building new emission sources includes centrifuges, sludge cake conveyors, sludge cake bins, and sludge cake loading. Black & Veatch assessed the Bay Area Air Quality Management District (BAAQMD) rules that would apply to the project and provided regulation interpretation during the design of the project. Black & Veatch developed the emission calculation and BACT analysis for new equipment. Black & Veatch also performed the screening level Health Risk Analysis (HRA) for the dewatering building.

## Natural Gas Utility; GHG Inventory Assessment; Pennsylvania, United States; 2020

Air Quality Scientist - Black & Veatch. Responsible for preparing the baseline greenhouse gas (GHG) inventory for the client's natural gas gathering, transmission, and distribution. The baseline inventory included gathering the data needed to estimate Scope 1 (direct GHG emissions) and Scope 2 (indirect GHG emissions). The assessment also included some of the optional GHG Scope 3 emissions. Another aspect of the report was to contact peers of the client and compare them to Peoples method and magnitude of GHG emissions. Finally, the project estimated the reduction of GHG that would be realized in current initiatives and also recommended other initiatives that Peoples could employ to obtain further reductions. A method to estimate GHG emissions from methane leaks was also developed.

# Orange County Sanitation District (OCSD); P2-98 Air Permit to Construct; Huntington Beach, California, United States; 2018-2020

Air Quality Scientist - Black & Veatch. Responsible for preparing the air permit to construct application for the replacement of four primary clarifiers and the existing odor control scrubber complex with new primary clarifiers and a new odor control scrubber complex at the Huntington Beach wastewater treatment plant. Black & Veatch developed the emission calculations from facility data and determined the net emissions change to assess the applicability to South Coast Air Quality Management District (SCAQMD) Regulation XIII - New Source Review. Black & Veatch also prepared the screening Health Risk Assessment (HRA) in accordance with SCAQMD Rule 1401. The air permit application for the project includes the applicable SCAQMD forms, drawings, emission calculations, and the technical support document which was supplied to OCSD for submittal to SCAQMD.

#### **U.S. Air Force Civil Engineer Center; Value Engineering**



#### **Initiative Support ; Multipl, United States; 2019**

Air Quality Scientist - Black & Veatch. Black & Veatch was contracted with the United States Air Force Civil Engineering Center (AFCEC) to support their subcontractor for the Value Engineering (VE) initiative. The VE initiative mission is to maximize the effectiveness and minimize regulatory liabilities of the USAF air quality program through value engineering. Black & Veatch coordinated with the AFCEC's subcontractor for the VE initiative to conduct site visits to three USAF bases. The purpose of the site visits was to conduct an over-arching review of the base-wide air permitting program and identify potential improvement related to air regulatory and air compliance in order to reduce the risk of receiving violations from State and EPA inspections. In advance of each site visit Black & Veatch conducted a desktop technical review of the base's air permits, compliance related documents, and applicable state and federal regulations that were applicable to the base. During each VE site visit Black & Veatch attended meetings with the base's air program manager and contributed to the discussion related to the air permit requirements and related compliance documents in order to identify any compliance related risks. The site visit included conducting a walk-through of specific air emission processes (i.e. boilers, engines, painting and depainting operations, airplane maintenance operations, storage tanks), interviewing USAF personnel responsible for operation of specific emission units, reviewing air permit documents and air compliance documents, and providing a list of observation verbally to the air program manager prior to leaving the air base. Black & Veatch assisted the AFCEC VE team after the site visit in refining the list of observations and providing corrective action support as needed to assist the air base in resolving the final observations compiled during the site visit. The goal of the AFCEC VE team is to support the air program manager, as needed to reduce the risk of compliance violations from state and EPA inspections.

#### City of Oceanside San Luis Rey Water Reclamation Facility; Greenhouse Gas Assessment; Oceanside, California, United States; 2018-2019

Air Quality Scientist - Black & Veatch. Responsible for conducting a baseline greenhouse gas (GHG) emissions analysis for existing emissions sources at the wastewater treatment plant. The existing emission sources that emit GHG emissions include internal combustion engines, waste gas flares, plant owned vehicles, boilers, wastewater treatment process, electricity consumption by the facility, and natural gas combustion needed for facility buildings. The methodology outlined in the California Air Resources Board (CARB) publication titled "Local Government Operations Protocol for the Quantification and Reporting of Greenhouse Gas Emissions Inventories, Version 1.1" was used to calculate Scope 1 and Scope 2 GHG emissions. The purpose of the project was to provide an estimate of the facility's baseline GHG emissions profile such that it can be compared to other GHG emission scenarios being considered for future modifications to the facility.

#### Confidential Client; BAAQMD Rule 11-18 Health Risk Assessment (HRA) Services; Bay Area, California, United States; 2017-2018

**Air Quality Scientist - Black & Veatch.** Responsible for preparing a baseline Health Risk Assessment (HRA) for a wastewater treatment plant in advance of a new rule in the Bay Area Air Quality Management District (BAAQMD) aimed at reducing toxic air contaminant (TAC) emissions from



existing facilities. The project collected data on each emission source that emitted TACs, developed representative emission rates, and used approved models, such as AERMOD and Hotspots Analysis and Reporting Program Version 2 (HARP 2), to estimate current health risk impacts associated with the facility's TAC emissions. The project included examining the emission sources and pollutants of concern to assist the client with planning ahead for the new rule and costs associated with reducing TAC emissions.

# Kansas Army National Guard; Engine Applicability Assessment; Topeka and Wichita, Kansas, United States; 2016-2017

Air Quality Scientist - Black & Veatch. Responsible for preparing a report that assessed the applicability of regulations for Reciprocating Internal Combustion Engines (RICE) that are owned and operated by the Kansas Army National Guard (KSARNG). The report summarized the requirements individually for each emergency engine based on the National Emission Standards for Hazardous Air Pollutants(NESHAP) for Stationary Reciprocating Internal Combustion Engines (40 CFR Part 63, Subpart ZZZZ, New Source Performance Standards (NSPS) for Stationary Compression Standards for Stationary Spark Ignition Internal Combustion Engines (40 CFR Part 60, Subpart JJJJ), and NSPS for Stationary Compression Ignition Internal Combustion Engines (40 CFR Part 60, Subpart IIII). The project included site visits to each engine, interviews of maintenance staff, and review of documents that provided data on the engines. Ultimately the report provide the KSARNG a handbook to decode the complex requirements currently applicable to each engines and provided the requirements that would be applicable if the engine was recategorized for non-emergency purposes.

# City of San Diego; RMP Services for Alvarado Water Treatment Plant; San Diego, California, United States; 2015-2016

RMP Specialist - Black & Veatch. Responsible for assisting the WTP with the five-year update to the facility's RMP as required by the EPA's RMP, the California Governor's Office of Emergency Services (CalOES) CalARP, and the Occupational Safety and Health Administration (OSHA) PSM rules. The facility uses chlorine and aqueous ammonia for their water treatment process. The project included updating the RMP manuals, conducting compliance audits, conducting a hazard review, updating the off-site consequence analysis, and preparing the facility's online submittal to EPA via the CDX system.

### Missile Defense Agency (MDA); Enivironmental Impact Assessment (EIS) for CONUS CIS; United States; 2014-2016

Air Quality Scientist - Black & Veatch. Responsible for preparing the air quality impact assessment for a proposed action that included installation of emergency reciprocating internal combustion engines (RICE) and boilers for heating purposes. The air quality impact analysis was conducted for various sites in the eastern United States. The project required calculating estimated emissions from construction sources (combustion source and fugitive emissions) and estimating emissions from operational sources (i.e., backup generators, boilers, worker vehicles, and on-road haul/delivery trucks). The air emission calculations during operation and construction were used to determine the impact to the local and regional air quality, as well as determine if a general conformity determination was required for the project.



# Missile Defense Agency; Environmental Assessment; Anderson, Alaska, United States; 2015

Air Quality Scientist - Black & Veatch. Responsible for preparing the air quality impact assessment for a proposed action that included installation of emergency reciprocating internal combustion engines (RICE) and boilers for heating purposes. The project required calculating estimated emissions from construction sources (combustion source and fugitive emissions) and estimating emissions from operational sources (i.e., backup generators, boilers, worker vehicles, and on-road haul/delivery trucks). The ACAM model was utilized to estimate the estimate of air emissions during construction of the project. The air emission calculations during operation and construction were used to determine the impact to the local and regional air quality, as well as determine if a general conformity determination was required for the project.

# Tri-State Generation and Transmission Association; RMP Services; Colorado, United States; 2014-2015

RMP Specialist - Black & Veatch. Performed as a scribe for the process hazard analysis (PHA) for a new process at the facility. The PHA sessions assisted Tri-State in identifying several changes to the design that will be implemented into the final design prior to construction of process system. The PHA sessions also identified the worst-case and alternative release scenarios, which were used in performing the Offsite Consequence Analysis (OCA) that is a requirement of EPA's Risk Management Plan regulation. Prepared draft standard operating procedures for the facility.

# **GNPower Kauswagan; Environmental Assessment; Lanao del Norte, Davao Region, Philippines; 2014**

Air Quality Scientist - Black & Veatch. Responsible for preparing an air quality assessment report for a proposed power plant that would be located in the Philipines. The air quality assessment report provided an evaluation of the project's proposed emission rates compared to those listed in Philippine air standards and World Bank/International Finance Corporation (IFC) guidelines. The assessment also included a description of the preliminary air dispersion modeling conducted for the proposed project and an assessment of the air quality in the airshed where the project is located. Equator Principles were also applicable to the project, which includes a requirement for a greenhouse gas assessment. The air quality assessment report included a review of the greenhouse gas analysis provided in the proposed projects Environmental Impact Statement (EIS) and how the project intended to comply with this requirement.

# Metropolitan St. Louis Sewer District; Lemay and Bissell Point WWTP; St. Louis, Missouri, United States; 2014

Air Quality Scientist - Black & Veatch. Responsible for assisting MSD with preparing a construction permit application for planned modifications to each of the plants. The planned modifications are required to comply with EPA's Sewage Sludge Incinerator Maximum Achievable Control Technology regulation (40 CFR 60, Subpart MMMM). As typical of construction permit applications, the project included estimating the baseline and actual air emissions, obtaining the necessary permit application forms, and conducting a regulatory review in support of the application preparation

Brownsville Board of Public Utilities; Silas Ray Power Plant – Unit 9 Standard Permit Renewal; Brownsville, Texas, United



#### **States: 2014**

Air Quality Scientist - Black & Veatch. Responsible for assisting BPUB with preparing the 10 year renewal of its State of Texas New Source Review permit for the Unit 9 combined cycle combustion turbine located at the Silas Ray Power Plant. As typical of permit renewal applications, the project included gathering plant data, establishing the emissions inventory, obtaining the necessary permit application forms, and conducting a regulatory review in support of the application preparation. The renewal application was submitted to the TCEQ in October 2014 and was renewed by the agency within 12 weeks.

# Miami-Dade County Water and Sewer Department; RMP Services; Miami, Florida, United States; 2014

**RMP Specialist - Black & Veatch.** Assisted in assisting the client with required activities that are part of the five-year RMP update required by EPA. The RMP activities that were conducted included conducting compliance audits, revalidation of the previous PHAs, updating the RMP submittal, and updating the RMP manual.

# City of El Dorado; RMP Services; El Dorado, Kansas, United States; 2014

**RMP Specialist - Black & Veatch.** Conducted a compliance audit for the chlorine system as a component of the facility's RMP. As part of the compliance audit process, a walk-through inspection was conducted to understand and verify the system prior to reviewing the facility's documents that demonstrate compliance with EPA's RMP regulation.

# Tampa Electric Company; Risk Management Plan Services; Bradley, Florida, United States; 2011-2014

RMP Specialist - Black & Veatch. Performed as a scribe for the process hazard analysis (PHA) of the facility's anhydrous ammonia system for use in a selective catalytic reduction (SCR) system. TECO is in the process of converting several of their simple cycle combustion turbines to combined cycle. The initial PHA was conducted at 50% design (2013) and updated at 100% design (2014). The PHA sessions assisted TECO in identifying several changes to the design that will be implemented into the final design prior to construction of the ammonia process system. The PHA sessions also identified the worst-case and alternative release scenarios, which were used in performing the Offsite Consequence Analysis (OCA) that is a requirement of EPA's Risk Management Plan regulation.

# Sacramento Municipal Utility District; BioEnergy Assessment; Sacramento, California, United States; 2013

Air Quality Scientist - Black & Veatch. Assisted in preparing an assessment of air permit requirements for two different biomass gasification processes being considered. The assessment focused on the implications to air permitting requirements among eight different counties where the project could be sited. The majority of the assessment included discussion of the New Source Review (NSR) permitting requirements, Best Available Control Technology (BACT) and Lowest Achievable Emission Rate (LAER) thresholds and requirements, Emission Offset thresholds, and discussion of potential source-specific requirements (i.e., New Source Performance Standards and Maximum Available Control Technology (MACT) for the two types of biomass gasification technologies being considered.



# W.R. Meadows; Air Permit Services; Boonville, Missouri, United States; 2013

Air Quality Scientist - Black & Veatch. Responsible for assisting W.R. Meadows in obtaining a renewed operating permit for an existing manufacturing facility in Booneville, Missouri. As part of the renewal process Black & Veatch assessed the applicability of the National Emission Standards for Hazardous Air Pollutants for Area Sources: Industrial, Commercial, and Institutional Boilers, commonly known as Area Source Boiler MACT, and incorporated these requirements into their renewed operating permit. The project also included assisting the facility with understanding the requirements of the Area Source Boiler MACT regulation and providing guidance to the facility on how to demonstrate initial compliance, as well as maintain ongoing compliance.

# **USTDA NEA; NG Tri-Generation Climate Greenhous Gas Impact Assessment; Tianjin, China; 2013**

Air Quality Scientist - Black & Veatch. Responsible for performing a climate change impact assessment for implementation of a Tri-Generation Distributed Energy Combined Cooling, Heat and Power (CCHP) project at two locations in China. For each project an estimation of carbon dioxide (CO2) emissions was developed for a base case, which would be the emissions if the Tri-Generation CCHP distributed energy project was not developed, and a Tri-Generation case, which is based on the combustion sources proposed for the Tri-Generation CCHP distributed energy projects that would be used to offset existing CO2-intensive generation. The change in CO2 emissions between the base case and Tri-Generation case provided a quantification of the benefits from a carbon emissions perspective for the Tri-Generation CCHP distributed energy projects.

# Orange County Sanitation District; Project J-111 Plant Nos. 1 and 2 Central Power Generation Systems AQCS; Orange County, California, United States; 2012-2013

Air Quality Scientist - Black & Veatch. Assisted in preparing air permit application for the installation of post-combustion air quality control systems (AQCS) to digester gas-fired internal combustion engines at Orange County Sanitation District's Plant 1 and 2. The two plants are located within the South Coast Air Quality District (SCAQMD) and were applicable to the revised regulation 1110.2, Emissions from Gaseous and Liquid Fueled Engines, which required internal combustions engines to comply with more stringent emission limits for the pollutants NOx, VOC, and CO. The air permit application also contained a Health Risk Assessment (HRA) for the installation of the digester gas engines based on SCAQMD Rule 1401. The post-combustions AQCS that will be installed includes an Oxidation Catalysts, Selective Catalytic Reduction system, and Urea injection system. The project also includes installation of a digester gas cleaning system prior to combustion of digester gas in the engines.

# Brownsville Board of Public Utilities; Reciprocating Internal Combustion Engine – Applicability; Brownsville, Texas, United States: 2013

**Air Quality Scientist - Black & Veatch.** Responsible for assisting BPUB in assessing the applicability of requirements for the RICE National Emissions Standards for Hazardous Air Pollutants (NESHAPS) regulation, commonly referred to as RICE MACT, found in 40 CFR 63, Subpart ZZZZ, for existing RICE engines owned by the city of Brownsville. The assessment included determining the rule applicability and identifying any subsequent



requirements (including regulatory notification submittals) associated with the rule for 10 RICE engines that were located at various locations within the city of Brownsville.

# Brownsville Board of Public Utilities; Silas Ray Power Plant – Unit 10 Standard Permit Renewal; Brownsville, Texas, United States; 2013

Air Quality Scientist - Black & Veatch. Responsible for assisting BPUB with preparing the 10 year renewal of its electric generation standard permit for the Unit 10 simple cycle combustion turbine located at the Silas Ray Power Plant. The project included preparing the application to meet the general and specific emission requirements of the "Air Quality Standard Permit for Electric Generating Units with an effective date of May 16, 2007". As typical of permit renewal applications, the project included gathering plant data, establishing the emissions inventory, obtaining the necessary permit application forms, and conducting a regulatory review in support of the application preparation. The renewal application was submitted to the TCEQ in 2013 and was renewed by the agency within 10 weeks.

# Brownsville Board of Public Utilities; Standard Permit Renewals; Brownsville, Texas, United States; 2012

Air Quality Scientist - Black & Veatch. Responsible for preparing the 10 year renewals of four electric generation standard permits for distributed generation engines located at various points around Brownsville. As typical of permit renewal applications, the project included gathering plant data, establishing the emissions inventory, obtaining the necessary permit application forms, and conducting a regulatory review in support of the application preparation. The renewals were submitted to the TCEQ in 2012 and were renewed by the agency within 6 weeks.

# BioKyowa, Inc.; Construction Permit Application; Cape Girardeau, United States; 2012

Air Permitting Specialist - Black & Veatch. Prepared construction permit application and forms for planned modifications to an existing human and animal feed additives manufacturing plant. As part of the project, estimated emission increases were calculated as a result of the proposed modifications to the different process. The resulting potential emission increases were below de minimis emission rates and the project will require only a de minimis construction permit.

## City of Winston-Salem; Annual Emissions Reports; Winston-Salem, North Carolina, United States; 2012

**Air Quality Scientist - Black & Veatch.** Developed emission estimates for two wastewater treatment facilities firing a mix of digester gas, natural gas, and fuel oil. Emissions were estimated for operation of combustion source boilers, internal combustion engines, and flares. Prepared the submittal of the emissions estimate to submit to the local compliance agency.

# Confidential Client; Compliance Strategy Assessment; Multiple Oil Fired Facilities;; Hawaii, United States; 2011-2012

Air Quality Scientist - Black & Veatch. Responsible for performing air dispersion modeling (AERMOD) for multiple existing coal fired facilities in Hawaii. The project scope is to determine the facility's compliance with the newly promulgated 1 hour National Ambient Air Quality Standards (NAAQS) for nitrogen oxides (NOx) and sulfur dioxide (SO2), and the



particulate matter less than 2.5 microns in diameter (PM2.5) NAAQS. The NO2 modeling analysis incorporated the use of Tier 3 methodologies: specifically, the Ozone Limiting Method (OLM) and the Plume Volume Molar Ratio Method (PVMRM). The modeling ultimately determined the level of control that would be needed on a unit basis to bring the facility into compliance with NAAQS. Additionally, he was responsible for preparing reports demonstrating the meteorological representativeness of the meteorological data used in the modeling for the facilities. The location of the facilities is in a region that could not use the AERSURFACE program to derive surface characteristics for the area surrounding the facilities. Instead, he used accepted published methodology to calculate the surface characteristics manually for each facility, and used the calculated surface characteristics in AERMET to create the meteorological data for AERMOD.

# Detroit Edison Company; Fermi 3 Combined Operating License (COL) Application Project; Enrico Fermi Nuclear Facility; Michigan, United States; 2007-2012

Meteorologist / Air Quality Scientist - Black & Veatch. Responsible for assisting in coordinating and preparing analysis for air quality and meteorological requirements. Such requirements include analyzing large meteorological and climatological datasets in order to provide a detailed statistical analysis of normal daily and extreme weather conditions for the Fermi 3 nuclear facility and surrounding region. Other requirements include calculating probable maximum annual frequency of meteorological events (i.e., dust storms, precipitation, tornadoes, and extreme temperatures); calculating estimated emissions from construction sources (combustion source and fugitive emissions); and estimating emissions from operational sources (i.e., cooling towers, backup generators, fire pumps, worker vehicles). Tracked the Nuclear Regulatory Commission (NRC) guidelines and developed the meteorology and air quality sections for the COLA and Final Safety and Analysis Report (FSAR) that are submitted to the NRC. Attended meetings and continues to support the project for air quality and meteorological-related activities.

# Saudi Electricity Company; Stack Height Air Modeling; Riyadh, Saudi Arabia; 2011

**Air Quality Scientist - Black & Veatch.** Performed air quality modeling using ISCST3 Prime for 40 simple-cycle combustion turbines firing heavy crude fuel oil that will be converted into combined cycle combustion turbines with heat recovery steam generators (HRSGs). The project considered raising the stack height to assess the effect on air quality modeled ground-level impacts.

### JEA; Title V Initial Permit Application, Simple Cycle Combustion Turbines; JEA Greenland Energy Center; Jacksonville, Florida, United States; 2011

**Air Permit Specialist - Black & Veatch.** Assisted in preparation of an initial Title V permit application for a newly constructed electric generating station in Jacksonville, Florida. The primary units at the facility are two simple cycle combustion turbines. Performed walkthrough of facility and inventoried combustion sources for the air permit application.

# Grand River Dam Authority; PSD Construction Permit Application; Coal Fired Complex; Oklahoma, United States; 2011

Air Quality Scientist - Black & Veatch. Performed air dispersion modeling



(AERSCREEN) for an existing coal fired facility. Maximum modeled impacts were determined using surface characteristics derived from AERSURFACE and meteorological data from a local Oklahoma mesonet site. The resulting application document was major for carbon monoxide (CO) and minor for all other pollutants.

### CST Storage; Class I Renewal Operating Permit Application; Manufacturing Plant; Parsons, Kansas, United States; 2011

Air Permit Specialist - Black & Veatch. Prepared air permit application for renewal of state of Kansas Class I Operating Permit. The facility has a potential to emit greater than 100 tons per year of VOCs. During the most recent renewal period, the facility's shot blast, machining, and welding activities became subject to 40 CFR 63 Subpart XXXXXX, National Emission Standards for Hazardous Air Pollutants: Area Source Standards for Nine Metal Fabrication and Finishing Source Categories.

## PG&E; Construction Emissions Estimate, Transmission Line Reconductoring; San Francisco, California, United States; 2011

Air Quality Scientist - Black & Veatch. Developed emissions estimate for construction activities associated with the reconductoring of a segment of transmission lines located near San Francisco, California. Emissions were estimated for operation of combustion source non-road construction equipment, on-road vehicles, and helicopters. The project estimated emissions were compared to emissions thresholds applicable for construction projects in the Bay Area Air Quality Management District (BAAQMD).

### Confidential Client; Various Projects; United States; 2010-2011

**Air Quality Scientist - Black & Veatch.** Prepared emissions inventory using plant-specific operational data from the Energy Velocity database. Prepared high-level analysis and developed risk of retirement for coal fired units in the central and southern United States based on capacity of unit and air permitting regulations.

# Hastings; RMP Services; Anhydrous Ammonia System; Hastings, Nebraska, United States; 2010

**RMP Specialist - Black & Veatch.** Assisted in completing a hazard review of the facility's anhydrous ammonia system for use in a selective catalytic reduction (SCR) system and a coal fired power plant. Developed an RMP manual for the plant and assisted the client in preparing several other RMP elements necessary for submittal to the EPA.

# BioKyowa; Title V Renewal; Cape Girardeau, Missouri, United States; 2010

**Air Permitting Specialist - Black & Veatch.** Prepared a renewal Title V permit application for an animal and human feed additive manufacturer. The primary emission units at the facility include natural gas fired steam boilers, wastewater treatment plant, chemical storage tanks, and vent filters for various processes of the production lines.

# City of Wichita; RMP Compliance Audit; Water Treatment Plant; Wichita, Kansas, United States; 2009

**RMP Specialist - Black & Veatch.** Assisted in completing a compliance audit for the chlorine and ammonia system as a component of the RMP.



### City of Bristol; RMP Compliance Audit and Process Hazard Analyses (PHAs); Water Treatment Plant; Bristol, Connecticut, United States; 2009

**RMP Specialist - Black & Veatch.** Assisted in completing a compliance audit and PHAs for the chlorine system as a component of the RMP.

# City of Hannibal; RMP Compliance Audit and Hazard Review; Wastewater Treatment Plant; Hannibal, Missouri, United States; 2009

**RMP Specialist - Black & Veatch.** Assisted in completing a compliance audit and hazard review for the chlorine system as a component of the RMP.

# Sun Energy LLC; Air Permit Application; Louisiana, United States; 2009

Air Quality Scientist - Black & Veatch. Provided air quality assessment services related to determining the amount of federal hazardous air pollutants, as well as state toxic air pollutants, potentially emitted from the operation for a first-of-its-kind municipal solid waste plasma arc gasification electric generation facility. The project consisted of a 2,500 ton per day gasification process resulting in the production of 115 MW of electricity to the grid for distribution. Additionally, assisted in the development of the air quality permit forms for a minor source permit application.

# Los Angeles Department of Water & Power; Air Permit Application and Health Risk Assessment; Los Angeles, California, United States; 2008-2009

Air Quality Scientist - Black & Veatch. Provided air quality and health risk assessment services required for a minor source air permit application package for the construction of two new 22 MW LM 2500 combustion turbines fired on digester gas produced at the Hyperion Treatment Plant. The project included air dispersion modeling for both criteria pollutants and toxic air contaminants for various modes of operation, including normal operation, startup / shutdown, and commissioning. The toxic air contaminants modeling included performing a Tier 4 Health Risk Assessment.

# Entergy Lousiana, LLC; River Bend Unit 3 COL Application Preparation, River Bend Nuclear Facility; St. Francisvile, Louisiana, United States; 2007-2009

Meteorologist / Air Quality Scientist - Black & Veatch. Assisted in coordinating and preparing analysis for air quality and meteorological requirements. Such requirements included analyzing large meteorological and climatological datasets in order to provide a detailed statistical analysis of normal daily and extreme weather conditions for the River Bend Unit 3 Nuclear Facility and surrounding region. Other requirements included calculating probable maximum annual frequency of meteorological events (i.e., dust storms, precipitation, tornadoes, and extreme temperatures); and calculating estimated emissions from the cooling tower. Tracked the NRC guidelines and aided in the development of the meteorology and air quality sections for the COLA and FSAR that are submitted to the NRC.

JEA Greenland Energy Center; Prevention of Significant Deterioration Air Permit Application; Greenland Energy Center;



#### Florida, United States; 2008

**Air Quality Scientist - Black & Veatch.** Provided air quality assessment services related to determining the potential impact of the conversion from a single cycle configuration to a 2 x 1 combined cycle configuration. Assisted in permit application services, including Class II air dispersion modeling and air permit application preparation.

City Water, Light, & Power; RMP Compliance Audit; Dallman Power Station; Springfield, Illinois, United States; 2008

**RMP Specialist - Black & Veatch.** Assisted in completing a compliance audit for the ammonia system as a component of the RMP.

City Water, Light, & Power; RMP Compliance Audit; Water Purification Plant; Springfield, Illinois, United States; 2008

**RMP Specialist - Black & Veatch.** Assisted in completing a compliance audit for the chlorine system as a component of the RMP.

Florida Municipal Power Agency; Title V Air Operating Permit Application; Treasure Coast Energy Center; Fort Pierce, Florida, United States; 2008

**Air Quality Scientist - Black & Veatch.** Provided air quality assessment services related to determining the impact from the operation of natural gas turbines at the combined cycle power plant. Assisted in permit application services, including Class II air dispersion modeling.

Topeka Water Treatment Plant; RMP Services; Water Treatment Plant; Topeka, Kansas, United States; 2007

**Air Quality Scientist - Black & Veatch.** Assisted client in development of the plant's RMP manual, updating drawings, conducting hazard review, and updating manual of standard operating procedures.

#### **PRESENTATIONS & PUBLICATIONS**

"Mesoscale Shear Eddies in the Upper Troposphere." Monthly Weather Review, Volume 128, Issue 12. December 2000.

"Climatological Study of the Relationship Between Clouds and Surface Temperature During Formation of Arctic Air Outbreaks in North America." Master's Thesis. October 2000.



### **Dave Friesen**

David Friesen has 23 years of experience in Project Management, Site Acquisition, and Zoning. As a twenty plus year veteran of the industry in Michigan, Ohio, Kentucky, Illinois, Indiana, Wisconsin, Minnesota, Pennsylvania, Tennessee, and Florida. His experience has span and includes contract and lease negotiation, business development, financial management, and coordinating with clients, landowners, stakeholders, team members and vendors to meet project goals. He is adept at managing third party services such as environmental reports, engineering analysis, and construction drawings. David has been responsible for managing site acquisition teams and contractors, and now serves as Sr Land Services Manager for Black & Veatch's Telecommunications Division and overseeing site acquisition for AT&T's Ohio/Pennsylvania market.

#### PROJECT EXPERIENCE

# AT&T; AT&T Turf, AT&T - BAU, GSM, LTE, BTS, Carrier Adds; Pittsburgh, Pennsylvania, United States; 2011-In-Progress

**Sr Land Services Manager - Black & Veatch.** Oversee AT&T projects in Pennsylvania and Ohio region from Startup to construction handoff. GSM, BAU, Carrier Add, BTS, WCS, First Net, overlay upgrades. 800+ sites. Duties included Day to Day operations, tracking deliverables, managing vendors / contracts, client reporting, information integrity, maintain good client relations, Scheduling, coordination with Engineering and Environmental teams. Jurisdictional interface for problem solving. negotiations with property owners, and counsel.

Oversee Sprint Nextel projects for Samsung OEM in Minnesota. Duties included Day to Day operations, tracking deliverables, managing vendors / contracts, client reporting, information integrity, maintain good client relations, Scheduling, coordination with Engineering and Environmental teams. Jurisdictional interface for problem solving. negotiations with property owners, and counsel.

## AT&T; AT&T Overlay; Farmington Hills, Michigan, United States; 2008-2011

**Site Acquisition Manager - Goodman Networks, Inc..** Oversee AT&T projects in Michigan region from Startup to construction handoff. Worked on New Site Builds, and overlay upgrades. 300+ fiber to cell sites completed. 150+ complex growth sites completed. 50+ sites implemented dual band. Duties included Day to Day operations, tracking deliverables, managing vendors / contracts, client reporting, information integrity, hiring personnel.

### AT&T; AT&T; Indianapolis, Indiana, United States; 2006-2008

**Site Acquisition Manager - Wireless Facilities, Inc..** Oversee Sprint-Nextel Synergy projects in Michigan region from scope to construction handoff. 150+ synergy sites. Duties included Day to Day operations, tracking deliverables, managing vendors / contracts, client reporting, information integrity, hiring personnel.

Oversee AT&T projects in Indianapolis from scope to construction handoff. 85+ overlay sites. Duties included Day to Day operations, tracking deliverables, managing vendors / contracts, client reporting, information integrity.

## SITE ACQUISITION MANAGER

#### **EXPERTISE:**

Site Development, Land Use, Property Zoning, ROW, Utility procurement, Leasing, Negotiations, Communication, Leadership

#### **EDUCATION**

Bachelors, Business Administration, Negotiations, Oakland University, 1992, United States TOTAL YEARS OF EXPERIENCE

23.5

12.9

BLACK & VEATCH YEARS OF EXPERIENCE

LANGUAGE CAPABILITIES OFFICE LOCATION

Michigan, USA: United States



# AT&T, Fiber Tower, Metro PCS, and Nextel Communications; AT&T, Fiber Tower, Metro PCS, and Nextel Communications; Harper Woods, Michigan, United States; 2003-2006

**Acquisition/Zoning Manager - Axiom Consulting Group, LLC.** Site Development consultant.

Provided Site Acquisition and Zoning services to Metro PCS in the Michigan market. Duties included Day to Day operations, Identifying potential raw land candidates and provide 'winning site selections' to the client for review. Negotiate leasing agreements, prepare zoning summaries to local and state jurisdictions for compliance. Prepare and attend Zoning meetings to gain approvals from local and state jurisdictions, tracking deliverables, coordinating third party services, client reporting, information integrity.

Provided Site Acquisition and Zoning services to Cingular Wireless (now AT&T) in the Michigan market. Duties included Day to Day operations, Identifying potential raw land candidates and provide 'winning site selections' to the client for review. Negotiate leasing agreements, prepare zoning summaries to local and state jurisdictions for compliance. Prepare and attend Zoning meetings to gain approvals from local and state jurisdictions, tracking deliverables, coordinating third party services, client reporting, information integrity.

Provided Site Acquisition and Zoning services to Fiber Tower in the Michigan market. Focus on downtown Detroit and small cell development. Duties included Day to Day operations, Identifying potential candidates and provide 'winning site selections' to the client for review. Negotiate leasing agreements, prepare zoning summaries to local and state jurisdictions for compliance. Prepare and attend Zoning meetings to gain approvals from local and state jurisdictions, tracking deliverables, coordinating third party services, client reporting, information integrity.

Provided Site Acquisition and Zoning services to Nextel in the Michigan market. Duties included Day to Day operations, Identifying raw land potential candidates and provide 'winning site selections' to the client for review. Negotiate leasing agreements, prepare zoning summaries to local and state jurisdictions for compliance. Prepare and attend Zoning meetings to gain approvals from local and state jurisdictions, tracking deliverables, coordinating third party services, client reporting, information integrity.

# Nextel, US Cellular, Cingular Wireless (now AT&T); Nextel, US Cellular, Cingular Wireless (now AT&T); Chicago, Illinois, United States; 2003

**Site Acquisition Specialist - Wireless Facilities, Inc.** Provided Site Acquisition and Zoning services to US Cellular in the Illinois market. 15+ raw land sites. Duties included Day to Day operations, Identifying potential raw land candidates and provide 'winning site selections' to the client for review. Negotiate leasing agreements, prepare zoning summaries to local and state jurisdictions for compliance. Prepare and attend Zoning meetings to gain approvals from local and state jurisdictions, tracking deliverables, coordinating third party services, client reporting, information integrity.

Oversee/work on Cingular GSM overlay project in Illinois market. 122+ overlay projects. from Startup to construction handoff. Duties included Day to Day operations, tracking deliverables, managing vendors / contracts, client reporting, information integrity.



Oversee/work on Cingular GSM overlay project in Kentucky / Tennessee markets. 337+ overlay projects. from Startup to construction handoff. Duties included Day to Day operations, tracking deliverables, managing vendors / contracts, client reporting, information integrity.

Provided Site Acquisition and Zoning services to Nextel Communications in the Michigan market. Duties included Day to Day operations, Identifying potential raw land candidates and provide 'winning site selections' to the client for review. Negotiate leasing agreements, prepare zoning summaries to local and state jurisdictions for compliance. Prepare and attend Zoning meetings to gain approvals from local and state jurisdictions, tracking deliverables, coordinating third party services, client reporting, information integrity.



## **Drew Clark Ackerman, PE**

Mr. Ackerman is an analytical, data-driven water resource manager with 29 years of consulting and research experience who has successfully navigated complex environmental and water quality compliance issues in consultative, research and project management engagements. He has specialized, multistate experience characterizing and quantifying runoff impact and discharges on freshwater, brackish, and saline environments and demonstrated a record of developing innovating hydraulic, hydrologic, hydrodynamic and water quality models to enhance clarity of water management issues.

#### **PROJECT EXPERIENCE**

#### Johnson County TMDL Planning; Kansas City, Kansas; 2022-2023

Water Quality Lead - Black & Veatch. Reviewed past water quality analyses and directed additional water quality spatial/temporal analysis to identify potential TMDL compliance trends and areas of significant pollutant loading concern. Developed a range of follow up studies for client consideration to improve identification of pollutant sources and impacts of management approaches.

### **Central Arizona Project Water Quality Modeling; Phoenix, Arizona;** 2022-2023

Technical Lead and Head Water Quality Modeler - Black & Veatch. Led the CEQUAL-W2 water quality modeling of the 336-mile canal and Lake Pleasant. The Canal modeling simulated nutrients, dissolved oxygen, attached and floating algae as well as other conservative constituents of concern. The Lake model simulated temperature with the infrastructure developed for additional follow-on water quality modeling. Client staff were trained on model use and analysis of results using a customized model interface under client defined shortage and introduced water conditions.

### **Charlotte Water Source Water Protection Planning; Charlotte,** North Carolina; 2022-2023

Source Water Planning Lead - Black & Veatch. Led the analysis of the potential sources of pollutants of concern in the zone of concern upstream of the Charlotte Water drinking water intakes. Coordinated the analysis of regional regulations which impact receiving water quality. Directed the development of an ArcGIS dashboard and app for client use in identifying pollutants sources and updating the developed database. Conducted stakeholder meetings for input on source water protection concerns in the plan development and final plan. Identified potential funding sources and entities in the watershed with shared water quality concerns for potential teaming.

### Tampa Bay Water Bypass Canal Water Source Water Protection Planning; Tampa Bay, Florida; 2022-2023

Source Water Planning Lead - Black & Veatch. Worked as a subconsultant to highlight past water quality studies in the Tampa Bypass Canal Watershed. Coordinated with other regional consultants to develop a consistent water

**SENIOR WATER QUALITY ENGINEER** 

#### **EXPERTISE:**

**Environmental Compliance**; Eutrophication; Hydraulic modeling; Hydrodynamic modeling; Hydrology; Modeling; Project management; Sampling; Stormwater; Stormwater water quality; Water quality; Water quality management; Water quality modeling; Water resource management; Watershed management

#### **EDUCATION**

Master of Science, Oceanography, Physical Oceanography, Louisiana State University, 1995 Bachelor of Science, Civil Engineering, Environmental Engineering, Purdue University, Bachelor of Arts, Pre-Engineering, DePauw University, 1993 PROFESSIONAL REGISTRATION License, Andrew Ackerman, Civil, #0051762, Colorado, 2016 **TOTAL YEARS OF EXPERIENCE** 

**BLACK & VEATCH YEARS OF EXPERIENCE** 

**OFFICE LOCATION** Denver, Colorado

quality improvement planning approach. Identified hazards within the watershed, changes in land use and permitted dischargers and the associated water quality trends. Developed a list of sampling recommendations which would enhance the water quality dynamics understanding. Identified opportunities for improving water quality in the watershed through changing hydrologic operations, additional studies and potential teaming for water quality controls.

### Hampton Borrow Pit Storage and Inundation Modeling; Lakeland, Florida; 2020-2022

Stormwater Lead Modeler - Black & Veatch. Developed a paired PCSWMM and 1D/2D HEC-RAS model of runoff into an existing large detention basin, the impact of a new overflow structure to meet revised state freeboard requirements and the inundation impacts downstream of the overflow basin on marsh water levels.

### City of Clearwater; Clearwater Marshall Street WRF THMs Mixing Zone Evaluation; Clearwater, Florida; 2022-2023

Mixing Zone Modeler - Black & Veatch. Reviewed sampling results and the dilution of the WRF discharge in a small tidal creek. Developed a CEQUAL model to evaluate the range of potential mixing zone conditions. Used that information to propose a modification in effluent THM concentrations to the FDEP.

### **Zeeland Wastewater Treatment Plant Permit Limit Impact Evaluation; Zeeland, Michigan; 2022**

Surface Water Quality Lead - Black & Veatch. Reviewed historic selenium and temperature data for potential discharge concentration modifications. Provided recommendations on potential permit limits and discussions with state agencies. Facilitated discussions between client and state agencies to understand background on thermal discharge requirements and potential site-specific standards.

### Catawba Wateree Watershed Management Group; WATER QUALITY PHASE III Data Needs Assessment; North Carolina; 2019-2021

**Technical Lead - Black & Veatch.** Helped lead the technical advisory committee on the next phase of water quality data analysis for the Basin. Led the development of a basin-wide questionnaire on water quality data needs and spearheaded the development of a Power BI data platform. Summarized the results of two large stakeholder meetings to identify water quality data shortcomings for better water quality management.

### **Dusty L. Miller, ENV SP**

Dusty L. Miller is an Environmental Scientist and Regulatory Specialist within Black & Veatch's Environmental business unit. Ms. Miller has a strong interest in environmental sustainability and prevention and minimization of project impacts on the environment and wildlife. She has been a credentialed Envision Sustainability Professional (ENV SP) in association with the Institute for Sustainable Infrastructure (ISI) Envision sustainable infrastructure rating system since early 2014 and is a member of Black & Veatch's Sustainability Catalyst group. She has over 18 years of environmental experience working on a wide variety of projects, particularly site selection and wind and solar projects, and is responsible for identifying and obtaining the permits and licenses required for the construction and operation of facilities of all types. She evaluates environmental resources that should be considered in the siting of energy generating facilities and prepares environmental reports to comply with the National Environmental Policy Act (NEPA) and comparable state statutes such as the California Environmental Quality Act (CEQA).

#### PROJECT EXPERIENCE

# Valley Water; Anderson Dam Removal - Environmental Justice Evaluation; California, United States; 2023

**Environmental Lead - Black & Veatch.** Led the review and evaluation of environmental justice for a large dam removal project near a heavily populated urban area in California. Worked with the client, a regional water authority, to ensure that the environmental justice evaluation included all methodology requirements from FERC and the client. Coordinated with third parties working on other EIR sections to ensure consistency of information for the final EIR document submittal.

# Confidential Client; Project Atlantis; Tennessee, United States; 2018

Environmental Scientist - Black & Veatch. Coordinated with multiple engineering disciplines with project scope and design still in progress to determine regulatory interpretations and permitting requirements for a proposed brownfield gas-based protein feed plant. Contacted multiple state and local agencies to pinpoint likely permit requirements specific to the project and associated activities (especially NPDES wastewater discharge and other water-related requirements from state and local authorities), which continued to change throughout the project timeframe. Provided information updates to others on the Black & Veatch team to help ensure that the team members all had current information. Project was suspended by the client in late 2018.

# Newberry County Water & Sewer Authority; EA for FERC Request for Authorization for Water Withdrawal from the Saluda Hydroelectric Project; Newberry County, South Carolina, United States; 2016

Environmental Scientist - Black & Veatch. In response to a FERC request, wrote an Environmental Assessment (EA) to evaluate environmental impacts to specific resources in support of Newberry County's application to withdraw an increased amount of water from the FERC-regulated Lake Murray upstream of Saluda Dam. Resources addressed included land use; surface water quality, use, and interbasin transfer; wetlands; fish and wildlife;

# ENVIRONMENTAL SCIENTIST

#### **EXPERTISE:**

Environmental Compliance and Permitting; Environmental Impact Assessment; Environmental Justice; Environmental Regulatory Reviews; Equator Principles; Institute for Sustainable Infrastructure (ISI) Envision; NEPA Compliance; Site Selection; Sustainability; Due Diligence

#### **EDUCATION**

Bachelor of Science, Environmental Studies, University of Kansas, 1997, United States

Associate of Arts, General Studies, Johnson County Community College, 1995. United States

#### PROFESSIONAL REGISTRATION

Envision SP - Envision Sustainability Professional, Environmental, Multiple, United States

### TOTAL YEARS OF EXPERIENCE

## BLACK & VEATCH YEARS OF EXPERIENCE

25

#### **LANGUAGE CAPABILITIES**

English Spanish

#### **OFFICE LOCATION**

Overland Park, Kansas, USA: United States

special status species; environmentally sensitive areas; recreation; cultural resources, and scenic/aesthetic resources.

# PacifiCorp; Swift and Merwin Dam Fish Collection and Transport Facilities; Washington, United States; 2009-2010

Environmental Scientist / Regulatory Specialist - Black & Veatch. Researched the project areas for these dam improvements along the Lewis River and completed preliminary environmental portions of Joint Aquatic Resources Permit Applications and Washington State Environmental Policy Act checklists for both projects in mid-2009. In 2010, updated previous applications and determined requirements for local permits for the projects. Compiled information to support permit applications, which included summarizing Washington Department of Ecology guidance to assist the client in determining the ordinary high water mark of the Lewis River in the field.

# Confidential Client; Hydrogen Hub - NEPA and Permitting Advisory Services; United States; 2023

Environmental Lead - Black & Veatch. Led the review and environmental evaluation of a multi-part, multi-state proposed hydrogen hub soliciting funding from the Department of Energy (DOE). Based on applicant information provided, completed DOE application documentation drafts including evaluation of baseline environmental conditions, environmental impacts, permits required, Justice40 considerations, and environmental overview of the proposed project for this preliminary DOE funding application.

# Salisbury Rowan Utilities; Yadkin River Raw Water Intake Relocation - Environmental Assessment and Permitting; Salisbury, North Carolina, United States; 2021-2023

Environmental Lead - Black & Veatch. Black & Veatch's environmental team worked with our engineers and the client to write the Environmental Assessment (EA) for this FEMA-funded project. This work included preparation of informal consultation solicitations for agency input, field work including wetland delineation, protected species, tree identification and cultural resources surveys, and preparation of the EA. Additional work will also include Section 404 and Section 10 permitting for wetland impacts and the new intake installation through the U.S. Army Corps of Engineers.

# Metropolitan Council; Fourth Incinerator Addition Environmental Justice Advising; Minnesota, United States; 2022

Environmental Scientist - Black & Veatch. Provided an overview environmental justice evaluation of the area where the Met Council plans to install a fourth waste incinerator at an existing incineration facility that serves the Twin Cities area. Provided advice and participated in discussions with members of the Met Council to ensure that environmental justice aspects of the project were thoroughly considered.

# Confidential Client; SMR Feasibility Study - Environmental Reviews; Michigan, United States; 2022

**Environmental Scientist/Technical Lead - Black & Veatch.** Led the environmental review of one potential site location provided as a possibility for locating SMRs for a large Midwestern utility. Wrote and oversaw the

writing of feasibility study document sections, including site area, land use, topography, environmentally sensitive areas; terrestrial habitat and wildlife; aguatic habitat and wildlife; wetlands; threatened and endangered species; water resources; socioeconomics; historic and archaeological sites; and environmental justice. Coordinated with the client to review approaches to each of these subject areas and to incorporate their inputs. Served as overall reviewer of the feasibility study document.

### Confidential Client; SMR Feasibility Study - Environmental Reviews; Virginia, United States; 2022

Environmental Scientist/Technical Lead - Black & Veatch. Led the environmental review of five potential site locations (existing power plant properties and one reclaimed coal extraction site) provided as possibilities for locating SMRs for a large Eastern utility. Participated in site visits to the locations to make environmental observations. Wrote and oversaw the writing of feasibility study document sections, including site area, land use, topography, environmentally sensitive areas; terrestrial habitat and wildlife; aguatic habitat and wildlife; wetlands; threatened and endangered species; water resources; socioeconomics; and historic and archaeological sites; and coordinated with the client to review approaches to each of these subject areas and to incorporate their environmental justice and other inputs. Served as overall reviewer of the feasibility study document.

### USTDA; Bac Lieu Transmission Line Feasibility Study (ESIA, Regulatory Review); Bac Lieu, Viet Nam; 2022

Environmental Scientist/Technical Lead - Black & Veatch. Led the environmental effort for this transmission line project in Vietnam, which was proposed as a way to connect renewable generation sites and an LNG project on and near the coastal area of Bac Lieu province to substations further inland so that electric grid capacity in the area would be improved. Oversaw the creation of the regulatory review document, which explains the Vietnam regulations that would be applicable to the project activities, and authored portions of and oversaw the Environmental and Social Impact Statement, which describes existing conditions, the project, potential project impacts during construction, operation, and decommissioning of the project, and mitigation measures that may be implemented to avoid or minimize expected impacts. Participated in calls with the local subcontractor in Vietnam and the greater project team throughout the project.

### **Confidential Client; Equator Principles Advising; United States; 2022**

Environmental Scientist/Technical Lead - Black & Veatch. Prepared a memo at the request of this power generation project developer client advising on the best potential ways to ensure that their projects can be found in compliance with all of the Equator Principles (including IFC Performance Standards at a high level) by proactively performing environmental and social reviews and ensuring that programs and plans are in place for each project that include documentation of the information needed to assess Equator Principles compliance and find projects in compliance from the perspective of an independent reviewer. Also included general information about the gaps between what is required in certain states and particular countries by their environmental regulations compared to requirements for full compliance with the Equator Principles. Explanatory information was also included about the concept of Free, Prior, and Informed Consent (FPIC)

### EXEMPT FROM PUBLIC RECORDS F.S. 119.071(3)(a)(1) AND F.S. 119.071(3)(b)(1)

and the process and documentation that would be needed in the event that any of the client's projects may involve impacts to indigenous peoples.

### **Eric Gates**

Eric Gates is a highly skilled Project Manager in Black & Veatch's Government and Environmental business line with over 20 years of experience in managing environmental programs for large manufacturing facilities in the Construction, Mining, Chemical and Power industries. Eric's expertise lies in compliance management related to Air, Water and Waste regulations, with a strong focus on sustainability development, Permitting compliance and reporting. He has managed environmental compliance programs covering investigation, characterization, risk assessment, design audits, pollution prevention, and waste management of solid and hazardous wastes.

#### **PROJECT EXPERIENCE**

# **Environmental Due Diligence; Multiple Clients; 2022-In-Progress Project Manager - Black & Veatch.**

Serving as the Subject Matter Expert (SME) for the Phase I ESA program leading multiple Phase I Environmental Site Assessments (ESAs) for multiple clients located across the United States & Canada. Assessments include desktop reviews of site conditions and history, site visits, interviews, and preparation of technical documents to identify recognized environmental concerns. Assessments have included gas stations, wind farms, power plants, bulk storage facilities, parking garages/lots, and vacant fields for areas including Ontario CA, California, Florida, Kansas, Michigan, Maine, Massachusetts, Missouri, Idaho, Pennsylvania, Texas, Virginia and more.

# Strata Green Energy; Permit Matrix Development; United States; 2023-In-Progress

**Project Manager - Black & Veatch.** PM - Developed permit matrix for 6 sites in multiple states for proposed hydrogen plants. This matrix assists in the strategics path of expansion of growth as well identifying all compliance needs for each site.

# Georgia Pacific; Emissions Reporting Software Development; United States; 2023-In-Progress

**Project Manager - Black & Veatch**. Assisted client management and mills with software developers to create a reporting network for all facilities to upload and report all regulatory requirements with dashboard trends for compliance awareness and goals.

# Siemens AG; HYDROGEN: Siemens Aldbrough Phase 2B FEED; England, United Kingdom; 2023-In-Progress

**Environmental Lead - Black & Veatch.** Ongoing Development of Environmental Management and plan and Systems for new Hydrogen Storage facility. Also providing permit support to the facilities environmental department.

### PowerSouth; CCR Pond Closure; Alabama, United States; 2022-In-Progress

**Project Manager - Black & Veatch.** Led the design of CCR pond closure, design and post-closure activities. Responsible for assisting our client with state and federal reporting, compliance and negotiations related to the

#### **PROJECT MANAGER**

#### **EXPERTISE**:

Coal Combustion Residuals/Byproduct(CCR/CCB) Pond Closures (VA, AL); Environmental Compliance Management; GHG; Groundwater; Landfill; Mine Reclamation; Permitting / Due Diligence Phase I ESAs; Sustainability; TRI; Water Monitoring; Mine (coal) Management (Surface / Underground)

#### **EDUCATION**

Bachelor of Engineering, Bachelor of Science in Civil Engineering; Associates of Mining Engineering, Bluefield State College, 2004, United States

### TOTAL YEARS OF EXPERIENCE

21

#### PROFESSIONAL ASSOCIATIONS

Virginia Manufacturers Association -Member / Water and Air subcommittees American Society of Civil Engineers -Member

### OFFICE LOCATION

Bluefield, Virginia, USA

project. Additionally, oversaw all groundwater monitoring activities and prepare groundwater reports for submission to ADEM and EPA.

### Arizona State University: DOE DAC Hubs Funding Support: Arizona. **United States: 2022**

Environmental Lead - Black & Veatch. Led a team of environmental professionals in completing the necessary application information for Environmental Health and safety Risks analysis associated with the regional direct air capture hubs. This grant was successfully awarded in August of 2023.

## Sustainability Program Development; Virginia, United States; 2019-

Compliance Manger - Celanese Acetate. Developed site sustainability metrics program for facility and assist in corporate metric tracking software for reporting. This program included training key production engineers how to monitor and report metrics to the site compliance team.

### Coal Ash Pond and Landfill Closures with solar design; Narrows, Virginia, United States; 2015-2020

Closure of Coal ash Pond A - Celanese Acetate. Project management of a successful closure of the first coal ash pond in Virginia under the Coal Combustion Byproduct (CCB) rule with added permitting as a high hazard dam permit under the Department of Conservation and Recreation (DCR) as well as Virginia solid waste landfill under the Virginia Department of Environmental Quality (VADEQ)

Closure of Ash Landfill / Solar post closure Design- Celanese Acetate. Project management of a successful landfill closure with the Virginia Department of Environmental Quality (VADEQ) with post closure design for brownfield solar expansion to supplement power to the natural gas power facility on site.

### Landfill Leachate Pumping Station; Virginia, United States; 2016-2017

Environmental PM - Celanese Acetate. Managed consultant design, sampling, monitoring and state negotiations to construct a pumping station that can filter solids prior to entering the wastewater treatment leachate system. This station also captured a source of ammonia rich water to be treated before discharging to the environment.

#### Coal Stockpile Upgrade; Virginia, United States; 2012-2013

Mine Engineer - Massey Energy. Design, permit and budget the addition of a new raw and clean coal stockpile at the Knox Creek Coal Corporations' Preparation Plant. Role also included managing the contractor safety and environmental compliance.

### Jhon Arbelaez-Novak

Jhon Arbelaez-Novak is an Environmental Analyst and Regulatory Specialist within Black & Veatch's Environmental & Land Services unit. Jhon has a strong interest in environmental sustainability, climate adaption and resilience, renewable energies, policy analysis, and environmental justice. He has 10 years of experience working on a wide variety of projects among many industries, including oil & gas, transportation, government, groundwater remediation, and coastal zone permitting. Jhon has worked with rural and BIPOC communities, and dealt with a variety of stakeholders. He has prepared and published environmental reports to comply with the National Environmental Policy Act (NEPA) and the California Environmental Quality Act (CEQA), ranging from categorial exclusions/exemptions to Environmental Impact Reports/Environmental Impact Statements (EIR/EIS).

#### **PROJECT EXPERIENCE**

### JEA; Gas Fired Combined Cycle Power Plant; Jacksonville, Florida, **United States**; 2023-In-Progress

Lead Regulatory Specialist - Black & Veatch. - Coordinate and co-author Site Certification Application.

- Coordinate with regulatory agencies, including the Florida Department of Environmental Protection, and other federal, State, and local agencies.

### DG Fuels, LLC; Sustainable Aviation Fuel (SAF) Facility; Louisiana, **United States; 2023-In-Progress**

**Lead NEPA Specialist - Black & Veatch.** - Lead NEPA clearance process.

- Coordinate and author NEPA document, in conjunction with the US Department of Energy.
- Coordinate NEPA with regulatory agencies.

### San Diego County Water Authority; San Vicente Energy Storage Facility; California, United States; 2023-In-Progress

CEQA/NEPA Consultant - Black & Veatch. - Ensure project compliance with CEQA/NEPA requirements.

- Provide assistance and information for permit acquisition.

### Mekong Clean Energy Interconnection Company, Ltd.; Bac Lieu, Vietnam Environmental and Social Impact Assessment; Bac Lieu, Viet Nam; 2022-In-Progress

Environmental Specialist - Black & Veatch. -Co-author Environmental and Social Impact Assessment.

### **Coachella Valley Water District; WRP 7 Tertiary Treatment** Improvements and MP 113.2 Pump Station Rehabilitation Project; California, United States; 2022-In-Progress

Lead CEQA Specialist - Black & Veatch. - Lead CEQA clearance process.

- Draft CEQA documents.
- Coordinate CEQA with regulatory agencies.

Dominion Energy; SMR Alternative Studies; United States; 2022-In-**Progress** 

### **ENVIRONMENTAL PLANNING ANALYST**

#### **EXPERTISE:**

**Environmental Compliance**; Environmental Justice; NEPA/CEQA; Regulatory Permitting; Stakeholder **Engagement** 

#### **EDUCATION**

Master of Arts, International Environmental Policy, Middlebury Institute of International Studies, 2013, United States Bachelor of Arts, Environmental Studies, Florida International University, 2005, United States **TOTAL YEARS OF EXPERIENCE** 12

#### **BLACK & VEATCH YEARS OF EXPERIENCE**

1.5

#### **LANGUAGE CAPABILITIES**

English Spanish

#### **OFFICE LOCATION**

Walnut Creek, California, USA: **United States** 

Environmental Specialist - Black & Veatch. - Analyze environmental impacts for the feasibility of placing Small Modular Reactor units throughout various sites in Virginia and West Virginia.

### Southern Nevada Water Authority; Horizon Lateral; Nevada, **United States**; 2022-In-Progress

Lead NEPA/Regulatory Specialist - Black & Veatch. - Manage all environmental tasks for the project.

- Oversee development of NEPA documents.
- Manage environmental subcontractors.
- Coordinate environmental. permitting and ROW access with various agencies, including BLM and BOR.

### **California Hydrogen Business Council; H2 Station Permitting;** California, United States; 2022-In-Progress

**Subcommittee Member - Black & Veatch.** Assist in developing a hydrogen station permitting handbook handbook that provides essential information for improving the permitting process for hydrogen fueling stations in California.

### EQT; Sub-Zero; United States; 2022-In-Progress

Regulatory Specialist - Black & Veatch. Develop environmental permit matrix, coordinate environmental permitting, NEPA requirements, and analyze environmental impacts for a multi-state LNG pipeline. Coordinate with multiple federal, state, regional, and local agencies.

### Northern California Power Authority; CEQA Draft EIR Public Comments; Lodi, California, United States; 2023

**Lead CEQA Specialist - Black & Veatch.** - Coordinate and author public comments for a CEQA Draft EIR.

### **Programmatic Sitewide Environmental Impact Statement for Continued Operation at the Lawrence Livermore National** Laboratory; Livermore, California, United States; 2019-2021

Environmental Planning Analyst - Lawrence Livermore National Laboratory. Coordinated data collection for all Program Area Directorates regarding upcoming projects up to the year 2035. Served as primary author and editor for various subjects analyzed in the EIS.

Supplemental Analysis (SA) of the Final Site-wide Environmental **Impact Statement for Decontamination and Decommissioning** (D&D) Projects; Livermore, California, United States; 2018-2019

Environmental Planning Analyst - Lawrence Livermore National Laboratory. Authored for the 2019 NEPA/CEQA SA for D&D projects, which analyzed demolition and disposal of hazardous and radioactive waste, as well as potential impacts from transportation and storage of such materials.

State Route 1 Lagunitas Creek Bridge Project"; Oakland, California, **United States; 2017-2018** 

Coastal Program Analyst - California Department of Transportation. Served as reviewer for publication of "State Route 1 Lagunitas Creek Bridge Project" Final NEPA/CEQA EIS/EIR.

Republic of Ghana Forestry Commission; International Environmental Exchange Program; Accra, Greater Accra, Ghana; 2011

**Environmental Fellow - U.S. State Department.** In coordination with the Republic of Ghana Forestry Commission, developed sustainable solutions to deal with environmental degradation, management of forests, and natural habitats.

## **Appendix B.** Guidance to Reviewers

BLACK & VEATCH B-1

The SFWMD in conjunction with Black & Veatch realizes that expert reviews may sometimes include inappropriate, or out of scope comments. To prevent any potential out of scope comments or problems with this review, the SFWMD respectfully requests that the project's review be conducted in accordance with U.S. Army Corps of Engineers EC 1165-2-217, and specifically with the following:

- Focus on the technical aspects of the project and specifically the Charge Questions.
- Do not make comments with regard to:
  - USACE's or SFWMD's policies or changes in policies
  - Grammatical errors that do not affect the technical aspect of the document being reviewed. Clarification: If the error will result in an inappropriate design (for instance the text says "up to X inches of material" instead of "at least X inches of material") then it is an appropriate comment. However, if it is a typo, spelling error, etc., it should not be commented on.
  - Organization of the document, headings, subheadings, etc.
- Please review your comments prior to submittal to ensure that you are providing a rationale behind what you are stating in your comment.
- Use active voice and do not ask open ended questions unless needed.
- Comments should be clear, concise and reference specific document locations.
- Background information should be separated for the comment and should follow the specific comment.
- Should a reviewer have a lesson learned or something they want USACE to consider, start the entry with "Consider."
- If you ask a question, please provide a rationale for why you ask it.
- If you feel that a comment should be discussed at the comment review conference or on a conference call please identify it in your transmission of the comments to the Black & Veatch PM. If you state that you want to discuss this at the comment review conference or on the conference call or the Black & Veatch PM can leave the comment open so that it becomes flagged.
- All comments should be recorded in a professional tone. For example, often times comments are made directive in nature (e.g., "Change this to that"). What is more appropriate is to say "Recommend a change from this to that....". The reason for this suggestion is to reinforce a focus on the technical elements of the project instead of the personnel involved.
- If you either have duplicate comments of your own or see that there are duplicate comments by another expert reviewer please do not consolidate comments. Duplicate comments may reinforce a particular design element to focus upon and will help facilitate the consolidation of comments into team consensus by the Black & Veatch PM. The Black & Veatch PM will make note that more than one reviewer made a particular comment when entering the "team" comment into the comment matrix. The Black & Veatch PM will attempt to resolve any contradictory comments with reviewers; if no resolution is reached the contradiction will stand. Duplicate comments will be consolidated by the Black & Veatch project manager prior to their placement into the comment matrix for review by SFWMD as outlined in the Task 4 of the SOW.

B-2 B-2

## **Appendix C.** Table of Comments/Resolutions

BLACK & VEATCH C-1

	× × ×	The control of the co	The control of the co	The control of the co	The control of the co	the few rood protected data and a control an	the ferrord protected data address of the control protected data address data addr	effective of protecting disabilities and an effective of the season of t	referenced processed data addressed and addr	effective of protective disability of the protection of the protec	deferenced protectored, data additionable and the protector of the deferenced and additionable and the protector of the prote	effective description of the second s	effective and processor of an additional processor of an additional processor of an additional processor of a processor of the control processor o	effective description of the second s
comment. Concur	70.00	0 0 0 0 0 0 0 0 0 0 0 0 0 0 0 0 0 0 0 0	Congress of the control of the contr	Const.  Const.  Recorded The consent connection would not interest to a size of the connection of the	Cooper  Regions Book The connect conmend on a latest the deposit before a connect conmend on a latest the deposit of the connect conmend on a latest the deposit of the connect conmend on the connect connect of confected dates on the connect of connected and connected on the connected of the con	Cooper  Report Model The contract root mend for the contract for the contr	Cooper    Cooper   Co	Cooper Repose local The connection ment for ment for the connection ment for m	Cooper    Cooper   Co	Cocor  Report Model The connection mental road  Report Model The Cocor	CODOS  Response Noted The Comment recommend to So of the Comment from the Codo of the Codo	Cooper    Cooper   Co	Cocors  Report bed I for connection mend not be connection for the connection mend of the c	Cooper    Cooper   Co
Sections A.10.3 6 and A.10.3.7 have been resized to address this oo	Section A.10 Aha been resided to address this comment.	Section A. 10 d. has been recised to address this comment. Section A. 11 d. has been updated to address this comment. "Distinct" and "Theory" are defined by the included depths above in Table 2 (pervison 5 man).	Secretor A. 1.1 if has been replied of to address this comment,  Secretor A. 1.1 if has been replied of to address this comment,  Secretor A. 1.1 if has been replied of to address this comment  The secret and address to the secret of the secretor	Section A 11 if this been replied to address this comment interior is a solution of a 11 if this been replied to address this comment of section A 11 if this been updated to address this comment of the section of the	Section A. 13 d'an been resided to paléere this comment.  Section A. 13 d'an been reside for paléere this comment.  Section A. 13 d'an been reside for paléere this comment.  Section A. 13 d'an been reside for paléere this comment.  Section A. 13 d'an been reside for by the installed despite drown in Table 2.  Section A. 13 d'an been reside for the installed despite drown in Table 2.  Section A. 13 d'an been reside for the installed despite drown in Table 2.  Section A. 13 d'an been reside for the installed despite drown in Table 2.  Section A. 13 d'an been reside for the installed despite drown in Table 2.  Section A. 13 d'an been reside for the installed despite drown in Table 2.  Section A. 13 d'an been reside for the installed despite drown in Table 3.  Section A. 13 d'an been reside for the installed despite drown in Table 2.  Section A. 13 d'an been reside for the installed despite drown in Table 3.  Section A. 13 d'an been reside for the installed despite drown in Table 3.  Section A. 13 d'an been reside for the installed despite drown in Table 3.  Section A. 13 d'an been reside for the installed despite drown in Table 3.  Section A. 13 d'an been reside for the installed despite drown in Table 3.  Section A. 13 d'an been resident despite drown in Table 3.  Section A. 13 d'an been resident despite drown in Table 3.  Section A. 13 d'an been resident despite drown in Table 3.  Section A. 13 d'an been resident despite drown in Table 3.  Section A. 13 d'an been resident despite drown in Table 3.  Section A. 13 d'an been resident despite despite drown in Table 3.  Section A. 13 d'an been resident despite drown in Table 3.  Section A. 13 d'an been despite drown in Table 3.  Section A. 13 d'an been despite drown in Table 3.  Section A. 13 d'an been despite drown in Table 3.  Section A. 13 d'an been despite drown in Table 3.  Section A. 13 d'an d'an d'an d'an d'an d'an d'an d'an	Section A. It is the letter special to address the comment.  Publicar and 1 being laver defined by the installed depth shown in Table 2 provision in Research and provision and the provision of the Research and provision an	Spicron A. M. It is the been related to address the comment.  "Deficie A. M. It is the been related to address the comment.  "Deficie A. M. It is the been related to address the comment.  "The first a sportiod in logarities Will.  The man data is provided in logarities Will also describe the man data in the logarities of the man described in the man described in the man described will be a considered with the strong posterior described in the logarities will be the man described with the man described will be the man approximate of the provided vision represents in the logarities of the properties of the provided vision represents with the man data to the behavior condition of the provided vision represents with the man described of the provided vision and the provided vision and the provided of the provided vision and the provided vision and the provided vision of the provided vision and the provided vision of the provided visi	Section A. 1.1 4 has been repaid to address this comment privation of 1.1 4 has been repaid to address this comment privation of 1.1 4 has been repaid and the installed disprise drown in the comment and a second of Appendix or the comment and a second of Appendix or the comment and a second of Appendix or the comment and the comment and the posted to a second or the the comment and the comment a	Section A. 1.1 if this been reduct to address this comment  "Section A. 1.1 if this been updated to address this comment  "Section A. 1.1 if this been updated to address this comment  "The comment of the address that the section of the control of address the comment  "The comment of the address that the section of the control of address the	Secretor A. 1.0 in the leave updated to address this comment.  Where the second of the second of the second of the second of address the comment.  Where the second of the second of the second of the second of address the second of second of the second of the second of second of second of the second of secon	Secretor A. 1.1 if has been reported to address this comment  by the comment of t	Secretor A. 1.1 d. has been regarded to juddens the comment  Secretor A. 1.1 d. has been regarded to judens the comment  Francisco and the secretary of the sec	Section A. List Als Nees regard to address this comment.  Where the comment of th	percon A. M. At a la benn resided to address the comment  between A. L. At a lab benn resided to address the comment  between A. L. At a lab benn resided to address the comment  between the A. B. At a lab benn resided to address the comment  between the A. B. At a lab benn resided to a constraint to the act and a lab observed to a constraint to the act and a lab observed to a constraint to the act and a lab observed to a constraint to the act and a lab observed to a constraint to the act and a lab observed to a constraint to the act a lab observed to a constraint to the act and a lab observed to a constraint to the act a lab observed to a constraint to the act and a lab observed to a constraint to the act a lab observed to a constraint to the act a lab observed to a constraint to the act a lab observed to a constraint to the act a lab observed to a constraint to the act a lab observed to a constraint to the act and a lab observed to a constraint to the act and a lab observed to a constraint to the act and a lab observed to a constraint to the act and a lab observed to a constraint to the act and a lab observed to a constraint to the act and a lab observed to a constraint to the act and a lab observed to a constraint to the act and a lab observed to a constraint to the act and a lab observed to a constraint to the act and a lab observed to a constraint to the act and a lab observed to a constraint to
or find theel factors Consider removing shauture importance of delign standards. Factors if not applicable.  Standards and applicable of the standards of the s	na SS ten	nisken early of the professed design criteria. Selece early in PTD. Selece early in PTD.	real way were details in PED (1990) was details in PED (1990).	real force with a first of the	rail from an electric in 170.  John man electric in 170.  John man electric in 170.  John man electric in 170.	real and with the control of the con	roll from the delate in PLD.  Sold more details in PLD.  Sold more details in PLD.  Sold more details in PLD.  Sold vot.	rolle more details in PD.  Sode were details in PD.	roll from the delate in PED.  Sold more details in PED.  Sold more details in PED.  Sold reter.  Sold reter.	rolle more details in PD.  Sode more details in PD.	code more details in PED.  Solds recon details in PED.	codes nove activit on PED.  Sodes nove decisis in PED.  Sode nove decisis in PED.	codes more details in PED.  Solds more details in PED.	Sides more details in PED.
low	****	1001	tow	1004	83 83 83	80 80 80	80 80 80 80 80 80	81 81 81 83 83	80 80 80 80 80 80 80 80 80	80 80 80 80 80 80 80 80 80 80 80 80 80 8	80 80 80 80 80 80 80 80	50 50 50 50 50 50 50 50 50 50	80 80 80 80 80 80 80 80 80 80	80 80 80 80 80 80 80 80 80 80 80 80 80 8
Record interfaces of control and control and and control and contr	Control of the state of the sta	n coordination with all by Lease or power! To tried to the coordinate of the coordin	n coordination with utility ( real to green! by redications with utility ( real to green! by redications of Appendix A. Aveitr. 9.1, 1886; 2A. Shakes and deep zone of Appendix A. Aveitr. 9.1, 1886; 2A. Shakes and deep zone of Appendix A. Aveitr. 9.1, Permitted in Properties of Prop	Appendix A, ANNEX B, 1, Table 1A, Shallow and de Prevell not discound in the report Appendix A, ANNEX B, 1, Table 1A, Shallow and de Producti.  Appendix A, ANNEX B, 1, Table 1A, Shallow and de Manches and the second in the report Appendix A, ANNEX B, 1, Table 1A, Shallow and de Tribaci les is were per de-cound in the report Appendix A, ANNEX B, 1, Table 1A, Shallow and de Tribaci les is were per de-cound in the report Appendix A, Table 1A, Shallow and de Tribaci les is were per de-cound in the report Tribaci les is were per de-cound in the report Tribaci les is the second in the report Tribaci les is the report of the	Append A. ANNET B. I. Table 2A. Shake and deep gove of a feet not decepted and a feet of consideration and	Appendix A. AMRXT B. 1. Table 3A, Shullow and do go and a state of the	Appendix A, AMRIX B. 1, table 3A, Shallow and deep rows of a free from the state of	Appendix A, ANRTS B. 1, Table 7A, Shibles and deep provided to the region of the region of the provided to the region of the	Appendix A, AMRIX B. 1, Table DA, Stution and dis Appendix A, AMRIX B. 1, Table DA, Stution and dis 20 metric parts of discussed in the apport. The add the six were not obligated the six stores of the control of the six six of the control of an apport. The add the six were not obligated by the six of th	Appendix A, ANEIC B. Libble 3A, Shallow and deep pave of the second of department in the second of the second of The second A, ANEIC B. Libble 3A, Shallow and deep pave of The second of the second of the second of the second of The second of the second of the second of the second of The second of the second of the second of the second of The second of the second of the second of the second of The second of the second of the second of the second of The second of the second of the second of the second of The second of the second of the second of the second of second of the second of the second of the second of second of the second of th	Appendix A, ANRIX B. 1, Table 13, Studios and did did from the studios of the stu	Appendix A, ANNIX B. 1, Table DA, Stution and dis Appendix A, ANNIX B. 1, Table DA, Stution and dis 20 metric pairs of discussed in the apport. The add the six were not discussed on the apport. The add the six were not discussed on the apport. The add the six were not discussed on any land in the apport. The add the six were not discussed on any land in the apport. The add the six were not discussed on any land in the apport. The add the six were not discussed on any land in the apport. The add the six were not discussed to the add the add the add the add the apport on the add the a	Appendix A, AWRIX B, 1, 18th 2A, Station and deep powe of a remaining of the control of the cont	Appendix A, AMEE, B. J. Dee B. A. Shallow and deep zone of the properties of the properties of the properties of the properties of the properties of the properties of the properties of the properties of the pro
03448 A 103 Struturii 0448 A 105 Struturii	A11 Construction	14 XI	IX B.1 Georgeonical	(R 8.1) (GEOCHWOOL) (R 8.1) (GEOCHWOOL) (R 8.1) (A 8.1) (GEOCHWOOL)			17 8-1 Geordenical Control of Con	1	7 P P P P P P P P P P P P P P P P P P P			48 48 52	7 F F F F F F F F F F F F F F F F F F F	
TECT & Vasion Appendix A. A. D. Technology A. A. A. D. Appendix A. A. D. A.	Contract of the contract of	NAW Y 9900000 GPD 78 YOUR STATE OF THE PROPERTY OF THE PROPERT	INSE & VORDO ACQUISITATION OF THE STATE OF T	Bits & Voter Appropries A. ARMT	THE B.YORD ASSESSED ASSESSED TO THE STREET OF THE STREET ASSESSED TO	BISK & VVRD APPORTS AND BISK & VVRD APPORTS AND APPORT	1812   8 Vote   Jopenston AND	BEC & VARIO SPECIAL, AND THE BEC & VARIO SPECIAL AND	100 00 00 00 00 00 00 00 00 00 00 00 00	1000 1000 1000 1000 1000 1000 1000 100	100000 17 1 1 1 1 1 1 1 1 1 1 1 1 1 1 1	100 100 100 100 100 100 100 100 100 100	100 100 100 100 100 100 100 100 100 100	1
Tood Schilline Sectional	And the second Annual Control of the second A	Maniferito Fortes Constitucións Anti-ficas	Members forms Operatories Members fram Generatories Members fram Generatories	900	000	000 000 000 000 000 000 000 000 000 00	900 900 900 900 900 900 900 900 900 900	000 000 000 000 000 000 000 000 000 00	600000 000000 000000 000000 000000 000000	(1900) (1	600000 0000000000000000000000000000000	600000 000000 000000 000000 000000 000000	\$2000 \$2000	500 000 000 000 000 000 000 000 000 000
2 Trodd	1001	4	4 2	4 8 9	UN U	104 UV UV	OF OF OF	104 UV					2 2 2 2 2 2 2 2 2 2	2 2 2 2 2 2 2 2 2 2 2 2 2 2 2 2 2 2 2 2

	Black & Veatch		Reviewer			\$	gnificance				
Commence	Reviewer Name	Area(s) of Experience		Report Section	Page # Discipline	Comment Comment Results show water pressures in	Concern Basis of Concern	Response Backcheck	Respo	onse2 Comm	nent Closed
18	Amr Ewais	Geotechnical	Black & Vestch	Appendix A, A.8.7.2	A.8-10/ (A.8-11 in revised version) Geotechnical	the embartement soils will dissipate within 24 hours of such an event" Recommend explaining whether the dissipation in water pressure is due to assigned boundary conditions or not?	Provides a better understanding of Low the analysis.	Text modified to datify that the dissipation mentioned was the modeled dawdown conditions.  Concur			×
19	AmrEwais	Geotechnical	Black & Veatch	Appendix A, A.8.7.2	Seotechnical	Table A.8-2, recommend checking the critical gradient equation, also the values are not correct based on the unit weight provided in Table A.8-1.	Low in	Otitois gradent equation was updated. Est gradents were estimated from the SEEPV models at the critical exit point in the parimeter canal. Table was reuked and updated accordingly.			*
20	Amr Ewais	Geotechnical	Black & Vestch	Appendix A, A.8.7.2	A.8-10/ (A.8- 11/12 in revised version) Geotechnical	Table A.8-3, Recommend explaining (1) and (2) in the foromore of the table as well as , add water level up/downstream	Low	It appears the review was performed on a older disht of the report Footnotes (1) and (2) were removed in the lasest draft.			×
п	Amr Ewais	Geotechnical	Black & Vestch	Appendix A, A8.7.2	(A.8.10 in revised version) Geotechnical	It is recommended to senove the added comment about boundary conditions	Personnent dalet bewards of the first the condition, it should not effect the central daled corectly. A debt of corectly and comparison between sading and comparison between sading and comparison between corect corectly saddless in PED. Low problematy in vestigated to condition of Corect and modify, saddless in PED.	For Educatio to work)  Different countain you distors were tested during development of the model with  Different countain you distors were tested during development of the model with  The property of the model with  Cocount may be considered during PRD.  Cocount may be considered during PRD.			×
æ	Amr Ewais	Geotec'n it al	Black & Veatch	Appendix A, A.8.7.2	(A.8.10 in revised (A.9.10 in version)	it is recommended to emore the added comment about est goldents, and restition the location at which the sell gradeest were estimated.	гом	Advoordingful that Veer are many factor that contribute to changes, and that after the value of the second of the contribute to contribute to change a contribute are extracted to deality yearing proceedings of the member processor. And full contribute to the second of the contribute of processors and full contribute to the second of the contribute and the contribute member discusses and the effort made to specification puglish the changes assumed as			×
23	AnrEwais	Geotechnical	Black & Veatch	Appendix A, A&&3	A.8-11/ (A.8-13 In revised version) Geotechnical	Table A.8-4, change FOS from 1.3 to 1.4 for Steady State Seepage with PMF/PMP Pool	row	Modified			×
24	Amr Ewals	Geotechnical	Black & Vestch	Appendix A, A8.8.3	A.8-12 / (A.8- 14/15 in revised version) Geotechnical	Table A.8.5 to A.8.7, the PARP pool were not included in the sentitivity analysis. Recommended either add in go explaining, with root bring investigated.	Clarity why the dentified condition is not addressed.	Propropor of the section of any of the control of t			×
25	AmrEwais	Georedinical	(5 kg/V g/K/kg/K	Appendix A. A.8.12	A.8-13 / (A.8-17 in revised version) Geotechnical	Recommend add statement that organic layers should be removed to prevent excessive settlement and internal erosion.	Accounting for the settlement of the organic layer does not exclude internal exis on not slope failure Low internal exis on not slope failure Low concerns	Added Statement for "emoval of orcanics"			×
26	AmrEwais	Geotechnical	Black & Veatch	Appendix A,	Geotec	Figure A8-7, Recommend changing the color of one of the boundary conditions.	The current format is undear.	Admonitedged. Color change to be considered for next set of analyses during PED phase of design.			*
27	be Santogatta	Electrical	Black & Veston	Appendix A	A.13-3 Electrical	Add sizing and location details to 4160V MCC similar to the 480V switchboard and panel.	Provide darification of design data, M	Concur. Added string and location to the 4,150V MCC to match switch gear and panel in figure 4.13-1. Used assumptions due to no building layous and electrical more data shees being provided yet due to this project design stage being a Concur lessibility aud report.			×
28	loe Santogatta	Electrical	Black & Vestch	Appendix A	A.13-6 Electrical	Add sizing and location details to 4160V MCC similar to the 480V switchboard and panel.	Low Proude darfliation of design data. Modify test.	Concur. Added sking and location to the MACS to match switch gear and panels in figure A.13.2. Deed assumptions due to no building layout and electrical motor data sheets being provided yet due to this project design stage being a feasibility study report.  Concur			*
29	Joe Santogatta	Electrical	Black & Veatch	Appendix A	A.13-6 Electrical	Add main breaker to 480V switchgear or remove 'yes' from description	Low Provide darification of design data, Modify text.	Concur. Replaced "Yes" with "No" in the description in Figure A.13-2.			×
30	Joe San togatta	Electrical	Black & Vestch	Appendix A.	A.13-6 Electrical	Add generator string data.	tow Provide durification of design data, Address in PED.	Mond-Cource, This is a lease billy thank pepting, to Morthard it team do not provide any electrical motor data sheets for the min purps and any electrical information on the and lany equipment. When the project proceeds to the PED phase, and specific electrical information to provided, generator calculations will be completed and relates will be incorporated into the design.			×
31	Joe San togatta	Electrical	Black & Vestch	Appendix A	A.13-8 - A.13-9 Electrical	Consider Aluminum conduit instead of RGS for any caustic areas or exposure to coustal conditions	Low Suggested Attentative to standard, Address in PED.	for information Chyp. The District Standard is 85% cocclub for exposed and if the properties for cooking and the properties for cooking way from the coast, loagh team will consider use of stammum cooking or other more chemical resistant condult like P.V. coated 85% depending no blastic field shared more than the delign contains causific areas. At this from, the delign does not contain my causific areas.			×
32	Kevin Shelton	Erwiro nmental / Ecological	Black & Veatch	Annex A §7.3	22 Erwiron mental	Preferred range of Lake O water levels stated as "12.5 to 15.5 feet", yet in Section 7.1 it is described as "11.5 to 15.5 feet."	Clarify inconsistency of referenced Low data.	This text is part of the completed Biological Assessment prop and by USACE for the US. Feb and Wildlife Service and is not subject to any further modifications. Response noted	yed.		×
33	Kevin Shelton	Erwiro rmental/ Ecological	Black & Veatch	Armex A §7.3.2.1	23 Erwironmental	Provide justification to support the statement of unlikely presence within the project area.	Low Supporting information	This text is part of the completed Biological Assessment prepared by USACE for the U.S. Fish and Wildlife Service and is not subject to any furth er modifications. Response noted	oted.		×
34	Kevin Shelton	Erwiro rmental / Ecological	Black & Veatch	Annex A §7.3.4.1	24 Ervironmental	"Mesting occurs got lusively in cabbage paints" is incorrect.	Accusty of information and potention and potential for marties could a largest "primarily" be used rather than elected surveys and timing "exclusively" and elected surveys and timing to a surveyed, prior to dearing.	g. This teet is part of the completed Biological Assessment propared by USACE for the U.S. Eth and Wildlife Service and is not subject to any further modification. Response noted	Just 1		×
35	Kevin Shelton	Erwiro nmental/ Ecological	Black & Veatch	Annex A \$7.3.10.2	30 Erwironmental	Description of proposed vegetation benefits within Lake O seem to be questioned in this section.	Low Consistency and darity	This text is part of the completed Biological Assessment prepared by USACE for the U.S. Fish and Wildlife Service and is not subject to any further modifications. Response noted	yed.		×
36	Kevin Shelton	Erwironmental/ Ecological	Black & Veatch	Annex A §7.3.12	3.1 Erwiron mental	Statement "particularly by reducing the frequency of extreme low lake stages." contradicts Table 5 showing an increase in the frequency.	Ensure the accuracy of information Low being stated.	This tent is pair of the completed Biological Assessment propared by USACE for the U.S. Fish and Wildlife Service and is not subject to any further modifications. Response	noted.		×
37	Kevin Shelton	Erwiro nmental/ Ecological	Black & Veatch	Annex A §7.3.14.2	34 Erwironmental	Geographic connection between CFA loss and compensation is not clearly discribed.	Add a description of the two CFAs proximity to the Lake O improvements.		yted.		×
38	Kevin Shelton	Ervironmental/Ecological	Black & Vestch	Armex A \$9(1.)	47 Erwiron mental	Avoidance buffers are suggested to reduce impacts to bonneted bat roos is. It is not clear how this would be accomplished.	Low Clarity	This text is part of the completed Biological Assessment prepared by USACE for the U.S. Fish and Wildlife Service and is not subject to any further modifications. Response	noted.		*
39	Kevin Shelton	Erwiro nmental / Ecological	Black & Veatch	Annex A Appendix B	Page following the Appendix 8 Tab sheet. Erwinon mental	Works heet is incorrectly described as "Wood Stork Biomass Assessment" rather than "Wood Stork <u>Prey</u> Biomas s Assessment"	Worshes should be described as "Wood Sork Pay Biomuss Assessment" not "Wood Sork Biomuss Assessment" not "Wood Sork Biomuss Assessment"	This text is part of the completed Biological Assessment prepared by USACE for the U.S. Fish and Wildlife Service and is not subject to any further modifications. Response :	page.		*
40	Kevin Shelton	Erwiro remental/ Ecological	Black & Vestch	Annex A Appendix B	Page following the Appendix 8 Tab Sheet. Erwinonmental	Unused rows in the table may be confused for missing or incomplete data.	0	This text is part of the completed Biological Assessment prepared by USACE for the U.S. Feb and Wildlife Service and is not subject to any further modifications. Response mo	yted.		×
42	Kevin Shelton	Erwiro mmental/ Ecological	Black & Veatch	Appendix C.35C.3.2.2	C.3-6 Erwironmental	Consider describing how the project comples with the EO. This section appears incomplete or mixed between EO.	Carity	ω			× ×
43	Kevin Shelton Kevin Shelton	Ervironmental/ Ecological Ervironmental/ Ecological	Black & Veatch Black & Veatch	Appendix C.3 §C.3.2.7 Appendix C.3 §C.3.2.11	C.3-8 Erwiron mental		Low Carity Modify text. Low Carity Modify text.	Text has been modified in Section C.3.2.7 and Table 7-1. Concur Text added to Section C.3.2.1. Concur			: ×
45 45	Kevin Shelton Kevin Shelton	Ervironmental/ Ecological Ervironmental/ Ecological	Black & Veatch	Appendix C.3 General	C3-9 line 39 Erwiron mental	Word "Insufficient" should probably be "In sufficient" Acrorym definitions are suggested throughout the document.	Low Two different meanings Modify text.  Low Clarity Modify text.	Text up dated.  CRL LOWAY, PED, LOW, NEPA, NOT, SHPO, ROD, SFWARD, DoD, F.K., and CWA.  abb revisitions have been defined.  Concur			* *
94	Deew Ackerman	Surface water quality and water quality modeling.	Black & Veatch	Amexi	F2 Water Quality	is there a reason that average values were presented as the why model output The model profiled skill output (which was algergated to arread). Not insight could be provided with more detailed analysis and data presentation (e.g. box and while type of the Olouds).	O Cherty and socratory and presentation of strength and presentation of strength and strength an	The medity was represented in the control of the co	ocks. Be sure to pay attention to the inter-annual makeling with subsequent more detailed		×
447	Drew Ackerman	Agiero waec drajik aud waec drajik	Black & Veatch	Annext	1-2 Water Quality	The concentration supplied the bests in the free resonan- is urched, if from TADQ to 200 off if from Uppor (all method), if from TADQ to 200 off if from Uppor (all method), if from TADQ to 200 off if from Uppor (all method), if the table off if it is the table of the concentration data (all method), if the table off is the table of the concentration data in regist, and the helpful, action 1.1 is unded inwared, the low the trendship concentration, were applied in or seally teach in action 1.2.	Orac Clerk  Open Clerk  Opposite Section 1.1 and better  Opposite Section 1.1 and better		ooss. Be sure to pay attention to the impacts of shyll geometric for a bloom of sub-sequent detailed		×
89	Drew Ackerman	Surface water quality and water quality modeling	Black & Vestch	Annex I	1-4 Water Quality	The atmospheric deposition of phosphorus doesn't track with the reservoir area like rainfall does.	Low Accuracy Oreck atmospheric deposition calculation	The minor discrepancy between the alternatives is due to the rounding of small numbers. However, ALTD has the highest surface and the highest atmospheric concur. deposition and rainfall, while ALTD has the lowest.			*

18	ack & Veatch		Reviewer			Significan	901	Suggested action to				
	Reviewer Name	Area(s) of Experience	Agency	Report Section	Page # Discipline	Comment of Concern	m Basis of Concern	remedy/resolve concern	Response	Backcheck	Response2 Corr	Comment Closed
ă	ew Ackerman	Surface water quality and water quality modeling	Black & Vestch	Arnex I	I-3 Water Quality	Figure i-1 in the Att 2 East West and Alt 3 South, it appears that there is a fourth source of water with a value of zero.  I'm unclear on what that may be.	Clarity and accuracy	Adding a table of water loading into each reservoir would be helpful	The foos of the PISM was the contribution of flows and loads to Lake Okeech obee, not the reservoir. If additional modeling regarding flows and loads to the reservoir is required, a different model will need to be used	Concur. The response doesn't address the comment. A otable of the data would be helpful to present that information but likely and critical at this time.		*
ď	new Acterman	Surface water quality and water quality modeling	Black & Veatch	Annex I	l-3 Water Quality	Does Figure 1-5 show loads into Lake Okeech obee? It's unclear on what that is showing.	Clarity	Revise Figure I-1 and the last paragraphs on page I-3	The graph is simply to show that the reservoir is predicted to have the same precenting impact on total P loads to Lake O, regardless of the baseline P concentration.	Conour		×
3	'f Beriswil	Dams/ Geotechnical	Black & Vestch	Main Text, ES.6	ES-4 Geotechnical	_	Current geometry needs to be reflected in report (typical for all sections of report)		Section IS 6 has been revised to state the correct average height of the perimeter dan (391, based on the revised design of the Recommended Fian. This same correction was made to Section 6.11.	Concer		×
1	Berswill	Damol Georechnical	Black & Vestch	Main Text. ES. 6.5, Table ES.6	IS-10 Georgedhica	Name Without Project United total is its earth than more hand we research (600 set far. 755, et al. 16 unches how this is consistent with the statement in 53,40 m page 63-46.  — The Recommended that minimates the weeking and the sequency of water 80 and 88 and reduced the followed to the factor of water 10 and 88 and reduced the factor of water 10 and 89 and reduced to the factor of water 10 and 80 and 10	Result is counter to being an expected benefit over no reservo	Gaiff Yow project is a benefit in Section 1556.5.	The statement on IB-16 references to modeled russ with LOSOM rather than CHOSOM rather than the statement with burgated to make it clear that the Recommended after modeled with LOSOM restricts to except these results.	,000		×
1 1	'l Beriswil	Dams/ Geotechnical	Black & Veatch	Appendix A, A3.2	A.3-1 Geotechnical	≗	Increases risks of claims from te contractors.	Consider re-evaluating the division of the project work activities as the design progresses from an interference and risk perspective.	The first paragraph of Section A3.2 has been revised to address this comment.	Concur		*
3	'l Beriswil	Dams/ Geotechnical	Black & Vestch	Appendix A, A4.2	A.4-1 Geotechnical	The project design life is listed as 50 years. Moderat	Functionally, a major project such as LOCAR is expected to last essentially indefinitely.	in PED consider longer design life of features that cannot be readly accessed post- construction (ex. perimeter dam components/control structures).	Section A.4.2 has been revised to address this comment.	CONCE		×
1	off Beriswill	Dams/ Geotechnical	Black & Veatch	Appendix A. Ann ex 8-2	Fig. A.8-2.A Geotechnical	Provide site plan with locations of design sections. Low	Difficult to orient applicable locations for individual design sections.	Add site location plan to annex.	Section locations are shown in Figure A.8-1	2000		×
19	'i Beriswill	Dams/ Geotechnical	Black & Vestch	Appendix A, Annex B-2	Fig. A.8.7.1 Geotechnical	rided on drawing for	Difficult to evaluate seepage results without k.	Add k to properties table for all seepage results figures.	Acknowledged that figures do not include conductivity and it would help with review of each individual figure. Noved for next phase of design, in feu of reprinting each of dozens of figures, please reference Table A.B.1 for all seepage and sublify parameters.	Ů,		*
- I	'f Beriswill	Dams/ Geotechnical	Black & Veatch	Appendix A., Ann ex 8-2	Fig. A.8.7.1 Geotechnical	Soil strata colors in table key cannot be seen on cross section the to ekvation had color contours.	Foundation soil strata are difficult to follow.	Revise figure so soil strata can be seen on the cross section.	[Eduardo, please address the comment and modify figure numbers and text to reference de new figure. Seems like one figure that includes labels on each strata as frows the strata colors would handle the figure portion.	Conour		×
7	'l Beriswill	Dams/ Geotechnical	Black & Vestch	Appendix A, A7.2	A.7-2 Geotechnical	The section doops as only Phase 1 of the Iffech increasgation with 6 Annex 6 1 provides the summary report for both increasgation phase.	implies that results of the Phase irrestigation are not addressed and may influence the goods bride evaluations.	poblete the section (and Table A7.2) to an't that to thi innestigation phases are youn in the report and included in the eight statal locations and engineering segn stratal coations and engineering roperfee.	A7.2 test updated	Concu		×
3	1 Beriswill	есиционому дина	Black & Vestch	Appendix A, A.7.3	A.7-5 Geodedmical	The generalized oil got file does not address the 5' to 15' thick along view of very loose silly no objects and very soft sandy data to due just be dealy and Jewy set and very soft sandy leaving the loop of 10' to 0' for forced in the High	A consistent very loose/very soft dayery soft may in fluence the embariement stability and seepage performance.	ote the presence of the layer and oon sin design analyses.	Comment action captured and applied to "Statement and Willingth effects," and solder the recommendation section to address the need for strike evaluation during RTD Of note, a large majority of the Loose "SC" marteal in the apper of the Loose" SC" marteal in the upper of the North Comment with a special to appear the note of the strike and and recommendation. Only think is 31 years of Of were present to those depart, in their day only think is 31 years of Of were present to those loops, 40 years of the property of the pr	Coor		×
	nee Murch	HRR, Grandwater	Black & Vestch	A.05, Hydrologic Design	A.5.2 Hydradic	2	The change in the closign to a lower chegin annifal results in a less conservative chegin.	Please dailfy in the text why WOAA Allas 14 rainfall was selected for us eo ver DCA-2. Please cite any guidance used to make this decision.	The SLOP design stars missing being to designer, as and supportion the ODA's death of 12" but more up- due show, a size it design of 10.0 Feature 10.00 design of 10.0 Feature show the size is the size of 10.0 Feature 10.00 design of 10.0 Feature show the size is the size of 10.0 Feature 10.0 Feature show the size is the size of 10.0 Feature show the 10.0 consoline, by unique DoCh, a failed depth, include the based on the cover horizon or metal and any one to 10.0 Feature show the size of 10.0 Feature show the 10.0 Appendix that the size of 10.0 Feature show the size of 10.0 Feature show the 10.0 Feat	The addition of test as noted should sufficiently address the comment.		×
£	enee Murch	H&H, Groundwater	Black & Veatch	A.05, Hydrologic Design	A.5-8 Hydraulic	Tables AS-3 and AS-4. Although not essential, it would be helpful to see fetch length added (new column) to the table help make the calculations reproducible. Low	Validation of Zeider Zee equation calculations.	Please consider adding feach length to the tables.	Footnote No. 2 for Tables A.S. 3 and A.S.4 has been revised to include the maximum feb.h length used to calculate the maximum wind setup.	The noted footnote addresses the comment.		×
3	off Beriswill	Darra/ Geotechnical	Black & Veatch	Appendix A. A.11. Table A.11.1	A.11-1	The Interior Top of Bank of Elevation of Perimeter Dam Crest is listed as 66' rather than 72.	Embankment crest elevation is no consistent with current design.	t Correct table label and storage volume calculation.	Table 4.13:1 has been updated to be consistent with the current design.	J000)		×
- 8	since Murch	H& H, Ground water	Black & Veatch	Appendix A, Annex A-22, Section 1.2.3	Page 6 of 24 H&H		Provides detail on how fetch length for the west cell was determined.	Revise Figure 1-5	Figure 1-5 has been revised by adding the fetch length radials to the West Cell.	The noted figure modifications address the comment.		×
å	me Much	H& H, Groundwater	Black & Veatch	Appendix A, Annex A-2.2, Section	2.2 Page 8 of 24 H&H	Consider explaining why Atlas 14 rainfall was used instead of Moderat DGM-2	Atas 14 rainfall is less conservative than DCM-2 (10.9" versus 12")	e Add text in the section to provide additional darity.	Section 2.2 of Annex A-2.2 has been revised to include the same explanation added to Section A.5.2.2 of Appendix A (see response to comment on row 62).	d The revisions address the comment.		×
ě	nee Much	H&H, Ground water	Black & Veatch	Appendix A, Annex A-2.7, Section	4.1 Page 9.0146 H&H	The polygon (s) in rigure 6 that above the HEC 46.5 model obnume and control modern rore equilibrium to in indicate why the domain consists of 2 polygons. The 2-0 flow ness are late of sicused in section 4.5 and polyses condend discounting them when the flave is introduced in order to minimize contusion.  Modessi	Clarification of HEC-RAS model to domain and domain leatures	Perise Figure 6 or modify the text.	iter was added to explin the two polyptors when Figure 6 is introduced. Based on the comment, no druttes are warranted for ligue 6.	The addition of text as noted should sufficiently address the comment.		×
8	nee Much	H&H, Ground water	Black & Veatch	Appendix A, Annex A 2.7, Section	4.3 Page 12.0/ 46 HBH	Please consider noting if model sensitivity to the weter order term was expected. If sensitivity was solutional, were the incustom mapping reads as restrictive to the west the incustom mapping reads as restrictive to the west conditional? It assembliety was not evaluated, will it be could be not a prompt of the prompt	Sensitivity of overall inundation issue to model parameter adio	Add text to this section or add a section to dispusance are madel sereithing to various parameters.	The model sensionly to the were coefficient was not evaluated as it was not pair of	No changes were mude. The lact of serestivity evaluation should be no sed in the documentation.	Text was added to the dam broach memo to address this backghed comment.	×
ä	nee Murch	H& H, Ground water	Black & Vestch	Appendix A, Amnex A-2.7, Section	H8H 95 300 46	Conclety presenting time series graphs, particularly for C-LIA flow and stage at stelested location to examine companies. Moderat	No dei results should generally bu	Add time series plots and discussion in Section 5	balauling convepance of C41A was outside the rope of the effort and can be newtord as par of PED.	No charges were made. The lack of examination of C. P. Auf flow from series should be noted as necessary for inclusion in the PED.	Text was added to the dam breach meno to address this backcheck comment.	×
						Please consider adding a section to discuss model sensitivity to parameterization (weir coefficient) and the location of the	Sensitivity of model results to model conceptualization and parameterization can introduce		Sensitivity of parameterization and boaton of 2-0 flow areas was not evaluated as	No changes were made. Text similar to the response	Text was added to the dam breach memo to address this backcheck	×
	enee Murch	H&H, Ground water	Black & Vestch	Amex C	С-21 НВН	Heave dan'ty the position of the dwider dam structure (DDS- 1) during east of them 50 on page C.21 specifies the operations of DDS-1 for mornal operations and develoring and maintenance, but the position of DDS-1. Moderate during filling in or specified.		Add text discussion in this section.	art 9, under Section C.7.1.1 has been revised to address this comment.			*
Be	Pree Much	H&H, Ground water	Black & Veatch	Appendix A, Ann ex A.09	A.9-3 Groundwater	Please discuss how the hydrogodogical parameters compute to the studies or models of others in the region to add defensibility. Moderate		Add text discussion.	Text compaining other studies was added to Section A.9.2.2.	Additional text should be sufficient to address this comment.		×
8	nee Murch	H& H, Ground water	Black & Vestch	Appendix A, Amex A.09	A.94 Groundwater	Corceder adding the min and max th) and min and max triciness to Table A 9.1 to basclet the uncertainty in th) and layer thickness.	If fix values have a large range, this can lead to a high degree of uncertainty in model parameterization and therefore sectorals estimates.	is Modify table.	MAN(min information was added to Table A.G.).	Additional table columns should be sufficient to address this comment.		*
ė	4						uncertainty in model parameterization can produce		In a ansotropy ratio's we're determined by the geotechincal engineering material analysis, please refer to Sections A.7 and A.8. Text was added to Section A.9.2.2.	Additional text should be sufficient to address this		×

Comment No.	Black & Veatch	Area for the contract	Reviewer	O do	1 0000	or Harborita	S	Significance Brain of Consess		Suggested action to	Dormonen	Dockolook		Annual Comment
57	Renee Musth	H&H, Ground water	1 .	Appendix A, Aenex A.09	A.9-10		of Wmodel in the ass. Nov does is mentioned as OW model in the ass. Nov does the retrailing of the sunficial intra model compareto a planameter altro? Although this defor innother layers and the Sissimmee Basin OW model simulated signs and the Sissimmee Basin OW model simulated folds as elegible hay a comparet the Dan did she lefts the Comparet on the previous study.	Moderate	produce e estimates.		all coordivates that were calibrated for the surficial studie in the whole et al., 2014) may few on \$10.15 felds wellon the COOA morned sets that the COOA become cook conductations encounting existing the COOA become conductations are month with the coop of the COOA become cook could the surficial studies for the 2014 study, except for the 2, who file \$10 million than added to Section A.9.21 to include this win may [1.41(4)]. Test was added to Section A.9.21 to include this	Added tent stoud be sufficient.		×
7.4	Renee Murch	H&H, Ground water	Black & Veatch	Appendix A, Annex A.09	A-9-12, 13	M M Share Sh	the relabed be a solid! To one wither a LOCK dought in the relabed be about 50 most feet of the MOSIGOW model parameterized to reflect the copen water MOSIGOW model parameterized to reflect the copen water and or the ecolod Whe team following feet, figure 4.5. 10 shows that the ET core for the LOCK dought is low down that the ET core for the LOCK dought is low demand and parameters with a small amount of undeveloped wetlands.	High	The model should be conceptualized to represent the ET from the LOCAR footprint at open A water rates, which exceed p preference ET.	dd decusion and change MODRLOW ET sociage. If the ET padiage is not changed, outs model sentiality to ET padiage.	70	The Response text or something similar could be noted in the text. This terest to be the "worst case" recension and too lightlights the uncortainty in the stepage estimates.	Text was added to the 49 document to address this basic helds comment.	×
55	Renee Musch	H&H, Ground water	Black & Veatch	Appendix A, Amex A.09, A.9.3.4	A-9-12, 13	fre (re (re ) or (re	the neithing the data has boundary conditions on the neithing the data has boundary conditions of the condition of the condit	High	Model sensitivity to drain parameterization can result in a high degree of uncertainty of A results.	dd farm canal property senditivity analydis r dry season model.		Added tent should be sufficient.		*
92	Renee Murch	H&H, Ground water	Black & Vearch	Main Report	9.6	N th a se	Wild Allestrate is in the main regard in readiled to suffer; the updated det go, with the cooligisally resident as an errowed? The galacted cast the regularly stand strength and only depths, which are not consistent with the current along all depths, which are not consistent with the current along part and construct and the suffer strength and on parts obcurrent. A reflected to Section 6.1 of the report in commanded to be added with ten.	low			delevence to section 6.1.1 and and describing the reforment of the footprint and delegate has been added to section 1.2.1, and describin 5.3.1.	4		×
π	Perne Much	High Groundwater	Black & Veatch	Main Report	4-7	7 C C C A F C C C C C C C C C C C C C C C	According to Table 4.5, the PAOC, simplificator reduces the clother between the resoluted and the time of the second sec	Moderate	Establishment of Increase in an autability of week regyby to establishing wheen set LOSA.	ng pea se needed	The requested detail is already included in the Section 4.1.1.3 to "The simulated for the Section 4.1.1.3 to "The simulated for the Section 4.1.1.3 to "The simulated for the Section 4.1.1.3 to "The Section 4.1.1.3 to "Section	This treat is sufficient.		×
22	Hedberto Torres	Constitution	(1) (1) (1) (1) (1) (1) (1) (1) (1) (1)	Anness C C21	8Z °	Construction	ee are no interim coccessions duting complexition.	Moderate	In this section there should be commerced on all the activatives such a default (MST) to be developed and implemented during activities that will be impacting the general and utility reflocations.	do levr as needed	Section C.1 will be resided to address this comment and include content about	2000		×
R	chank week	iggi Coord water	G990 N 64 34 10 10 10 10 10 10 10 10 10 10 10 10 10	Appenda A, Arma A 23, Section 4.	報	8 9 % C 22	Ector A state that Charles are an activities and ACS Story ACS STO	Ow-Moderne 13	V CONTRA	Poposa et dicente para sun par	eval Revision su pago de visagine de paga atempo ol Lerezoou si spojesia eval Revision su pago de pago de visagine de pago de pa el subbospositus unos de Burn seja hidebuso à Narje yez Jopinos I on popo, no p	COLD in stream reader to right as shirthful to the shirtf	proceed by John Manning proceed by John Manning (John Manning Manning Manning Manning Manning Manning Manning Manning Manning Manning Manning Manning Manning Manning Manning Manning Manning of Manning Manning Manning of Manning Ma	*
8	Heelberto Tores	on nature gon	Black & Vestch	Appendix A Annex 8-1	22	Construction	eed to include geotechnical borings at all bridge locations.	if control of the con	if concrete piles are to be driven for new bridges a complete boring log will be necessry to avoid delays and minimize the posibility of future dains.	Q3d ui ssappi	During the RPD purity percept producing will be percented as ill ancipror of proposed foreign. Correctly the project cosy, includes the construction of one bladge (linking in a voic O.M. 2). A mercent has been added to logarised, a, Section A, Lisconoming the requirement for borning to be performed as the first account of a perception of the project object memority of an equation of the project of a first many of the project of a performed as the first and waste might, structures to be built to consider other memory.	Consu		×
81	Terry Hull	H&H, Coastal	Black & Veatch	Appendix A 5.2.1	A.S.1	H&H 89	ws 33-29 are difficult to follow.	low	arification	rowlde a stom Pretograph.	Section A.S.2.1has been revised to more clearly describe the DGM-2 PAIP Scenario 1 rouding analysis to that such to determine the MWSL for the reservoir. A reference to the Scenario 1 hyerograph and reservoir discharge hydrograph figure in Annows A.2.1 was added to Section A.S.2.1.	Corou		×
28	Terry Hull	H&H, Costal	Black & Vestch	Appendix A. Annex A-2.5	11	W H8H	Was the cumulative vol in Table 3 determined by integrating under the curves in fig. 3?	Low	rification	Modify text.	Both Table 3 and Figure 3 present results of the calculations described at the bothern of pages 0, curulative overtopping volumes are representative of the high gration of the curve but on a relatively rough (1 hour) time step. No changes are recommended.	Concur		*
8	Terry Hull	H&H, Costal	Black & Veatch	Armex A-2-2	22	Та	able 4.4: How is probability determined?	low	arification N	Modify text.	BurOtop (2018) presents equations for calculating the probability of overtopping, which is equal to the percentage of waves that overtop the embanisment. For was rated to indicate that this was calculated based on equations in BurOtop (2018).	Concur		*
22 18	Terry Hull Terry Hull	H&H, Costal	Black & Vestch	Armex A-2.2 Accordix A	22 A 1225 line 20	H&H H&H H&H	Table 4-4: Was the camulative overtopping volume estimated from the single wave volume, period, and storm denation should be MADBS.	Low Clar	arification A	Modify text.	Visc. The eight wave volunter actioushed as the ethodop Color is a function of the turnible of overlooping waves, with Viswa solidated from the som wave period, and the percentage of overtopping waves. Teach has been edited to reflect this.	Concur		* *
98	Terry Hull	H&H, Coastal	Black & Veatch	Appendix A	A.16-1	H&H	ble A.16-1: It is unclear if the elevations are NAVD88.	Low	Jarification h	Modify text.	The only elevations shown in Table A.16.1 are 34 and 27. The header for the row that these elevations appear in clearly states that the elevations are in NAV DSS.	Concur; the reference to sea level is confusing.		×
87	Pron Arbelaez-Novak	Ervionmental	Black & Vestch	Appendix C1	General	Erwironmental th	Corvert NGVD29 datums to NAVD88 to maintain consistency throughout the document.	low Clar	Carification	Modify text.	NGV029 has been converted to MAVD88 throughout the document.	Conour		×

And the second	X ×	×	×	×	×	×	×	*	×	×	×	×	×	*	×	×	×	×	×	×
December	zannfeau	The first reference to low income on PDF page 102, page C1-98, was updated to include "populations whose income is below the noverty level."														Section 5.1.3 if decents the control of an of the control of the control of an of control of c				
Dackehook	DOD!	Understood. It would be helpful to include that criteria in the document for sainty.		Conour	Concur	i assume this means the structures are designed to writtened the Vighandic records to Streach. As you note, flooding is worse if they fall Connur.	coor	Concur	Conour	Contair	Conour	JOGO J	Concur	Concur	Concur	The equation for the modeling is good and the importance of the modeling is good and the importance of the modeling is good and the importance of the controlled of Additionation of the first which of LICLAR detailments for the sixth would still be intered as if the model shown a closure to suit CAMP (TEMPERED SHOW) and the sixth of the model shown as concerned in models and the model shown as common the control of the cont	Concur	COOST	nouo	Conour
Doren coasts.	The control of the co	we income is the proportion of procie whose income is below the property level.	He, trbal consultation has been on-going. The ACCEs responsible for government be government consultation. Correspondence is included in the LOCAR ES.	ADF OCULTS designs search was conducted to determine if there were identified environmental conserve for the planning area. The findings of this historical search and racided in Armer Country of Country and the Country of the the PED, a complete Plans of I/W will be conducted for the project boognint.	fernex H was originally develop ed for and discusses the climate change assessment conducted by the Corps for LOWRP. It is not subject to any further modifications.	for the states control statutures included in the model, statuture to not copies service and to obtain from more control and the state of the state	with the frome gift of the collection (over collection to the collection collection) and collection	femex H was originally develop ed for and discusses the climate change assessment conducted by the Corps for LOWRP, It is not subject to any further modifications.	Adverse H was originally devidep ed for and discusses the dimate change assessment coorducted by the Corps for LOWRP It is not subject to any further modifications.	Arnex H was originally devision ed for and discusses the climate change assessment conducted by the Corps for LOWRP. It is not subject to any further modifications.	Aenex H was originally developed for and discusses the climate change assessment conducted by the Corps for LOWRP. It is not subject to any further modifications.	fenex Hwas originally developed for and discusses the climate change assessment conducted by the Corps for LOVARP. It is not subject to any further modifications.	Table updated.	Table G.10 format updated.	able title updated.	remodeling document rigoci ( LOCAR Mohi) is part of the featibility had in powerful Arman, A.M. of the monetide describes the countered fauld- bull in the LOCAR MOHI is particular, Action 1.1 of the ADI described in a full in the LOCAR MOHI is particular, Action 1.2 of the ADI described in ADI ADI ADI ADI ADI ADI ADI ADI ADI ADI	deficion l'arquage his been idded to Secton C.3.4 (Welsand), Any impacts to welsards resulting from impiementation of the project component will be avoided, minimized, and miligated, as appopalate.	statement was added to Section C. 2.11 riggsdrig the long-given benefits to water for the two ails per added to 1 take C.2. is to carefy the model rune and their orefits for water using.	3D day review period under the on-going consultation with the Titles expired December 11th Provided no comments are received, the consultant is currently finality the report. Under the current project alternative footprint, all known CRs isses have been avoided.	Ye, ITD8 consultations have been on-going. The ACOE is responsible for the accommentation between the ACOE correspondence is included in the LCOAE ISE.
Suggested action to	Modify we.		if not done, need to address in PED.		A Indude in PED.	Modify text include in PBD if needed.	G A R R R R R R R R R R R R R R R R R R	Modify figure.	nchide in PED.	Consider providing images in the figure A zoomed into the Southeast US.	consider providing images in the figure comed into the Southeast US.	odude in PED.	larky.	Suggest using the same table format for Tables G.10 and G.11 for darity	Remove "Storage"	bugger document of model results to bugger document of model results to bugger document against agains	Modify text.	wit coolly wat	odify text.	dess if tribal consultations have occurred when they will o cour.
and of Consess	Different federal guidelines require varying study radiuses. An explanation story was chosen would high prevent future questions/comments from the companion which may delay schedules.	Oarfication	Because the area isknown to contain tribal resources, consultations with the tribes is necessary for the analysis.	Mitigate environmental risks, ensure compliance and reduce liabilities.	Garification	if structures that impede breach flow fall, results could be worse.	important loading conditions to be considered.	Clarification	Choosing a doser SIA recording station may produce different results that are more representative for the inlet to 5-80.	Carification	Carification	Should the discussion of precipilation and temperature be updated with the NCAS information?	Clarity	Clarity	Clarity	Auro	Athough BMP's and other actions are listed to minimize impacts, no mitigation strategies are provided were impacts are likely to occur.	Although short-term impacts are and are the paced, the fore-term impacts would provide a much greater would provide an unch greater beneat, such as an overall more stable water supply, See Socion C.J.1 for example on populwe impacts on overall aesthetic value forward by the project.	This information would avoid future comments for the Corps, which may affect schedule.	Tribal consultation is required. As highlighted in Appendix C1, the area is well known to have been imbabled by native populations in At the p.ast.
Significance	- E		Orifical		low	Medium	Wedum	nel Low	Medium	11% Low	low	PON	Low	low	low	mo)	Moderate	Medium	Medium	Critical
Consessor	oorde eusoning why 3.7 mie sudy raliuswas und	"Selve "low inc one."	Were tribal consultations performed?	include the completed or planned Phase I and Phase II	Consider Florida Flood Hub latest SLR projections.	we canal gates that impade breach flow designed to withstand breach conditions?	n desemble de la constitución de	consider adding a marker on the plot on Figures H-4 and I hat corresponds to the tallwater level that exceeds the In it which S-79 and S-80 dischange.	time 3 of the total and light who find read only from Beach Snows, It (illo \$77.110) was chosen for the east stone of Rorida. It seems that other NOAM Stations are dioset to the St. Lucke Snow interthat may have S.R projections for climate Change.	igure H-14 is difficult to interpret the annual and season thange values for Florida and the project location.	Figure H-16 is difficult to interpret the seasonal projected change values for precipitation for Florida and the project location.	The discussion on precipitation and temperature use the USGCRP fourth Assessment from USGCRP. Recently the MAAS was released.	able 8.3-6: Several columns are shifted.	Tables G. 20 and G.11 represent the same data for SLE and ORE but in different formats.	able G-13 Title "Total Storage HUs" appears to be noorrect.	ne WOO for the SEE appears to be the best option.	List mitgation techniques that may be implemented if impacts are anticipated.	ck delong ferm postive impæ ts.	Provide expected completion date for cultural resource	vo information is provided on tribal consultations.
C C	Sociocon original	300 Societo nomics	105 Tribal Recources	6 97-100 Environmental	Н&Н	X 84	HWA	H-8 and H-9 Climate Change	H-10 Gimate Change	H-22 Climate Change	H-26 Climate Change	Throughout Appendix H Climate Change	B.3-19-21 Erwiron mental	G-26-27 Erwiron mental	G-29 Erwinon mental	6.33 (Princemental	Sections 2.4,2.5, 2.6,2.7, and other sections where impacts may occur Environmental	183 Ervironnenta	192 Cultural Resources	Tribal Resources
Donot C	Neproris CI	Appendix C1	Appendix C.1	Annex G	General	Amex A.2.7	General	Annex H	Arnex H	Annex H	Annex H	Annex H	Anmex 8.2	Appendix G	Appendix G	9 Nepudek	Appendix C2	Appendix C2	Appendix C2	Appendix C2
Reviewer	B Book & Vestch	80 80 80 80 80 80 80	BEG & Vestch	Black & Vestch	Black & Veatch	Black & Vestch	Block & Vestch	Black & Vestch	Black & Veatch	Black & Veatch	Black & Veatch	Black & Veatch	Black & Veatch	Black & Veatch	Black & Vestch	Black & Vestch	Black & Ventch	Black & Vestch	Black & Vestch	Black & Vestch
Associated of Europelanese	Arcels) or aperence	Emito renesta	Erviro nmental	Ervito renental	H&H, Co estal	H& H, Coastal	H& H, Coastal	Olimate Change	Climate Change	Glmate Charge	Gimate Change	Olmate Change	Ecology	Ecology	Ecology	Alexa)	Erviro renental	Erviro ombel a	Erviro nmental	Erviro renental
Black & Veatch	Mentewel Natine	Fron Arbelaez-Novak	Pon Arbelaez-Novak	Eric Gates	Terry Hull	Terry Hull	Tomy Hull	Bryce Weinand	Bryc e Weinand	Bryce Weinand	Bryce Weinand	Bryce Weinand	Kevin Shelton	Kevin Shelton	Kevin Shelton	Kevin Shribon	fron Arbelaez-Novak	Pon Aftelasz-Novak	Jhon Arbelaez-Novak	fron Arbeisez-Novak
Comment No.		8	8	91	26	88	3.	8	8	76	8	8	100	101	102	60	104	105	106	107

Black & Veatch Reviewer
Area(s) of Experience Agency Report Section Page # Discipline
Transcription of the control of the
Subsection   Sub
Total Comment State (1992)   Section (19
wood Christian Chaire Black Avezin Wood Hall Christian Hall Christian Chair Ch
172 CostEstimate
bechar Cost Estimator Black & Vestor) Appendix B, Cost 173, 174 Cost Estimate Introducing Fundament of conceptions (Associated Programment of Cost Estimate Introducing Programment Introducin
read frame         No. 1 k / value         Approach 0.0.1         DS         Note of press which compressible the compressible of pressible o
dot Continuer Date   Red Aven   Continuer Date   Continue
Coet Ferimate
Ont Esimator Bacca k-vestro Appenda 8, Cost (3) (Cost Esimate unit price as \$400,800) ea.
Although SWMN to repositive for providing lands, it is content to the report of the impacted and if the leaves to happendix D.A.1 b) (Real Easte lands as doed for costs will be sufficient.)
doine (CostEstimator labeca & Vesech Appenda B, Cost (200 CostEstimate more linky unit price is \$4000 \$100
odd Bednar Cost Estimator Black & Vealch Appendix B, Cost 210 Cost Estimate 0f 53-54/ft
ing the prior to super-prior to the prior to the pr
A Michaely paced enter have and a supported to A.2 D5 Real State on sharing high Conceptions.
thar Cost Estimator Black & Vestch Appendix B, Cost 211 Cost Estimate should be listed as vertical square 8
Adection of their biscores on the process of the process of their biscores of their biscores on the process of their biscores of their bis
d 165 Cost Estimate
een kedistar jake keen jake keen jake keen jake keen jake keen keensaan jake keen jake
Observa Continuer Black Weath Risk Replace Cos and Sheade, SS Continuer Indice navigy the maned labor for the report of
Aduption of netestar is simplified by 13-54 month.  Red State
Red State 8 lack & Veach Appendix D.18 D8 Red Estate whiteher it was determined unnecessary.
Share Cost Estimator Black & Vestor Risk Register, Cost and Sheekak, EST Cost Estimate (Spatiannest Estimators) & supply chain issues
No Lista Read Estate (Compensality (execution Expected Downey) (Included, Diversified, Diversified (Diversified, Diversified, Diversifi
8 lazk & Vestch Appendix 0.21 D8 Rail Estate
Oos Esimalor (Oos Esimalor Back & Vestor) Project Schedue (Cost Esimalor proportion of the control of the State Cost Esimalor (Cost Esimalor Esimalor
Red Estab   Black & Vestor   Magendix D.22   D9   Real Estate   Do self at market visible, Condemnation may be required.
The schedule gloves the construction of pelimeter cand only Cost Estimate Cost Estimate (Cost Estimate) (Cost Estimate)
of the continuous label & Vector) Project Schedule Cost Estimate Cost Estimate Cu-1A will take 3.5 years.

Comment Closed	×	×	×	×	×	×	×	×	×	×	×	×
Response2	concern that acts is suggested to concern that acts is suggested to construct the control of the											
Backcheck	The equation of the control appropriate in order and and the measurement of the control appropriate in order and the measurement of the control appropriate in control and appropriate in some interference and expensive in the control appropriate in con	J. CO.	Occur	An added reference should be sufficient		Element of the property of the	Tool Service Control of the Control	Concer	Const	Concur	occo, I tiele the beyong a property may meet the conditionation and meet the conditionation and meet the conditionation and the entered to bring it to post	No additional comments, Concur.
Response	No upon an Cheek is distinction the between the firm is recovered to meeting and cheek is distinction the between the firm is recovered to the properties of the cheek of the control of the control of the cheek of the control of the cheek o	Table professed	lext unclated.	A reference will be added to direct readers to the Modeling Documentation	majorine and the nade. The name of current operations is LORSOB which is the abbievated 2008 ale Okeechobse Regulation Schedule.	The public could find by where rear any month of which the terror co., which would study be not more and month on the control and which the terror co., which would study be not made and month on the control and the control	operation in formation is available for generators, as such a cost book item was used. A mone eventuation for three littles will hair set to increase root for research	Seel grafing cost will be increased.	byon Corgressional Authoritation of the project, under CEPP is the responsibility of the province and the responsibility of the project.	Agree, Lands and Dambges were evaluated in the Riski Register that inform the cost setmate. A SAK contingency has been added to the project cost to account for unknowns and risk.	Note and any official in householding examined. This is not hooked in householding in householding in the control of the contr	Person in Section A. 1.2.5, Model Souther, has been revised to addient this comment to preparing that a phosol model shall be competed during the PEO public.
Suggested action to remedy/resolve concern	pers as well.	Suggest more complete data is presented. The list is expanded in Section S.4 but not here.	Modify text.	And their receives	Provide more recent figures/maps if changes have been made.	od stockul zakwa za od jej vinoći spoje	Re-visit the unit prices.	Re-visit the unit prices.	The potential cost and schedule impacts should be refered and tracked in the P.D.	The potential cost/schedule impacts of such Agi items should be refined and tracked in the 65 PED. ur	to deven serio procegni calculation or using prove STWME models with ACCINC grip the beside west level including wind	Revise test to indicate SYMAID requires thyrical model study.
Basis of Concern	ss 2000 LLJA živo.	Committee legacy of precented data	Oarity	0.2		August, John State, State Stat	Burked Invesse		Megodation breakdown / costs	Costs and timeline	Proceibe underestimend oversogney a unide customing produces about 3 if for www or start, to wat for with a start and for with a starp before to liousate gramp.	The SP WAD requires a Physical model study be performed as per fill recommodation. A Go model study most likely also be required of the approach charmer.
Significance of Concern	The Piligge to Unsuperior Action by Operating States (1997) and the Control of States (1997) and th			Changes to model boundary conditions for the RSM-BN model and assumptions for the 3 scenarios (ECB, FWO, and Managina i) should be summarized for battle.	1 -	Page 2. Line 2. Organize in the page page of the control of contro	1		The WANNOD has been a seeming recovers by redigher, it con- request the Copy of on paraunt to the Master Agreement.  Provision of Interface of the Wanner of the Copy of the Copy of the a request be admitted, and provision of Interface for costs, including any deem-up and response. Even if Copisis also to some leaf after me provision of the Copy is a last to a some leaf after me provision of the Copy is also to some it after the Copy is a last to consect that could likely result in languages and control and diskap.	There are a great deal of project specifics are still unknown.  Estimate accuracy of any such costs would likely be highly questionable.  High	Lider tree was easig discuss. We it houses in the total in the CAS of the CAS	The let standard Acolly (8 s. 2020 recommends to allow of purps you there we will a not find allow all purps search you conclude. Acons the note to the purp sumply be considered between the deciding must acknow the recessive of a find and or a case by quie basis."
Discipline	Producednost	Erreforment a	Environmental	191	0 Erwinon mental	!	Proceedings	Cost Estimate	Real Estate	Real Estate		Mech
Report Section Page	Owen. Table p.3.	4.70	able 4-25	S 10	Appendix C1, Figures C.1-18 and C.1- 19 C.1-49/		Anneady R Cnt 178	Appendix B, Cott 1955	077	Appendix D.23 D9	Vone 6.2.2 generii	1.12.2.6 System Analysis of Pump Stallore Model Studes
Reviewer Experience Agency	CORAN W SHEE	Blick & Vorden	Blick & Veston	R law is A variety	Black & Vestch		4	Back & Vestch	Black & Vestch	Black & Vestch	GRACE SVER	Design
Black & Veatch Reviewer Name Area(s) of Ex	u aques	Krwin Shelton	Kevin Shelton Ecology	Bonne Murch	Jhon Arbelaez-Novak Erwironmenta		Todd Bado w	Todd Bednar Cost Estimato	Dave Friesen Red Estate	Dave Friesen Real Estate	HBH HEREO IRH. ALAD	) Dan Kugler Pump Saston
Comment No.	885	139	140	141	142	25	344	145	346	147	844	85

Comment Closed	×	×	×	×	×	×	×	×	×	×	×	×	×	×
Response2														
Backcheck	Coccur with revisions, Designet to confirm the maximum static fields is minimum water frees in the inside to the high point of the flow stream i can't find any mention filt the pump inside town water shut of flaggin in the static had clinications.	Mo additioni comments, Concer.	No additional comments, Concur.	Corour. As sure low water shut-off within the intake was based on the canal design low water stage minus the trash rack loss?		No additional comments, Concur.	No additional comments, Contac	Corozi with text charge response however the review of the text modification in faced. The science of the text modification in faced. The science of the system consists of heavy-day has with a barth clear spixing act on an Olf rangle. Non order if there is a bosolosity for the presence from manages, the system requirement of the system of control manages. The system requirement of the HVM-RDPS and continued with the feet MAMA-RC/RBS and	тако (жанака регория	No additional comments, Concur.	No additional comments, Con.ou.	, pro ucy quantum pro pyropy per ox	No additional comme the, Contac.	No add tional comments, Con cur.
Response	Actations have been revised to include 0.5 feet headoos through the trath rads.	Send Did see and see a	litical depth was added for the discharge pipe.	able was revised to include pump low water shut off and Hp.	he de gyr, egworly for 5 sile of 3000 cit hindin in the 1000 cits prout dischinge de country of the country of	orewas added to include the FSI losses in the PED Phase.	Assertace has been sided to the ent of Section A.11.11 frough A.11.1.4 to	This increasing a taller lastic by musufacture, i.e. hydro composeres user, 70 and 20	eths been renad to refect direct coated electic mass.	const. text was revised to clarify.	krequement for a physical model surdy was added.	The extension of electrical service to 19-2 is already discussed in Section A.13.1.2. and a shown in Ament 1.; Herefolt, this sorience has been deleted from A.13.2.8.	Action A.4.1. his bren related to sidester the comment.	fert was added to reflect water to highered beautigs.
Suggested action to remedy/resolve concern	Revise total static head calculations.	elevise concept design if sphon recovery is three 78 it.	Provide calculation.	Pevise tables.	And neative to support proposed design	Add note to indicate that the curves will be revised at a later design phase.	Add overlive that following with utilities to consortin matellating of service will be modelin the future deligip thate.	Coorlinn the 70 degree inclination is acceptable to 579/MAID.	Beviot even to be considered.	Suggest adding the hold name to the component description, "Drum and Cable".	indicate this FSI type will require a physical model study to erouse three is adequate submysicans or consistences.	Revise text to indicate the availability of service will be confirmed with utility comparise and its service improvements are required agreements with the companies will be made to provide service.	Ad d text as indicated.	Add wet to independ purpose to be water to independ purpose are to be water fundanted. Once to goe in Chine basic design criteria in social offer independent as be overlooked as a result in equal control and a serial independent and a serial serial independent and a serial se
Basis of Concern	The total static head calculations should include irrates losses.	With a siption assist system, it is required that the siption recovery is not greater than 25 lest. The value of 25 lest is used to prevent possible water vapore attion and siphon priming problems.	It would be beneficial if the calculation of the critical depth for the discharge pipe be provided.	The additional of the intake low water shut-off stage and motor Hp to the tables would be beneficial.		induded in	The SYMAND has had sevel essess on the pays with claded lifectic. This proper, unit copies a significant power demand that may not currently be available in the larse Author we bench of seeing power transmission learness. The purpose transmission learness are quient to make this energy available at the pump station size. The responsibility of the pump station size is the responsibility of the pump station size.	The SYMAD standard is a 60 degree inclination. It is assumed the 3" bar denance was spediled by Figst.	The metate is a containing and contractively to the contractively to the contractively to the contractive to the contractive to the text and illustratives.	Somewhat confusing text.	This SI minimizes the submergence which can create approach flow problems. If ypically requires significantly less submergence than the Histordand.	This statement is confusing given the discussion in Electrical section A13.1 Design Offers which indicated the utility comparies did not respond to the communication of the anticosted covere demands.	Eroure there is dafity as to the delagor crisis that is to be followed.	Some basic design criteria is lost in the detailed descriptive text.
Significance Of Concern of Concern	Have the intake loss as produced by the total rack been considered in the determination of the total static head? The Edit of S. S. Loss is considered for a prefail by booked rock to establish the low water shat off in the interes by Moderate	The removem matter for \$7.5 a based for the informer inflow-outlane, count along \$2.5 th/w/w/sig. In the reservoir count along \$2.5 th/w/w/sig. In the reservoir of \$2.5 th/w/sig. In the reservoir of \$2.5 th/w/sig. In the reservoir of the reservoir or exploration of \$2.5 th/w/sig. In the reservoir or exploration or explora	"Maximum static over the hump is based on water elevation in the discharge pipe when 2/3 full."	Add the intake low water shut-off stage and motor Hp to the tobbes.	A gated spilling (§ 541), with a maximum design flow the spilling of 20,000 to 1,000	The pump drawings indicate a bell inlet. Does the pump curves and calculations include the suction losses for the FSI low	The sinting and power demmed should be defined, in there is concerned to stand the defined. In there is concerned to standing into species in the proposed standing for all interest in the proposed facilities? Interest on explored the services to the proposed facilities? Moderates	The screening system condists of leasty day has with 3.9. Inch clear spaning sist on 370 mg/sit from horizontal." Modetree	When counts of they exists, activation lower sits in party, the detect most counts as a light will get a proper sit in a continue of the counts of the count	"Gate hose coast of durns, dree shifts, ougling, worm gar redoor, dree motor, brake, shewes, wher nog fitting, welded rigid save base farms, shriber bots, electrical welded rigid save base farms, shriber bots, electrical limits which and all accessories."	The FS will be designed in accordance with the ACE standard for the Type to IP SE (ET, No. 110.2-327.)*	*Based on the site of the location of the LOCAR Pump Station, there is sufficient available electrical capacity to use electric micros on the larger pumps."	If any set of storage of source and source a	recentive treat-based section had an appeal de amount of important delign oriteria, Le, providing detailed important delign oriteria, Le, providing detailed important delign oriteria, Le, providing detailed pumps se to be swarely ginducial indicidand.
Page # Discipline	74 Mech	75 Mech	75 Mech	60 Mech	VS VS	85 85 85 85 85 85 85 85 85 85 85 85 85 8	Medylike 899	Week	Weep.	Web.	Mech Mech	Vaw. W	General General	82 Mech
Report Section	A.12.2.6 System Analysis of Pump Stations System Design Requirements 1	A 12.2.6 System kralyćis of Pump Stations System Design Requirements J	A.12.2.6 System Analysis of Pump Stations System Design	A.12.2.2 Equipment	A.1.2 Proposed Improvements at 5-	2.0 Pump Station Hydraulic Calculations	A.13.1 Design Criteria Utility Power	4.12.2.10 Requirements for Mechanically Cleaned Trash Racks	AL12.2 Requiements for Blocific Motor Divers	A.12.3.2 Gare Hoist	A.12.2.7 Requirements for Acid Flow Pumps*	A.12.2 8 Requirements 1 for Electric Motor Drivers	A.A.1. General 2	A.12.2.7 Requirement for Axial Flow Pumps Bearings
Reviewer Agency	B lack & Veatch	Black & Vestch	Black & Vestch	Black & Vestch	Sign of the control o	Black & Vestch	Black & Vestch	Block & Vestch	Buck & Veatch	Black & Vestch	Black & Vestch	Black & Vestch	Black & Veatch	Black & Vestch
Area(s) of Experience	Pump Station Design	Pump Sallon Design	Pump Station Design	Pump Station Design	Pumo Station Design	Pump Station Design	ulleag users duing	ng Sasou Design	Pump Staton Design	Pump Station Design	Pump Station Design	Pumo Station Design	Pump Staton Pelgn	Pump Station Design
Black & Veatch Reviewer Name	150 Zan Kugler	151 Zan Kugler	152 Zan Kugler	153 Zan Kugler	154 Zan Kudeer	155 Zan Kugler	136 Zan Kuger	157 Zan Kugler	aalinu uzi ser	159 Zan Kugler	160 Zan Kugler	161 Zan Kualer	352 Zan Kuger	163 Zan Rugler
Comment No.														

## **Appendix D. Significant Correspondences**

BLACK & VEATCH D-1

### **Submittal of Reviewer Qualifications**

### Beriswill, Jeffrey

From: Beriswill, Jeffrey

Sent: Thursday, December 14, 2023 8:21 PM

To: Caneja, Elizabeth
Cc: Dinges, Jon; Mickel, Zach

Subject: LOCAR Feasibility Study ATR Reviewer Qualifications

Attachments: LOCAR Feasibility Study ATR Reviewer Qualifications 12.14.23.pdf

Liz,

Attached is the LOCAR Feasibility Study ATR Reviewer Qualifications in accordance with Task 2 of the associated Work Order.

Let me know if you have any questions, or if you require further information.

Regards,

#### Jeff Beriswill, M.E., P.E.\*

Southeast Dams Practice Leader
\*Licensed in FL, GA, NC
Black & Veatch
1715 N. Westshore Boulevard, Suite 725, Tampa, FL 33607 (note new address)
M +1 863-640-4793

Building a World of Difference.

BLACK & VEATCH D-2

# **Acceptance of Reviewer Qualifications**

## Beriswill, Jeffrey

From: Caneja, Elizabeth <ecaneja@sfwmd.gov>
Sent: Monday, January 8, 2024 10:55 AM

To: Beriswill, Jeffrey
Cc: Leeds, Jennifer
Subject: RE: LOCAR FS Updates

Hi Jeff,

No, we were good with the list of reviewers provided. We also provided the quals to USACE Eng HQs for their approval.

#### Thanks,



ELIZABETH CANEJA
LEAD PROJECT MANAGER
Ecosystem Restoration and Capital Projects Division
South Florida Water Management District
3301 Gun Club Road, MS 8410 • West Palm Beach, Florida 33406
Work from Home • 561-809-2347 (cell) or Office • 561-682-2586

From: Beriswill, Jeffrey <BeriswillJ@bv.com>
Sent: Monday, January 8, 2024 9:47 AM
To: Caneja, Elizabeth <ecaneja@sfwmd.gov>
Cc: Leeds, Jennifer <jleeds@sfwmd.gov>

Subject: RE: LOCAR FS Updates

## [Please remember, this is an external email]

Liz,

Also, do you have edits to the Draft ATR Reviewer Qualifications sent on 12/14? It will need to be modified for a couple changes in reviewers. It will also be incorporated into the ATR Report.

Regards,

### Jeff Beriswill, M.E., P.E.\*

Southeast Dams Practice Leader
\*Licensed in FL, GA, NC
Black & Veatch
1715 N. Westshore Boulevard, Suite 725, Tampa, FL 33607 (note new address)
M +1 863-640-4793

Building a World of Difference.

## **Submittal of Work Plan**

# Beriswill, Jeffrey

From: Beriswill, Jeffrey

Sent: Friday, December 15, 2023 2:45 PM

To: Caneja, Elizabeth
Cc: Dinges, Jon; Mickel, Zach

Subject: LOCAR Feasibility Study ATR Draft Work Plan

Attachments: LOCAR Feasibility Study ATR.pdf

Liz,

Attached is the Draft LOCAR Feasibility Study ATR Work Plan in accordance with Task 1 of the associated Work Order.

Let me know if you have any questions, or if you require further information.

Regards,

### Jeff Beriswill, M.E., P.E.\*

Southeast Dams Practice Leader

\*Licensed in FL, GA, NC

Black & Veatch

1715 N. Westshore Boulevard, Suite 725, Tampa, FL 33607 (note new address)

M +1 863-640-4793

Building a World of Difference.

# **Acceptance of Work Plan**

## Beriswill, Jeffrey

From: Caneja, Elizabeth <ecaneja@sfwmd.gov>
Sent: Monday, January 8, 2024 9:46 AM

To: Beriswill, Jeffrey
Cc: Leeds, Jennifer
Subject: RE: LOCAR FS Updates

Good Morning Jeff,

Thanks for the update, and we will take a look at the new comments.

No revisions needed on the Draft Work Plan.

Thanks, Liz

From: Beriswill, Jeffrey <BeriswillJ@bv.com>
Sent: Monday, January 8, 2024 9:37 AM
To: Caneja, Elizabeth <ecaneja@sfwmd.gov>
Cc: Leeds, Jennifer <jleeds@sfwmd.gov>

Subject: RE: LOCAR FS Updates

### [Please remember, this is an external email]

Liz,

As of this morning, we have added backcheck comments and closed most of the comments. We need to provide the cost estimate backcheck response, which I anticipate providing today.

Also, we received 15 pump station comments from Zan Kugler this morning, and are going through our internal review of the comments. They should also be ready by EOD.

We are currently working on the draft ATR Report. Do you have any edits to our draft Work Plan that we provided on 12/15? It will be incorporated into our summary report.

Regards,

### Jeff Beriswill, M.E., P.E.\*

Southeast Dams Practice Leader
\*Licensed in FL, GA, NC
Black & Veatch
1715 N. Westshore Boulevard, Suite 725, Tampa, FL 33607 (note new address)
M +1 863-640-4793

Building a World of Difference.

# **Orientation Briefing Memorandum**

### **MEMORANDUM**

January 17, 2024

South Florida Water Management District (SFWMD)

B&V Project 418143 B&V File 14.4200

SFWMD Work Order No. 4600003988-W010

Subject: SFWMD Lake Okeechobee Component A Reservoir (LOCAR) Feasibility Study

Agency Technical Review (ATR) Orientation Briefing

To:: Elizabeth Caneja, SFWMD

From: Jeff Beriswill, Black & Veatch (B&V)

### **Meeting Purpose**

In accordance with Work Order No. 4600003988-W010, the Agency Technical Review team conducted a project orientation briefing on the LOCAR Feasibility Study with the Project Development Team on December 11, 2023.

### Attended by:

B&V	Jon Dinges	Jeff Beriswill	Terry Hull
	Todd Bednar	John Bianco	Zach Mickel
	Renee Murch	Todd Schellhase	Kevin Shelton
	Heriberto Torres	Lisa Walker	Joe Santogatta
SFWMD	Elizabeth Caneja	Jennifer Leeds	
JTech	Jamie Childers	Georgia Vince	Shawn Waldeck
	Raymond Sciortino		

## **Overview**

### Meeting notes:

- 1. Attendees were all introduced.
- SFWMD provided a brief project overview for the LOCAR Feasibility Study, including alternatives, conceptual configuration, project objectives (water supply and flood control), and project benefits in both estuaries and to Lake Okeechobee.
- 3. JTech provided a brief overview of the preliminary design elements and information, including location, topography, geology, embankment design components, and ancillary components.
- 4. Black & Veatch provided an overview of the purpose and intent of the Agency Technical Review (ATR). It is not to make project decisions, but to perform an independent review.
- 5. Black & Veatch provided an overview of the deliverables for the ATR:
  - a. Review comments

- b. Selection of ATR team. SFWMD will pass resumes along to USACE for review.
- c. Orientation briefing memorandum.
- d. ATR Report. DrChecks is not being used for this ATR. ATR comments are entered into a spreadsheet log. Once SFWMD receives the comments, responses will be in the log and backchecked. Using a spreadsheet will help expedite managing the comments. Once comments are entered, BV will upload the comments to SFWMD SharePoint and add comments as needed to create a collaborative comment log.
- 6. Black & Veatch reviewed the ATR schedule.
- 7. Feasibility Study Appendix A is being revised and should be in by Wednesday, December 13.
- 8. The Feasibility Study Cost Appendix is being updated also (Appendix B).
- 9. The October 23, 2023, version of the Feasibility Study is the working version, other than the two appendices mentioned above. Probable Maximum Precipitation and dam breach updates will be in the version to be released on 12/13/2023. JTech will provide a track changes version in PDF format for the ATR team.
- 10. The seepage analysis had to be updated for increased dam height.
- 11. Editorial comments are not necessary; the ATR should focus on technical comments.
- 12. JTech will provide an outline of the significant changes in Appendix A.
- 13. SFWMD will provide access to SharePoint to those on the ATR orientation call (email addresses in the invitation).

# **Appendix E.** Statement of Technical Review

### COMPLETION OF AGENCY TECHNICAL REVIEW

This Statement of Technical Review has been completed by the ATR Team for the 200,000-acre-foot Reservoir Feasibility Study for Lake Okeechobee Component A Storage Reservoir (LOCAR), North of Lake Okeechobee, Florida, see the ATR Report, which includes a brief summary of the review including any significant and unresolved issues, future commitments, the Charge questions, a brief resume of ATR reviewers, a printout of all review comments with resolution, and any significant correspondence between the PDT, RMO, and ATR Team. The ATR was conducted as defined in the project's RP to comply with the requirements of ER 1165-2-217. During the ATR, compliance with established policy principles and procedures, utilizing justified and valid assumptions, was verified. This included review of: assumptions, methods, procedures, and material used in analyses, alternatives evaluated, the appropriateness of data used and level obtained, and reasonableness of the results, including whether the product meets the customer's needs consistent with law and existing USACE policy. All comments resulting from the ATR have been resolved and are attached.

SIGNATURE	
JA Berswill	1/24/2024
Jeff Beriswill, P.E.	Date
ATR Team Lead	
Black & Veatch	
SIGNATURE CLIZOEDETH COENCIE	1/24/2024
Elizabeth Caneja	Date
Lead Project Manager	
South Florida Water Management District	
SIGNATURE	
Am. DS	1/24/2024
Jon Dinges, P.E.	
Engineer Project Manager	bute
Black & Veatch	
	1 of 1

ER 1165-2-217 • 1 May 2021

# **Appendix F.** ATR Certification

## **CERTIFICATION OF AGENCY TECHNICAL REVIEW**

SUBJECT: Agency Technical Review (ATR) of the Feasibility Study for the 200,000-acre-feet Reservoir for Lake Okeechobee Component A Storage Reservoir (LOCAR), North of Lake Okeechobee, Florida.

Significant concerns and the explanation of the resolution are as follows: There are no significant concerns or any unresolved comments.

As noted above, all concerns resulting from the ATR of the project have been fully resolved or have been elevated and documented with this certification.

and documented with this certification.	
SIGNATURE  Jennifer Leeds Date: 2024.01.30 08:59:24 -05'00'	
Jennifer Leeds	Date
Bureau Chief, Ecosystem Restoration Planning	
South Florida Water Management District	
SIGNATURE Sean Williams	1/30/2024
Sean Williams	Date
Bureau Chief, Construction and Engineering	
South Florida Water Management District	
SIGNATURE	
& Berswill	1/24/2024
Jeff Beriswill, P.E.	Date
ATR Team Lead	Date
Black & Veatch	
SIGNATURE	
A m 25	
	1/24/2024
Jon Dinges, P.E.	Date
Engineer Project Manager	
Black & Veatch	

BLACK & VEATCH F-2

1 of 1

	Black & Veatch	Area(s) of	Reviewer	ber 11 through December 19				Significance		Suggested action to
	Reviewer Name	Experience		Report Section	Dage #	Discipline	Comment	of Concern	Basis of Concern	remedy/resolve concern
NU.	Reviewer Marrie	Experience	Agency	Report Section	Page #	Discipline	Lines 7 and 12 in paragraphs A.10.3.6 and A.10.3.7 contain	or concern	Basis of Concern	remedy/resolve concern
							factors identified as "Structure Importance factor". Please			
							confirm if structure importance factors are applicable to wind		Reviewer did not find these factors	Consider removing structure importance
1	Todd Schellhase	Structural	Black & Veatch	Appendix A; A.10.3.6 and A.10.3.7	A.10-3	Structural	loads.	Low	in the applicable design standards.	factors if not applicable.
				, in the second			The load factors on this page appear to be those from EM 1110		Load factors do not appear to	
							2-2104 (2003) rather than EM 1110-2-2104 (2016). The 2016		match those from the document	
							document is the version referenced on line 33 of page A.4-3		identified as the applicable design	Consider revising load factors to be consisten
2	Todd Schellhase	Structural	Black & Veatch	Appendix A, A.10.4.4-8	A.10-5	Structural	section A.4.4.5 Structural Design Criteria.	Low	criteria.	with selected design criteria.
									Consider including utility	
									stakeholders (Florida Power &	
									Light, Glades Electric Cooperative	
									and Florida Gas Transmision Co.)	
_							Appendix A Subsection A11.4 Utilities. No mention of		early in the design to avoid	1
3	Heriberto Torres	Construction	Black & Veatch	Appendix A, A3, A11	A.11-2	Construction	coordination with utility (water or power) for relocations	Low	schedule conflicts and delays.	Address early in PED.
									Not sure if they are trying to refer	
									to artesian conditions at these	
									shallow surfaces? the whole aquife	r
							Appendix A, ANNEX B-1, Table 2A, Shallow and deep zone of PZ	z	system after installing PZ should be	
4	Amr Ewais	Geotechnical	Black & Veatch	Appendix A, ANNEX B-1		Geotechnical	levels not discussed in the report.	Low	discussed after borings	Provide more details in PED.
							·			
							Appendix A, ANNEX B-1, Permeability tests reports not		Consider the results in the report to	
							provided,		better estimate the soil properties	
							Triaxial tests were not discussed nor analyzed in P-Q space for		of the embankment rather based	
5	Amr Ewais	Geotechnical	Black & Veatch	Appendix A, ANNEX B-1		Geotechnical	determination of soil strength	Low	on judgment.	Provide more details in PED.
							Recommend adding dimensions details for all features			
							mentioned including the 500 ft wide strip on the cross section			
							in Figure A-8-2. Recommend referencing the figure within the		To improve overall project	
6	Amr Ewais	Geotechnical	Black & Veatch	Appendix A, A.8.2.1, A.8.2.2	A.8-1	Geotechnical	text, you can use call out to increase scale for specific parts.	Low	understanding and visualization.	Provide more details in PED.
							North and south sections for west cells not mentioned,		To improve everall prefert	
_	Amr Funis	Cootoobaical	Diook 9 Vaatala	Annondiy A A S 2 2	A 9 2	Contool	•	1000	To improve overall project	Modifytoyt
	7 Amr Ewais	Geotechnical	Black & Veatch	Appendix A, A.8.3.2	A.8-3	Geotechnical	recommend commenting on them	Low	understanding and visualization.	Modify text.
							Recommend explaining/discussing in more details the rapid-		To improve the understanding of	
							draw down method and boundary conditions, in this section or	.]	the method and boundary	
c	Amr Ewais	Geotechnical	Black & Veatch	Appendix A, A.8.3.2	A.8-3	Geotechnical	in A.8.7.2.	Low	conditions utilized.	Modify text.
	AUII FANGIS	Geotechnical	DIACK & VEGICII	Αμμετιαίλ Α, Α.ο.3.2	M.0-3	Georgeningal	III 73.0.7.2.	LOW	Recommend revising this table to	ividuity text.
					A.8-6 /( <b>A.8-7 in</b>		Recommend changing FOS of Maximum surcharge pool 1.4 not	,	be in compliance with EM 1110-2-	
c	Amr Ewais	Geotechnical	Black & Veatch	Appendix A, A.8.4.2	revised version)	Geotechnical	1.3 as per EM 1110-2-1902	Low	1902 guidance.	Modify text.
	AUII FANGIS	Geotechnical	DIACK & VEGICII	Αμμετιαίλ Α, Α.ο.4.2	A.8-6 /(A.8-7 in	Georganiilai	Suggest adding the recommended factor of safety against	LOW	Comparison to the FOS for uplift	ividuity text.
10	Amr Fwais	Geotechnical	Black & Veatch	Appendix A, A.8.4.2	revised version)	Geotechnical	uplift/piping	Low	used referenced later in the text	Include discussion in text.
10	Amr Ewais	Geoleciiiicai	DIACK & VEALCH	Appelluix A, A.o.4.2	revised version)	Geotechnical	ս <b>ի</b> ում իլիու <u></u>	LOW	useu referenceu later ili tile text	וווכועעב עוטכעטטוטוו ווו נפגנ.

				ber 11 through December 19						I
	Black & Veatch	Area(s) of	Reviewer					Significance		Suggested action to
No.	Reviewer Name	Experience	Agency	Report Section	Page #	Discipline	Comment	of Concern	Basis of Concern	remedy/resolve concern
							Referring to Section A.5.2, the water levels are not clear in the			
							referred section. Recommend adding a summary table that			
							include low, high, and mean water levels as standalone table		for better understanding the	
					A.8-6 / <b>(A.8-7 in</b>		and/or to Table A-8.3. Would the downstream water level at		boundary conditions and assure the	
1:	1 Amr Ewais	Geotechnical	Black & Veatch	Appendix A, A.8.4.3	revised version)	Geotechnical	dry season affect the analysis?	Low	worst case seniors are addressed	Provide more details in PED.
					A.8-7 (A.8-8 in		Recommend replacing "SPT" by "field investigation" to provide			
12	2 Amr Ewais	Geotechnical	Black & Veatch	Appendix A, A.8.4.4	revised version)	Geotechnical	flexibility in the methods used for evaluation	Low	More accurate statement.	Modify text.
							Recommend discussing in detail the basis and parameters used			
							to develop the unsaturated permeability. Figures and			
1:	B Amr Ewais	Geotechnical	Black & Veatch	Appendix A, A.8.6	A.8-8	Geotechnical	references may be attached as an appendix.	Low	Not clear to approve.	Provide more details in PER.
1,	AIIII EWais	Geotechnical	Diack & Veater	Appendix A, A.S.O	7.0-0	Geotechnical	Table A.8-1, recommend reviewing the calculations for	LOW	Not clear to approve.	Trovide more details in rek.
					A.8-8 <b>(A.8-9 in</b>		obtaining the friction angle for Unit A as it has low unit weight,			
1,	4 Amr Ewais	Geotechnical	Black & Veatch	Appendix A, A.8.6	revised version)	Geotechnical	likely the angle of friction may be less for this layer.	Low	May affect Factor of safety	Check correlations and adjust if needed.
_	TAITE EWOIS	Geoteenmear	Black & Veater	/ ipperiality in the control of the		Geoteennear	men, the ungle of motion may be less for this tayen	2011	may an est race. S. sarce,	
									Please refer to United States	
									Bureau of Reclamation (USBR)	
									(2014), Design Standards No 13:	
							Table A.8-1, recommend reviewing the ansitropy ratios for		Embankment Dams. By Engomoen,	
					A.8-8 (A.8-9 in		stratified soils as per USBR 2014, the ratio should not be less		B., Witter, D. T., Knight, K., &	
15	Amr Ewais	Geotechnical	Black & Veatch	Appendix A, A.8.6	revised version)	Geotechnical	than 10	Low	Luebke, T. A.	Address in PED.
							Recommended for all sections, to provide table to summarize,			
					A.8-9/(A.8-10 in		low, high and long-term water levels upstream and		Better understanding the most	
10	Amr Ewais	Geotechnical	Black & Veatch	Appendix A, A.8.7.2	revised version)	Geotechnical	downstream and maximum height of embankment.	Low	critical conditions for analysis.	Provide more details in PED.
					A.8-9/(A.8-10 in		Recommend mentioning the factor of safety of 3.0 is for			
1	7 Amr Ewais	Geotechnical	Black & Veatch	Appendix A, A.8.7.2	revised version)	Geotechnical	?(i.e., piping and uplift)	Low	Not clear	Add text.
							" Results show water pressures in			
							the embankment soils will dissipate within 24 hours of such an			
					A.8-10/ (A.8-11 in		event" Recommend explaining whether the dissipation in		Provides a better understanding of	
18	8 Amr Ewais	Geotechnical	Black & Veatch	Appendix A, A.8.7.2	revised version)	Geotechnical	water pressure is due to assigned boundary conditions or not?	Low	the analysis.	Add text.
1							Table A.8-2, recommend checking the critical gradient			
			DI 1 0 1 1		A.8-10/ (A.8-11 in		equation, also the values are not correct based on the unit		Inaccurate exit gradient information	
19	Amr Ewais	Geotechnical	Black & Veatch	Appendix A, A.8.7.2	revised version)	Geotechnical	weight provided in Table A.8-1	Low	on table.	Check and modify table as needed.
1					A.8-10/ (A.8- 11/12 in revised		Table A.8-3, Recommend explaining (1) and (2) in the footnote		Provides a better understanding of	
20	Amr Fusic	Geotechnical	Dlack & Vesteb	Annondiy A A 9.7.2	version)	Cootoobnical	of the table as well as , add water level up/downstream		the analysis.	Madifytable
20	Amr Ewais	Geotechnicai	Black & Veatch	Appendix A, A.8.7.2	version)	Geotechnical	of the table as well as , add water level up/downstream	Low	Recommend adding boundary	Modify table.
									conditions, it should not affect the	
									results if added correctly. A	
									comparison betwen adding and	
					(A.8-10 in revised		It is recommended to remove the added comment about		removing the boundary conditions	
2.	1 Amr Ewais	Geotechnical	Black & Veatch	Appendix A, A.8.7.2	version)	Geotechnical	boundary conditions	Low		Check and modify; address in PED.
2.		Costecimical	District Venter		35.5.5.7	Sectioninous	1		There are many factors can affect	7, 333, 335, 335, 335, 335, 335, 335, 33
1									the exit gradients other than the	
1									mentioned reason. The sections	
1									have different waterlevel,	
1									dimenrions and configurations,	
1							It is recommended to remove the added comment about exit		which likely haveing larger affect on	
					(A.8-10 in revised		gradient. and mention the location at which the exit gradiend		the the exit gradient compared to	
22	2 Amr Ewais	Geotechnical	Black & Veatch	Appendix A, A.8.7.2	version)	Geotechnical	were estimated	Low		Check and modify, and Address in PED.
-	+			· · · · · · · · · · · · · · · · · · ·	<del></del>	*	<del></del>		+	· · · · · · · · · · · · · · · · · · ·

Comment	Black & Veatch	Area(s) of	Reviewer	per 11 through December 19				Significance		Suggested action to
No.	Reviewer Name	Experience	Agency	Report Section	Page #	Discipline	Comment		Basis of Concern	remedy/resolve concern
1101	neviewer runne	Experience	Agency	Report Section	i age π	Disciplifie	Comment	or concern	Recommend revising this table to	remedy, resolve concern
					A.8-11/ (A.8-13 in		Table A.8-4, change FOS from 1.3 to 1.4 for Steady State		be in compliance with EM 1110-2-	
2	3 Amr Ewais	Geotechnical	Black & Veatch	Appendix A, A.8.8.3		Geotechnical	Seepage with PMF/PMP Pool	Low	1902 guidance.	Modify text.
				,	·					,
					A.8-12 / <b>(A.8-</b>		Table A.8-5 to A.8-7, the PMP pool were not included in the			
					14/15 in revised		sensitivity analysis. Recommended either adding or explaining		Clarify why the identified condition	
2.	4 Amr Ewais	Geotechnical	Black & Veatch	Appendix A, A.8.8.3	version)	Geotechnical	why not being investigated	Low	is not addressed.	Modify text.
									Accounting for the settlement of	
					A.8-13 / ( <b>A.8-17</b>		Recommend add statement that organic layers should be		the organic layer does not exclude internal erosion nor slope failure	
2	5 Amr Ewais	Geotechnical	Black & Veatch	Appendix A, A.8.12	in revised version)	Geotechnical	removed to prevent excessive settlement and internal erosion.	Low	concerns	Modify text.
2.	JAIIII LWais	Geotechnical	Diack & Veateri	Appendix A, A.S.12	III Teviseu versionj	Geotecinical	Figure A.8-7, Recommend changing the color of one of the	LOW	Concerns	INIOUTY LEXT.
2	6 Amr Ewais	Geotechnical	Black & Veatch	Appendix A,		Geotechnical	boundary conditions.	Low	The current format is unclear.	Modify figure.
		- Cottoniii dai	Diddit of Federic	, ppendix, i		- Cotton mou				incom, ngan er
							Add sizing and location details to 4160V MCC similar to the			
2	7 Joe Santogatta	Electrical	Black & Veatch	Appendix A	A.13-3	Electrical	480V switchboard and panel.	Low	Provide clarification of design data.	Modify text.
							Add sizing and location details to 4160V MCC similar to the			
2	8 Joe Santogatta	Electrical	Black & Veatch	Appendix A	A.13-6	Electrical	480V switchboard and panel.	Low	Provide clarification of design data.	Modify text.
_							Add main breaker to 480V switchgear or remove 'yes' from			
2:	9 Joe Santogatta	Electrical	Black & Veatch	Appendix A	A.13-6	Electrical	description	Low	Provide clarification of design data.	Modify text.
3	0 Joe Santogatta	Electrical	Black & Veatch	Appendix A	A.13-6	Electrical	Add generator sizing data.	Low	Provide clarification of design data.	Address in PED.
				100					Ţ	
							Consider Aluminum conduit instead of RGS for any caustic			
3	1 Joe Santogatta	Electrical	Black & Veatch	Appendix A	A.13-8 - A13-9	Electrical	areas or exposure to coastal conditions	Low	Suggested Alternative to standard.	Address in PED.
_		Environmental/					Preferred range of Lake O water levels stated as "12.5 to 15.5		Clarify inconsistency of referenced	A 115
3	2 Kevin Shelton	Ecological	Black & Veatch	Annex A §7.3	22	Environmental	feet", yet in Section 7.1 it is described as "11.5 to 15.5 feet."	Low	data.	Modify text.
		Environmental/					Provide justification to support the statement of unlikely			
2	3 Kevin Shelton	Ecological	Black & Veatch	Annex A §7.3.2.1	23	Environmental	presence within the project area.	Low	Supporting information	Modify text.
3.	J Reviii Sileitoii	LCOTOBICAT	DIGCK & VEGICII	7 IIIICA A 37.3.2.1	23	Liviloiiileiitai	presence within the project area.	LOW	Accuracy of information and	Triodily text.
									potential for mortalities could	Suggest "primarily" be used rather than
		Environmental/							exists if other sites are not	"exclusively" and extend surveys and timing
3-	4 Kevin Shelton	Ecological	Black & Veatch	Annex A §7.3.4.1	24	Environmental	"Nesting occurs exclusively in cabbage palms" is incorrect.	Low	surveyed, prior to clearing.	of clearing activities to include all trees.
		Environmental/					Description of proposed vegetation benefits within Lake O			
3.	5 Kevin Shelton	Ecological	Black & Veatch	Annex A §7.3.10.2	30	Environmental	seem to be questioned in this section.		Consistency and clarity	Modify text.
							Statement "particularly by reducing the frequency of extreme			
		Environmental/					low lake stages." contradicts Table 5 showing an increase in	_	Ensure the accuracy of information	AA IIG
3	6 Kevin Shelton	Ecological	Black & Veatch	Annex A §7.3.12	31	Environmental	the frequency.	Low	being stated.	Modify text.
		Environment t - 1/					Coographic connection between CFA least of account in			Add a decoriation of the true CEA area.
3	7 Kovin Shalton	Environmental/	Plack 9 Vastal	Annex A §7.3.14.2	24	Environmontal	Geographic connection between CFA loss and compensation is		Clarity	Add a description of the two CFAs proximity
3	7 Kevin Shelton	Ecological	Black & Veatch	AIIIIEX A Y1.3.14.2	34	Environmental	not clearly described.  Avoidance buffers are suggested to reduce impacts to	Low	Clarity	to the Lake O improvements.
		Environmental/					bonneted bat roosts. It is not clear how this would be			
2:	8 Kevin Shelton	Ecological	Black & Veatch	Annex A §9 (1.)	47	Environmental	accomplished.	Low	Clarity	Modify text.
	O NOVIII SHORE	LeoloPical	Didek & Veater	J (2.7)	7'	vii omiliciitai	assempliation:	LUVV	Ciarity	

	Black & Veatch	Area(s) of	Reviewer	ber 11 through December 19				Significance		Suggested action to
No.	Reviewer Name	Experience	Agency	Report Section	Page #	Discipline	Comment	of Concern	Basis of Concern	remedy/resolve concern
140.	neviewer rame	Experience	Agency	Report Section	Page following the	•	Worksheet is incorrectly described as "Wood Stork Biomass	or concern	Dasis of Concern	Worksheet should be described as "Wood
		Environmental/			Appendix B Tab	-	Assessment" rather than "Wood Stork Prey Biomass			Stork Prey Biomass Assessment" not "Wood
30	9 Kevin Shelton	Ecological	Black & Veatch	Annex A Appendix B	sheet.	Environmental	Assessment"	Low	Clarity and accuracy	Stork Biomass Assessment"
	S REVIII SHEROII	Ecological	Black & Veater	Amex A Appendix B	Page following the		7 to Second Time	LOW	ciarrey and accuracy	Stork Biomass / issessment
		Environmental/			Appendix B Tab		Unused rows in the table may be confused for missing or			
40	0 Kevin Shelton	Ecological	Black & Veatch	Annex A Appendix B	sheet.	Environmental	incomplete data.	Low	Clarity	Remove or hide unused rows
	Nevin oneiton	Environmental/	Didok & Featon	rument ippendix 5		2		2011	Ciarrey	Nemove of mac anasca rems
41	1 Kevin Shelton	Ecological	Black & Veatch	Appendix C.3 §C.3.2.2	C.3-6	Environmental	Consider describing how the project complies with the EO.	Low	Clarity	Modify text.
		Environmental/		P.P. S.	5.5 5		This section appears incomplete or mixed between EO			
42	2 Kevin Shelton	Ecological	Black & Veatch	Appendix C.3 §C.3.2.7	C.3-7	Environmental	directives.	Low	Clarity	Modify text.
		Environmental/		The state of the s						
43	3 Kevin Shelton	Ecological	Black & Veatch	Appendix C.3 §C.3.2.11	C.3-8	Environmental	Consider describing how the project complies with the EO.	Low	Clarity	Modify text.
		Environmental/						-	7	,
44	4 Kevin Shelton	Ecological	Black & Veatch	Appendix C.3 §C.3.4	C.3-9 line 39	Environmental	Word "insufficient" should probably be "in sufficient"	Low	Two different meanings	Modify text.
		Environmental/		<u> </u>					1	·
45	5 Kevin Shelton	Ecological	Black & Veatch	Appendix C.3 General		Environmental	Acronym definitions are suggested throughout the document.	Low	Clarity	Modify text.
		_							,	
							Is there a reason that average values were presented as the			
							only model output? The model provides daily output (which			
		Surface water quality					was aggregated to annual). More insight could be provided			
		and water quality					with more detailed analysis and data presentation (e.g. box			Additional analysis and presentation of
46	6 Drew Ackerman	modeling	Black & Veatch	Annex I	I-2	Water Quality	and whisker plots of loads).	Low	Clarity and accuracy	annual loads is needed
						·				
							The concentrations applied to the loads into the reservoirs are			
							unclear. It seems like these are the concentrations:			
							Lake 40ug/L (from TMDL) to 100 ug/L (from Upper Kissimmee)			
							Rainfall 10 ug/L			
							Dry deposition 18 mg/m2/yr			
							A clearer description (or a figure) of the concentration data an			
		Surface water quality					inputs would be helpful. Section I.1.1 is worded awkwardly.			
		and water quality					How the sensitivity concentrations were applied is not readily			More detail in section I.1.1 and better
47	7 Drew Ackerman	modeling	Black & Veatch	Annex I	I-2	Water Quality	clear in Section I.2	Low	Clarity	organization of section I.2
		Surface water quality				·				
		and water quality					The atmospheric deposition of phosphorus doesn't track with			
48	8 Drew Ackerman	modeling	Black & Veatch	Annex I	1-4	Water Quality	the reservior area like rainfall does.	Low	Accuracy	Check atmospheric deposition calculations.
		Surface water quality					Figure I-1 in the Alt 2 East West and Alt 3 South, it appears that	t		
		and water quality					thre is a fourth source of water with a value of zero. I'm			Adding a table of water loading into each
49	9 Drew Ackerman	modeling	Black & Veatch	Annex I	I-3	Water Quality	unclear on what that may be.	Low	Clarity and accuracy	reservoir would be helpful
		Surface water quality								
		and water quality					Does Figure I-5 show loads into Lake Okeechobee? It's unclear			Revise Figure I-1 and the last paragraphs on
50	0 Drew Ackerman	modeling	Black & Veatch	Annex I	1-3	Water Quality	on what that is showing	Low	Clarity	page I-3
							The perimeter dam and an interior divider average heights are			
							listed as approximately 32 ft and 33 ft above the ground,		Current geometry needs to be	
							respectively. The perimeter dam is currently 6 feet higher than		reflected in report (typical for all	
51	1 Jeff Beriswill	Dams/ Geotechnical	Black & Veatch	Main Text, ES.6	ES-4	Geotechnical	the interior divider without the wave wall.	Low	sections of report)	Revise text.
							Future Without Project cutback total is less rather than more			
							than the reservoir (600 ac-ft vs. 755 ac-ft). It is unclear how this	s		
							is consistent with the statement in ES.14 on page ES-16: " the			
							Recommended Plan reduces the severity and frequency of			
							water shortages and reduces the volume of water shortage			
							cutbacks when compared to the Future Without Project (when		Result is counter to being an	Clarify how project is a benefit in Section
52	2 Jeff Beriswill	Dams/ Geotechnical	Black & Veatch	Main Text, ES.6.5, Table ES.6	ES-10	Geotechnical	simulated with LOSOM)"	Low	expected benefit over no reservoi	1 - 1
							· ·			Consider re-evaluating the division of the
							Several of the 7 proposed major construction contracts are			project work activities as the design
							dependent/interconnected with other activities (ex. Reservoir		Increases risks of claims from	progresses from an interference and risk
53	3 Jeff Beriswill	Dams/ Geotechnical	Black & Veatch	Appendix A, A.3.2	A.3-1	Geotechnical	Dam Foundation and Reservoir Earthwork).	Moderate	contractors.	perspective.
	1	,			1	1			<u> </u>	p reserve

O 100 100 C 10	ke Okeechobee Section 203 Government Agency Review - Black & Veatch - December 11 through December 19  omment Black & Veatch Area(s) of Reviewer Suggested action to											
		Area(s) of	Reviewer					Significance		Suggested action to		
lo. R	Reviewer Name	Experience	Agency	Report Section	Page #	Discipline	Comment	of Concern	Basis of Concern	remedy/resolve concern		
										In PED consider longer design life of features		
									Functionally, a major project such	that cannot be readily accessed post-		
									as LOCAR is expected to last	construction (ex. perimeter dam		
54 J	Jeff Beriswill	Dams/ Geotechnical	Black & Veatch	Appendix A, A.4.2	A.4-1	Geotechnical	The project design life is listed as 50 years.	Moderate	essentially indefinitely.	components/control structures).		
									Difficult to orient applicable			
	Leff Deview III	Dame / Cartada insinal	District O Marchala	Annual div A. Annual B. 2	F:- A O O A	Castadadadad	Describe the observable leasting of design continue	1	locations for individual design	Add the leasting along to account		
55 J.	Jeff Beriswill	Dams/ Geotechnical	Black & Veatch	Appendix A, Annex B-2	Fig. A.8-2.A	Geotechnical	Provide site plan with locations of design sections.	Low	sections.	Add site location plan to annex.		
							No hydraulic conductivity (k) values provided on drawing for		Difficult to evaluate seenage result:	s Add k to properties table for all seepage		
56 J	Jeff Beriswill	Dams/ Geotechnical	Black & Veatch	Appendix A, Annex B-2	Fig. A.8.7.1	Geotechnical	site soils.	Low	without k.	results figures.		
							Soil strata colors in table key cannot be seen on cross section		Foundation soil strata are difficult	Revise figure so soil strata can be seen on the		
57 Je	Jeff Beriswill	Dams/ Geotechnical	Black & Veatch	Appendix A, Annex B-2	Fig. A.8.7.1	Geotechnical	due to elevation head color contours.	Low	to follow.	cross section.		
									Implies that results of the Phase 2	Update the section (and Table A.7.2) to clarif		
							The section discusses only Phase 1 of the JTech investiggation,		•	that both investigation phases are shown in		
							while Annex B-1 provides the summary report for both		may influence the geotechnical	the report and included in the design strata		
58 1	Jeff Beriswill	Dams/ Geotechnical	Black & Veatch	Appendix A, A.7.2	A.7-2	Geotechnical	investigation phases.	Moderate	evaluations.	locations and engineering properties.		
38 16	Jen Benswiii	Dams/ Geoteennear	Diack & Veater	Appendix A, A.7.2	A.7-2	Geotecinical	investigation phases.	Wioderate	evaluations.	locations and engineering properties.		
59 J	leff Beriswill	Dams/ Geotechnical	Black & Veatch	Appendix A, A.7.3	A.7-5	Geotechnical	The generalized soil profile does not address the 5' to 15' thick layer of very loose silty to clayey sand/ very soft sandy clay to clay in the depth range of 27' to 47' noted in the geotechnical report in Annex B-1.	High	A consistent very loose/very soft clayey soil may influence the embankment stability and seepage performance.	Note the presence of the layer and consider in design analyses.		
60 F	Renee Murch	H&H, Groundwater	Black & Veatch	A.05, Hydrologic Design	A.5-2	Hydraulic	The original Design Case 2 used DCM-2 rainfall and it was changed to NOAA Atlas 14 in the latest revision. Altas 14 rainfall is a lower rainfall total and therefore less conservative. The same design case uses DCM-2 overwater wind speed. It is not clear why Atlas 14 rainfall was selected for use instead of DCM-2. Please consider clarification.	Low-moderate	The change in the design to a lower design rainfall results in a less conservative design.	Please clarify in the text why NOAA Altas 14 rainfall was selected for use over DCM-2. Please cite any guidance used to make this decision.		
	Terree maren	Train, Gramanates	Didok & Vedeon	7.100, 1.74.0.08.0 2008.1	, 2	, a. a ae	Tables A.5-3 and A.5-4. Although not essential, it would be					
							helpful to see fetch length added (new column) to the table to		Validation of Zeider Zee equation	Please consider adding fetch length to the		
61 R	Renee Murch	H&H, Groundwater	Black & Veatch	A.05, Hydrologic Design	A.5-8	Hydraulic	help make the calculations reproducable.	Low	calculations.	tables.		
							The Interior Top of Bank of Elevation of Perimeter Dam Crest is		Embankment crest elevation is not	Correct table label and storage volume		
62 Je	Jeff Beriswill	Dams/ Geotechnical	Black & Veatch	Appendix A, A.11, Table A.11-1	A.11-1	Civil	listed as 66' rather than 72'.	Low	consistent with current design.	calculation.		
							It may be helpful to show the radials for the west cell as well as		Provides detail on how fetch length			
63 R	Renee Murch	H&H, Groundwater	Black & Veatch	Appendix A, Annex A-2.2, Section 1.2.3	Page 6 of 24	Н&Н	the east cell on Figure 1-5 (for completeness)	Low	for the west cell was determined.	Revise Figure 1-5		
							Canaidan amalainina urbu Atlan 14 uninfall uran urand instand of		Alter 14 mainfall in land as more motives	Add text in the section to provide additional		
64 6	Panaa Murah	USU Groundwater	Black & Veatch	Annondix A Annox A-2.2 Section 2.2	Dago 9 of 24	П6.П	Consider explaining why Atlas 14 rainfall was used instead of	Low-moderate	than DCM-2 (10.9" versus 12")	clarity.		
64 R	Renee Murch	H&H, Groundwater	piack & veatch	Appendix A, Annex A-2.2, Section 2.2	rage 8 01 24	H&H	DCM-2	Low-moderate	unan DCIVI-2 (10.9 Versus 12 )	Clarity.		
							The polygon(s) in Figure 6 that show the HEC-RAS model domain need more explaination to indicate why the domain consists of 2 polygons. The 2-D flow areas are later discussed in Section 4.3, but please consider discussing them when the		Clarification of HEC-RAS model			
	Renee Murch	H&H, Groundwater	Black & Veatch	Appendix A, Annex A-2.7, Section 4.1	Page 9 of 46	н&н	figure is introduced in order to minimize confusion.	Moderate	domain and domain features	Revise Figure 6 or modify the text.		

	Black & Veatch	Area(s) of	Reviewer	ber 11 through December 19				Significance		Suggested action to
	Reviewer Name	Experience	Agency	Report Section	Page #	Discipline		of Concern	Basis of Concern	remedy/resolve concern
				nopoli occilon	i age ii	2.00.p.me	Please consider noting if model sensitivity to the weir			
							coefficient was evaluated. If sensitivity was evaluated, were			
							the inundation mapping results sensitive to the weir			Add text to this section or add a section to
							coefficient? If sensitivity was not evaluated, will it be		Sensitivity of overall inundation	discuss model sensitivity to various
66	Renee Murch	H&H, Groundwater	Black & Veatch	Appendix A, Annex A-2.7, Section 4.3	Page 12 of 46	н&н	evaluated?	Moderate	results to model parameterization	parameters.
							Consider presenting time series graphs, particularly for C-41A		Model results should generally be	Add time series plots and discussion in
6/	Renee Murch	H&H, Groundwater	Black & Veatch	Appendix A, Annex A-2.7, Section 5	Page 19 of 46	H&H	flow and stage at selected locations to examine conveyance.	Moderate	examined temporally and spatially.  Sensitivity of model results to	Section 5
							Please consider adding a section to discuss model sensitivity to		model conceptualization and	
							parameterization (weir coefficient) and the location of the 2-D		parameterization can introduce	
68	Renee Murch	H&H, Groundwater+B	Black & Veatch	Appendix A, Annex A-2.7, General	N/A	н&н	flow areas.	Low-moderate	additional uncertainty in results.	Add text discussion.
		,			,		Please clarify the position of the divider dam structure (DDS-1)		,	
							during each filling operation. Item 9 on page C-22 specifies the			
							operations of DDS-1 for normal operations and dewatering and			
							maintenance, but the position of DDS-1 during filling is not		Additional operational detail for	
69	Renee Murch	H&H, Groundwater	Black & Veatch	Annex C	C-21	н&н	specified.	Moderate	reservoir filling needed.	Add text discussion in this section.
									The model is uncalibrated and	
							Please discuss how the hydrogeological parameters compare to		highly unconstrained. Adding	
70	Danaa Muush	IIOII Casuaduataa	Black & Veatch	Annandiu A. Annau A. OO	403	Casusdoustan	the studies or models of others in the region to add defensibility.	Low-moderate	discussion will strengthen	Add text discussion.
70	Renee Murch	H&H, Groundwater	Black & Veatch	Appendix A, Annex A.09	A.9-3	Groundwater	detensionity.	Low-moderate	If Kh values have a large range, this	
									can lead to a high degree of	
							Consider adding the min and max Kh and min and max		uncertainty in model	
							thickness to Table A.9-1 to bracket the uncertainty in Kh and		parameterization and therefore	
71	Renee Murch	H&H, Groundwater	Black & Veatch	Appendix A, Annex A.09	A.9-4	Groundwater	layer thickness	Moderate-high	seepage estimates.	Modify table.
									Uncertainty in model	
									parameterization can produce	
72	Renee Murch	H&H, Groundwater	Black & Veatch	Appendix A, Annex A.09	A.9-4	Groundwater	Consider noting how Kh/Kv was determined or assumed.	Moderate-high	uncertainty in seepage estimates.	Add discussion.
							The Levis of Kindings of Basic CMANA delicer and an extension of the			
							The Lower Kissimmee Basin GW Model is mentioned as another GW model in the area. How does the parameterization			
							of the surficial in that model compare to this model			
							parameterization? Although this effort involves several layers			
							and the Kissimmee Basin GW model simulated the surficial as a		Uncertainty in model	
							single layer, a composite Kh can be calculated for this effort to		parameterization can produce	
73	Renee Murch	H&H, Groundwater	Black & Veatch	Appendix A, Annex A.09	A.9-10	Groundwater	compare to the previous study.	Moderate	uncertainty in seepage estimates.	Add discussion.
							There should be a model ET zone within the LOCAR footprint to			
							represent open water. How was the ET package of the		The model should be	
							MODFLOW model parameterized to reflect the open water		conceptualized to represent the ET	Add discussion and above a MODELOW ET
							surface of the LOCAR West and East Cells? Figure A.9-10 shows that the ET zone for the LOCAR footprint is low drainage		from the LOCAR footprint at open water rates, which exceed	Add discussion and change MODFLOW ET package. If the ET package is not changed,
74	Renee Murch	H&H, Groundwater	Black & Veatch	Appendix A, Annex A.09	A.9-12, 13	Groundwater	pastures with a small amount of undeveloped wetlands.	Moderate-high	•	discuss model sensitivity to ET package.
, ,	Reflectiviates	riari, diodilawater	Diack & Veater	Appendix A, Annex A.03	A.J-12, 13	Groundwater	The flux entering the drain boundary conditions (representing	Woderate-High	reference L1.	discuss model sensitivity to E1 package.
							farm canals) should be evaluated for the various scenarios. The			
							current sensitivity analysis looks at the wet season. During the			
							dry season, the head gradient between the aquifer and the		Model sensitivity to drain	
							canals may be significantly different than the wet season		parameterization can result in a	
							gradient. Please consider adding this evaluation in future		high degree of uncertainty of	Add farm canal property sensitivity analysis
75	Renee Murch	H&H, Groundwater	Black & Veatch	Appendix A, Annex A.09, A.9.3.4	A.9-12, 13	Groundwater	efforts.	moderate-high	results.	for dry season model.
							Will Alternative 1 in the main report be modified to reflect the			
							updated design with the ecologically sensitive area removed?			
							The text cites the original NFSL and average storage depths, which are not consistent with the current design. This may add			
							confusion if a reader skims the main report and no annex			
							documents. A reference to Section 6.1.1 of the report is		Reservoir footprint, NFSL, and othe	,
	1	1	1					1	The state of the s	
							recommended to be added with text describing the refinement		design elements have been	Revise this section and other sections in the

	• •	Reviewer Agency	Report Section	Page #	Discipline		Significance of Concern		Suggested action to remedy/resolve concern
eviewer Name	Experience	Agency	Report Section	Page #	Discipline	I Commont	Of Concern	Rasis of Concern	
					Discipline	Comment	or concern	Busis of Concern	remedy/resolve concern
						According to Table 4.5, the FWOL simulation reduces the			
						According to Table 4-5, the FWOL simulation reduces the cutback total the most and also results in the lowest frequency			
						of cutback, severity score, and number of water years with at			
						least 1 cutback. Although the ECB is used as a baseline for			
						comparison to the alternatives, text should be added to discuss			
						why the FWOL is less preferable than one of the alternatives		Establishment of increase in	
						since its performance is superior for water supply in LOSA		availability of water supply to	
nee Murch	H&H, Groundwater	Black & Veatch	Main Report	4-7	н&н	compared to the alternatives.	Moderate		Add text as needed.
nee maren	riari, di danawater	Black & Veater	I I I I I I I I I I I I I I I I I I I		TIQIT		····ouc··utc	Chinema regar asers or 2007.	The text as needed.
								In this section there should be	
riberto Torres	Construction	Black & Veatch	Annex C, C21	C-29	Construction	There are no interim operations during construction.			Add text as needed.
						Section 4.2 states that DCM-2 recommends the use of ACES for			
						wave runup and overtopping, yet EurOtop was used. It would			
						be nice to see how the ACES methodology compares to the			
						EurOtop results (similar to what was done in Section 3.5). Was			
nee Murch	H&H, Groundwater	Black & Veatch	Appendix A, Annex A-2.2, Section 4.2	18	н&н	this considered?	Low-Moderate	12/18/023	Add text and analysis as needed.
								If concrete piles are to be driven for	
								new bridges a complete boring log	
								will be necesary to avoid delays and	
								minimize the posibility of future	
riberto Torres	Construction	Black & Veatch	Appendix A Annex B-1	25	Construction	Need to include geotechnical borings at all bridge locations.	Medium	claims.	Address in PED
ry Hull	H&H, Coastal	Black & Veatch	Appendix A.5.2.1	A.5.1	н&н	Rows 23-29 are difficult to follow.	Low	Clarification	Provide a storm hyetograph.
ne	iee Murch	iee Murch H&H, Groundwater	nee Murch H&H, Groundwater Black & Veatch	iee Murch H&H, Groundwater Black & Veatch Appendix A, Annex A-2.2, Section 4.2	iee Murch H&H, Groundwater Black & Veatch Appendix A, Annex A-2.2, Section 4.2 18	nee Murch H&H, Groundwater Black & Veatch Appendix A, Annex A-2.2, Section 4.2 18 H&H	Section 4.2 states that DCM-2 recommends the use of ACES for wave runup and overtopping, yet EurOtop was used. It would be nice to see how the ACES methodology compares to the EurOtop results (similar to what was done in Section 3.5). Was this considered?	Black & Veatch  Annex C, C21  C29  Construction  There are no interim operations during construction.  Moderate  Section 4.2 states that DCM-2 recommends the use of ACES for wave rurup and overtopping, yet EurOtop was used. It would be nice to see how the ACES nethodology compares to the EurOrop results (similar to what was done in Section 3.5). Was this considered?  Low-Moderate	Section 4.2 states that DCM-2 recommends the use of ACES for wave runip and overlooping, yet EurOtop was used. It would be ince to see how the ACES methodology compares to the EurOtop results (similar to what was done in Section 3.5). Was this considered?  Low-Moderate 12/18/023  If concrete piles are to be driven for new bridges a complete boring log will be necessary to avoid delays and minimize the possibility of future

	Black & Veatch	Area(s) of	Reviewer	ber 11 through December 19				Significance		Suggested action to
	Reviewer Name			Dan ant Castian	D #	Discipline	Commont	_	Basis of Concern	
No.	Reviewer Name	Experience	Agency	Report Section	Page #	Discipline	Comment	of Concern	Basis of Concern	remedy/resolve concern
							Was the cumulative vol in Table 3 determined by integrating			
8	2 Terry Hull	H&H, Coastal	Black & Veatch	Appendix A Annex A-2.5	11	н&н	under the curves in Fig 3?	Low	Clarification	Modify text.
	2.7	11011 C+-1	Disal O. Vastala	Annex A-2.2	22		Table 4-4: How is probability determined?		Clarification	Modify text.
8	3 Terry Hull	H&H, Coastal	Black & Veatch	Allilex A-2.2	22	H&H	Table 4-4. How is probability determined?	Low	Clarification	Widdify text.
							Table 4-4: Was the cumulative overtopping volume estimated			
	4 Terry Hull	H&H, Coastal	Black & Veatch	Annex A-2.2	22	н&н	from the single wave volume, period, and storm duration?	Low	Clarification	Modify text.
8	5 Terry Hull	H&H, Coastal	Black & Veatch	Appendix A	A.12-25 line 20	Н&Н	Elevation should be NAVD88	Low	Clarification	Modify text.
	C. Tarana I I all	11011 C+-1	Disal O. Vastala	A man and it. A	A 4 C 4		Table A 1C 1. It is unclear if the claustians are NAVDOO		Clasification	NA o different
8	6 Terry Hull	H&H, Coastal	Black & Veatch	Appendix A	A.16-1	H&H	Table A.16-1: It is unclear if the elevations are NAVD88.  Convert NGVD29 datums to NAVD88 to maintain consistency	Low	Clarification	Modify text.
8	7 Jhon Arbelaez-Novak	Envionmental	Black & Veatch	Appendix C1	General	Environmental	throughout the document.	Low	Clarification	Modify text.
										,
									Different federal guidelines require	2
									varying study radiuses. An	
									explanation as to why this radius	
									was chosen would help prevent future questions/comments from	
									the Corps which may delay	
8	8 Jhon Arbelaez-Novak	Environmental	Black & Veatch	Appendix C1	86	Socioeconomics	Provide reasoning why a 2-mile study radius was used	High	schedules.	Modify text.
	o onominaciaez moran	2	Diddit of Federal			56616666116111165		8		
8	9 Jhon Arbelaez-Novak	Environmental	Black & Veatch	Appendix C1	102	Socioeconomics	Define "low income."	Low	Clarification	Modify text.
									Because the area is known to	
									contain tribal resources, consultations with the tribes is	
9	0 Jhon Arbelaez-Novak	Environmental	Black & Veatch	Appendix C1	105	Tribal Resources	Were tribal consultations performed?	Critical	necessary for the analysis.	If not done, need to address in PED
	o short Arbeidez Wovak	Liivii oiiiii ciitai	Black & Veater	преникет	103	Tribal Resources	Were tribul consultations performed.	Critical	necessary for the unarysis.	in not done, need to dddress in reb
									Mitigate environmental risks,	
							Include the completed or planned Phase I and Phase II		ensure compliance and reduce	
9	1 Eric Gates	Environmental	Black & Veatch	Annex G	G 97-100	Environmental	recommedations.	Moderate	liabilities.	Include in PED.
9	2 Terry Hull	H&H, Coastal	Black & Veatch	General		н&н	Consider Florida Flood Hub latest SLR projections.	Low	Clarification	Include in PED.
	, -	,					F 1,	10.11		
							Ann annual materials have the first of the second state of the sec		If atmost man the time in the line	
0	3 Terry Hull	H&H, Coastal	Black & Veatch	Annex A-2.7		н&н	Are canal gates that impede breach flow designed to withstand breach conditions?	Medium	If structures that impede breach flow fail, results could be worse.	Modify text. Include in PED if needed.
9.	5 Terry null	nan, coastai	black & veatch	Alliex A-2.7		ПОП	breach conditions:	ivieuluiii	now fail, results could be worse.	Widdify text. Include III FLD II needed.
							Will wave loads, including overtopping waves, on		Important loading conditions to be	
9.	4 Terry Hull	H&H, Coastal	Black & Veatch	General		н&н	infrastructure be condidered in the design?	Medium	considered.	Include in PED.

		Area(s) of	Reviewer	ber 11 through December 19				Significance		Suggested action to
	Reviewer Name	Experience	Agency	Report Section	Dago #	Discipline		of Concern	Basis of Concern	remedy/resolve concern
INU.	Reviewer Name	Experience	Agency	Report Section	Page #	Discipline	Consider adding a marker on the plot on Figures H-4 and H-5	or concern	basis of concern	Terriedy/Tesoive concern
							that corresponds to the tailwater level that exceeds the level at			
95	Bryce Weinand	Climate Change	Black & Veatch	Annex H	H-8 and H-9	Climate Change	which S-79 and S-80 discharge.	Low	Clarification	Modify figure.
	,,,,,,,,,,,,,,,,,,,,,,,,,,,,,,,,,,,,,,,						Line 3 of the text and Figure H-6 indicates Daytona Beach	-		, ,
							Shores, FL (ID 8721120) was chosen for the east shore of		Choosing a closer SLR recording	
							Florida. It seems that other NOAA Stations are closer to the St.		station may produce different	
							Lucie River inlet that may have SLR projections for climate		results that are more	
96	Bryce Weinand	Climate Change	Black & Veatch	Annex H	H-10	Climate Change	change.	Medium	representative for the inlet to S-80.	Include in PED.
							F: 11.44: 1:55: 11.1: 1.1			
0=	7. Davis a Maine and	Climata Chanas	Diagle 8 Magazah	Annex H	11.22	Climata Changa	Figure H-14 is difficult to interpret the annual and seasonal %	1	Clasification	Consider providing images in the figure zoomed into the Southeast US.
97	7 Bryce Weinand	Climate Change	Black & Veatch	Аппех п	H-22	Climate Change	change values for Florida and the project location.  Figure H-16 is difficult to interpret the seasonal projected	Low	Clarification	zoomed into the southeast os.
							change values for precipitation for Florida and the project			Consider providing images in the figure
98	B Bryce Weinand	Climate Change	Black & Veatch	Annex H	H-26	Climate Change	location.	Low	Clarification	zoomed into the Southeast US.
					11.2				Should the discussion of	
							The discussion on precipitation and temperature use the		precipitation and temperature be	
					Throughout		USGCRP Fourth Assessment from USGCRP. Recently the NCA5		updated with the NCA5	
99	Bryce Weinand	Climate Change	Black & Veatch	Annex H	Appendix H	Climate Change	was released.	Low	information?	Include in PED.
										Suggest correcting column corrections for
100	Kevin Shelton	Ecology	Black & Veatch	Annex B.2	B.3-19-21	Environmental	Table B.3-6: Several columns are shifted.	Low	Clarity	clarity.
404	1 1 1 1		51 1 6 14 1 1	A some and the C	0.05.07		Tables G.10 and G.11 reperesent the same data for SLE and CRE		el :	Suggest using the same table format for
101	1 Kevin Shelton	Ecology	Black & Veatch	Appendix G	G-26-27	Environmental	but in different formats	Low	Clarity	Tables G.10 and G.11 for clarity
102	2 Kevin Shelton	Ecology	Black & Veatch	Appendix G	G-29	Environmental	Table G-13 Title "Total Storage HUs" appears to be incorrect.	Low	Clarity	Remove "Storage"
102	Reviii Sileitoii	Leology	Diack & Veater	дрених с	0-25	Livironnientai	Table 6 13 Title Total Storage 1103 appears to be incorrect.	LOW	Ciarrey	Nemove Storage
103	3 Kevin Shelton	Ecology	Black & Veatch	Appendix G	G-28	Environmental	The FWO for the SLE appears to be the best option.	Low	Clarity	Suggest discussion of model results to include explanation regarding apparent best-case future performace without intervention over planned Alternatives. Alternatively correct the model and resultant calculations.
103	Neviii Sileitoii	LCOIOGY	Black & Veater	Арреник о	U-28	Liiviioiiiileiitai	The Two for the SEE appears to be the best option.	LOW	Ciailty	the moder and resultant calculations.
104	4 Jhon Arbelaez-Novak	Environmental	Black & Veatch	Appendix C2	Sections 2.4, 2.5, 2.6, 2.7, and other sections where impacts may occur	Environmental	List mitigation techniques that may be implemented if impacts are anticipated.	Moderate	Although BMP's and other actions are listed to minimize impacts, no mitigation strategies are provided were impacts are likely to occur.	Modify text.
105	5 Jhon Arbelaez-Novak	Environmental	Black & Veatch	Appendix C2	183	Environmental	Include long-term positive impacts.	Medium	Although short-term impacts are anticipated, the long-term impacts would provide a much greater benefit, such as an overall more stable water supply. See Section C2.17 for example on positive imapcts on overall aesthetic value created by the project.	Modify text.
103	J. J	Environmental	Diack & Veatell	ppca.x 02	103	- ivii oiiiiiciitai	mana tang tanin pastire impacts.	ivicululii	sacca s, the project	
106	5 Jhon Arbelaez-Novak	Environmental	Black & Veatch	Appendix C2	192	Cultural Resources	Provide expected completion date for cultural resource survey, and if available, preliminary findings.	Medium	This information would avoid futur comments for the Corps, which ma affect schedule.	
									Tribal consultation is required. As highlighted in Appendix C1, the are is well known to have been inhabited by native populations in	a  Address if tribal consultations have occurred,

	Black & Veatch	Area(s) of	Reviewer	ber 11 through December 19				Significance		Suggested action to
	Reviewer Name	Experience	Agency	Report Section	Page #	Discipline		of Concern	Basis of Concern	remedy/resolve concern
140.	Reviewer Harrie	LAPETICICE	Agency	Report Section	rage #	Discipilite	Comment	or concern	A more comprehensive set of	remedy/resolve concern
,									environmental considerations,	
,									including potential for adverse	
, I									impacts to water quality from	
, I							Page F-8, Line 3 – Environmental point value considered was		recreational activities, should be	
108	Dusty Miller	Environmental	Black & Veatch	Recreation (App F)	F-8	Recreation	based only on aesthetic considerations.	Low	include in the evaluation.	Address other environmental considerations.
1							Subsection F.3.5 may benefit from clearer wording and/or			
, I							more detailed explanation of how visitation was estimated and			
, I							why the method used is appropriate. Were established			
, I							methods such as those at these links considered?			
 							https://www.fs.usda.gov/pnw/pubs/pnw_gtr957.pdf,			
 							https://www.frpa.org/frpamainsite/calculator (specifically for			
,							FL), or direct comparison to a similar single park or other attraction in Florida that may have recreation use numbers		More accurate comparison of	
100	Dusty Miller	Environmental	Black & Veatch	Recreation (App F)		Recreation	available?	Medium	More accurate comparison of recreation area projected use.	Modify text.
109	Dusty Miller	Environmental	DIACK & VEALCII	Recreation (App 1)		Recreation	Table F-10 - Benefit to Cost Summary - does not appear to	Medium	recreation area projected use.	Woully text.
, I							account for the costs of the potential water pollution caused by		Clarify that the costs of the	
, I							recreational activities. It is unclear whether this is included in		potential water pollution caused b	y
, I							the "Land and Damages" item in the table and, if so, what		recreational activities were	
110	Dusty Miller	Environmental	Black & Veatch	Recreation (App F)		Recreation	method was used to estimate the amount.	Low	determined.	Modify text.
							Last sentence on the page, I believe "project" should be			
, I							changed to "projected". Additionaly, consider adding a			
 							statement to the paragraph on page H-33 that ties the NCA			
, I							analysis for annual and averages and extremes to Figure H-23			
111	Bryce Weinand	Climate Change	Black & Veatch	Annex H	H-33	Climate Change	and Figure H-24.	Low	Clarity	Modify text.
, I							The wait price for Cheet Billian annual to be consistently law.			
, I							The unit price for Sheet Piling appears to be consistently low throughout the budget. Unit prices on the order of \$70-\$90/sf			
112	Todd Bednar	Cost Estimator	Black & Veatch	Appendix B, Cost	172	Cost Estimate	are likely more accurate.	Medium	Budget increase	Re-visit the unit price.
	Todd Bedfiai	COSt Estimator	Diack & Veater	дрреник в, созс	172	Cost Estimate	The quantity of concrete shown in the detail level does not	Mediaiii	budget increase	Provide explanation for the difference in
113	Todd Bednar	Cost Estimator	Black & Veatch	Appendix B, Cost	173, 174	Cost Estimate	match the element level quantity shown in bold.	Medium	Clarification	quantities
							Although SFWMD is responsisble for providing lands, it is			4
, I							unclear what other parcels might be impacted and if the		Project Costs, Parcel availability,	Provide additional details regarding impacts
114	Dave Friesen	Real Estate	Black & Veatch	Appendix D.4.1	D5	Real Estate	amount set aside for costs would be sufficient.	Medium	and timeline	on adjacent parcels.
							The unit price concrete appears to be consistently at the low			
, I							end of the current cost range. More likely unit prices include:			
, I							Fdns-\$600-\$800/cy, Walls-\$800-\$1000/cy, Elevated Beams-			
115	Todd Bednar	Cost Estimator	Black & Veatch	Appendix B, Cost	Multiple	Cost Estimate	\$1000-\$1300/cy, SOG-\$600-\$800/cy.	Medium	Budget increase	Re-visit the unit prices.
, I							The last sentence indicates that Figure H-26 provides change in frequency of river flooiding for sites. Please provide additional			
, I					H-36, Section		analsyis here and explain how this relates to the project		Further clarification of what the	
116	Bryce Weinand	Climate Change	Black & Veatch	Annex H	H.5.2.4.1	Climate Change	location.	Low	Figure is showing is needed.	Modify text.
	Diyoc Wellialla	Chinate Change	Didek & Vedicii	, amen i	11.3.2.7.1	Cilliate Cilange	.5555.5	2000		
, I							The unit price for the ovhd bridge crane may be low. A recent			
 							vendor quote for a project in Miami indicates a more likely unit			
117	Todd Bednar	Cost Estimator	Black & Veatch	Appendix B, Cost	176	Cost Estimate	price to \$10,000-\$15,000/ton.	Low	Budget increase	Re-visit the unit prices.
 							The unit price for the fire equipment seems high. More likely			
118	Todd Bednar	Cost Estimator	Black & Veatch	Appendix B, Cost	196	Cost Estimate	unit prices are \$400-\$600/ea.	Low	Budget decrease	Re-visit the unit prices.
, '							Although SFWMD is responsible for providing lands, it is			Mara information regarding COM and invest
110	Dava Eriaaan	Dool Catata	Diagle 9 Magazak	Annondiy D 4 1	DE	Deel Catata	unclear what other parcels might be impacted and if the	Madium	Dudget ingrees	More information regarding SOW and impact
119	Dave Friesen	Real Estate	Black & Veatch	Appendix D.4.1	D5	Real Estate	amount set aside for costs will be sufficient.	Medium	Budget increase	to surrounding parcels
, '							The unit price for clearing and grubbing appears to be low. A			
120	Todd Bednar	Cost Estimator	Black & Veatch	Appendix B, Cost	210	Cost Estimate	more likely unit price is \$6,000-\$9,000/AC	Low	Budget increase	Re-visit the unit prices.
120		3030 2000110001	Diagn. & Vedicil	, pp	<sup>-</sup>	Cost Estimate	The unit price for silt fence seems low. Consider a unit price of			
i										

	Black & Veatch	Area(s) of	Reviewer	ber 11 through December 19				Significance		Suggested action to
	Reviewer Name	• •		Damant Castion	Daga #	Dissiplins	Commont		Basis of Concern	remedy/resolve concern
No.	Reviewer Name	Experience	Agency	Report Section	Page #	Discipline	Comment	of Concern	Basis of Concern	remedy/resolve concern
							The unit price for the soil-bentonite cutoff walls is at the low			
							end of the current cost range. A unit price to \$20-\$25/VSF is			
							considered more likely based on recent projects in Central			
122	2 Todd Bednar	Cost Estimator	Black & Veatch	Appendix B, Cost	211	Cost Estimate	Florida.	Medium	Budget increase	Re-visit the unit prices.
							All necessary access easements have not yet been identified			
							and/or acquired, which provides significant uncertainty to			Access easments need to be addressed to
12:	3 Dave Friesen	Real Estate	Black & Veatch	Appendix D.4.2	D5	Real Estate	costs and availability for acquisition.	Medium	Uncertain access easement costs	accurately determine cost impacts.
40.	4 - 110 1	0 . 5	81 1 8 1 1	Association B. Cont.	244		The Unit of Measure (UOM) for the soil-bentonite cutoff wall	1	LIONA's and also	Change the UOM for the soil-bentonite cutof
124	4 Todd Bednar	Cost Estimator	Black & Veatch	Appendix B, Cost	211	Cost Estimate	should be listed as vertical square feet (VSF).	Low	UOM is unclear	walls from SF to VSF
							Affect on Cultural Resources cannot yet be assessed.			
							Avoidance, mitigation, and minimization costs could be			
40.				Annual dis D 42	200		significant, as well as, potential adversarial positions by	1	Unavailability of impact and	Provide details relating to impacts and
125	5 Dave Friesen	Real Estate	Back & Veatch	Appendix D.13	D6	Real Estate	affected environmental, tribal, or other possible groups.	Low	response	response in text.
							The Sales Tax rate shown is 6%. The current tax rate for the			
126	6 Todd Bednar	Cost Estimator	Black & Veatch	Appendix B, Cost	165	Cost Estimate	project location is 7.5%.	Medium	Budget increase	Verify appropriate sales tax rate.
									If a new result have the new resulting the	
									If any such lands are required,	
40-			81 1 8 1 1	Annual dis D 42	200		Additional Deal Estate was the associated for induced flooring	N 4 a alimona	acquisition may result in significan	
12.	7 Dave Friesen	Real Estate	Black & Veatch	Appendix D.12	D6	Real Estate	Additional Real Estate may be required for induced flooding.	Medium	costs or adverse positions.	acquisition.
							TI			
				D. I. D			This is a large project that will last multiple years. Can the local			
128	8 Todd Bednar	Cost Estimator	Black & Veatch	Risk Register, Cost and Schedule, ES1		Cost Estimate	market can supply the required labor for the project?	Medium	Schedule & budget concerns	Labor market analysis
							Acquisition of real estate is scheduled for 18-24 months.			
				. I: D.10			Depending on what is necessary, this may or may not be		6 1 1 1 1 1 1 1	This potential schedule impact should be
129	9 Dave Friesen	Real Estate	Black & Veatch	Appendix D.19	D8	Real Estate	reasonable. Unknown requirements at this point.	Medium	Schedule and timeline concerns	refined and tracked in the PED.
				. I: D.10			Section states No Zoning Ordinances are proposed, but not			5 . 11: 1 cc
130	Dave Friesen	Real Estate	Black & Veatch	Appendix D.18	D8	Real Estate	whether it was determined unnecessary.	Medium	Zoning may be necessary	Establish SFWMD status for zoning reviews
										To reduce equipment delivery issues,
										consider pre-purchasing the large equipment
										generators, pumps, valves, MCC's,
133	1 Todd Bednar	Cost Estimator	Black & Veatch	Risk Register, Cost and Schedule, ES3		Cost Estimate	Equipment fabrication & supply chain issues	Medium	schedule & budget concerns	transformers, gates.
					1		No Utility relocations Expected, however, if required, they are			
					1		subject to approval of Final Attorney's Opinions or	1	,	Identify any potential utility relocations early
132	2 Dave Friesen	Real Estate	Black & Veatch	Appendix D.20	D8	Real Estate	Compensability for each impacted utility needs / facilities.	Low	Timeline / Schedule concerns	in the PED.
							Environmental assessments not yet completed. SFWMD is			
133	Dave Friesen	Real Estate	Black & Veatch	Appendix D.21	D8	Real Estate	responsible for any remediation & costs.	Low	Schedule delays	
					1				The construction schedule seems t	
							The schedule shows the construction of PS-1 to take		be longer than necessary given the	
134	4 Todd Bednar	Cost Estimator	Black & Veatch	Project Schedue		Cost Estimate	approximate 3.5 years & PS-2 to take approximately 6 years.	Low	projected level of effort.	shortened.
					1		The Majority Landowner for the project area does not want to		This may be costly and create	This potential cost/schedule impact should b
135	Dave Friesen	Real Estate	Black & Veatch	Appendix D.22	D9	Real Estate	sell at market value. Condemnation may be required.	High	delays.	refined and tracked in the PED.
					1				The construction schedule seems t	
					1		The schedule shows the construction of perimeter canal outfall		be longer than necessary given the	
136	6 Todd Bednar	Cost Estimator	Black & Veatch	Project Schedule	1	Cost Estimate	structure PCOS-1 will take 3.5 years.	Medium	projected level of effort.	shortened.
					1				The construction schedule seems t	
					1		The schedule shows the construction of the culverts CU-2 & CU		be longer than necessary given the	
137	7 Todd Bednar	Cost Estimator	Black & Veatch	Project Schedule		Cost Estimate	1A will take 2.5 years.	Medium	projected level of effort.	shortened.

	Black & Veatch	Area(s) of	Reviewer	er 11 through December 19				Significance		Suggested action to
No.	Reviewer Name	Experience	Agency	Bonart Saction	Dago #	Discipling		_	Basis of Concern	remedy/resolve concern
NO.	Reviewei ivaille	Experience	Agency	Report Section	Page #	Discipline	Comment	or concern	Basis of Concern	remedy/resolve concern
							The Trigger for Management Action for Uncertainty Tracking			Suggest adding longer term triggers as well.
13	O Karrin Chalkan	Faalami	Diagle Q Mantah	Annex D, Table D-2	D 1 12	Farriage as a set of	ID#26 of 50% reduction in annual abundance seems to be	Low	long torm success	Also consider adding more explanation for the chosen criteria in the narrative.
13	8 Kevin Shelton	Ecology	Black & Veatch	Affilex D, Table D-2	D.1-13	Environmental	looking for short-term extremes only.  The effect on T&E species in this section only mentions the	Low	long term success	the chosen criteria in the harrative.
							Floida grasshopper sparrow. Annex A lists several other			
							species that were determined to be potentially affected,			Suggest more complete data is presented.
							several of which have a "May Affect" determination, which is a			The list is expanded in Section 5.4 but not
13	9 Kevin Shelton	Ecology	Black & Veatch	4.3.3	4-20	Environmental	higher potential than the sparrow.	Low	Completeness of presented data	here.
		Ţ,					"The Corps would coordinate with the Rid and Florida Fish and			
							Wildlife Conservation Commission". "Rid" is likely a typo but it			
14	0 Kevin Shelton	Ecology	Black & Veatch	Table 4-25	4-29	Environmental	makes the reference unclear.	Low	Clarity	Modify text.
							Changes to model boundary conditions for the RSM-BN model			
							and assumptions for the 3 scenarios (ECB, FWO, and		Clairification of differences	
14	1 Renee Murch	H&H, Groundwater	Black & Veatch	Annex B	B.1-9	Н&Н	Alternative 1) should be summarized for clarity.	Low	between model simulations.	Add text discussion.  Provide more recent figures/maps if changes
14	2 Jhon Arbelaez-Novak	Environmental	Black & Veatch	Appendix C1, Figures C.1-18 and C.1-19	C.1-49/50	Environmental	The Lake Okeechobee regulation schedules are dated 2008.	Low	Changes in the regulation schedules	
14.	2 Jilon Al Belacz-Novak	Litvironinientai	Diack & Veater		C.1-45/50	Liiviioiiiileiitai	The Lake Okceshopes regulation schedules are dated 2000.	LOW	changes in the regulation schedules	nave been made.
							Page F-2, lines 7 through 9 – This paragraph notes that			
							recreation will be available at the East and West Cells includes			
							fishing, hunting, and boating. Fishing may exacerbate invasive			
							species/native species displacement issues if there is public			
							demand for stocked areas for fishing (bass is mentioned), and			
							fishing line and other pollutants may be left as litter in the project area, with attendant adverse effects on aquatic species.			
							Similarly, for hunting, the use of lead ammunition and use of			
							gasoline and oil in boats and jet skis, etc., may worsen water			
							pollution problems in waters ultimately draining into Lake			
							Okeechobee. Without restrictions to limit the potential			
							adverse effects of these recreational activities, this may be			
							inconsistent with the overall project purpose of reducing			
							pollutant load into Lake Okeechobee. (This concern is			
							somewhat acknowledged in the following paragraph.) Plans			
1							for a long walking trail loop with a parking lot may bring		Recreation activities may impact	
							pollutants from animal waste with dog walking and potential		overall project goal of reducing	Address potential adverse water impacts for
14	3 Dusty Miller	Environmental	Black & Veatch	Recreation (App F)	F-2	Recreation	runoff from the restroom facilities and parking area.	Medium	adverse water quality impacts.	recreation features.
							The generator cost is low in compared to recent quotes.			
							Currently, all electrical equipment is experiencing long lead			
4.4	4 Todd Dodge	Cost Estimates	Dlack 9 Mastel	Annandiy B. Cost	170	Cost Estimate	times, supply chain issues, and high demand. A more likely unit		Budget increase	Bo visit the unit prices
14	4 Todd Bednar	Cost Estimator	Black & Veatch	Appendix B, Cost	178	Cost Estimate	cost/kW is \$750-\$1000 minimum.	Medium	Budget increase	Re-visit the unit prices.

	ee Section 203 Government			per 11 through December 19	_			I		
	Black & Veatch	Area(s) of	Reviewer					Significance		Suggested action to
No.	Reviewer Name	Experience	Agency	Report Section	Page #	Discipline	Comment	of Concern	Basis of Concern	remedy/resolve concern
							The floor grating cost is low. Is the grating steel, FRP, or SST?			
							When the perimeter support angles, galvanizing costs are			
							included, the unit price is not sufficient. The expected price is			
145	Todd Bednar	Cost Estimator	Black & Veatch	Appendix B, Cost	195	Cost Estimate	about \$70-\$90/sf.	Medium	Budget increase	Re-visit the unit prices.
							If SFWMD has issues acquiring necessary land rights, it can			
							request the Corps do so pursuant to its Master Agreement.  However, the quoted portion of the 'MA' does not require			
							provision of lands (only that a request be submitted), and that			
							SFWMD is responsible for costs, including any clean-up and			
							response. Even if Corps is able to annex land from private			
							owners, this is a process that could likely result in unexpected			The potential cost and schedule impacts
146	Dave Friesen	Real Estate	Black & Veatch	Appendix D.17	D7	Real Estate	costs and delays.	High	Negotiation breakdown / costs	should be refined and tracked in the PED.
							There are a great deal of project specifics are still unknown.		, , , , , , , , , , , , , , , , , , , ,	The potential cost/schedule impacts of such
							Estimate accuracy of any such costs would likely be highly			items should be refined and tracked in the
147	Dave Friesen	Real Estate	Black & Veatch	Appendix D.23	D9	Real Estate	questionable.	High	Costs and timeline	PED.
							I didn't see wave setup discussed. Was it included in the total			
							water surface elevation? If not, it may be because it's not in the			
							DCM. However, as I recall the DCM was based on flat topo and constant water depth like in STAs typically. In these cases,			
							wave setup would be neglible. LOCAR has unique bathymetry		Possible underestimated	
							similar to beach conditions with the northern portion being		overtopping; a quick calculation	Add wave setup through calculations or
							nearshore and southern portion being offshore. The large			p coupling your STWAVE model with ADCIRC to
							waves would break propagating north to the shallow portion		to add to wind setup before	get the total water level including wind and
148	Terry Hull	Coastal, H&H	Black & Veatch	Annex A-2.2	general	н&н	and create wave setup.	Moderate	calculating runup.	wave setup.
110	Terry Hun	coustal, man	Black & Veater	741110000000000000000000000000000000000	Berrerar	Han	"The HI standard ANSI/HI 9.8 - 2009 recommends intakes of	Wioderate	The SFWMD requires a physical	mare secup.
							pump stations with an individual pump capacity exceeding		model study be performed as per H	п
							40,000 gpm, or non-uniform flow to the pump sump be		recommendation. A CFD model	
				A.12.2.6 System Analysis of Pump			modelled. However, the designer must decide the necessity of		study most likely also be required of	Revise text to indicate SFWMD requires
149	Zan Kugler	Pump Station Design	Black & Veatch	Stations Model Studies	177	Mech	a model study on a case-by-case basis."	Low	the approach channel.	physical model study.
							Have the intake losses produced by the trash rack been			
							considered in the determination of the total static head?			
				A.12.2.6 System Analysis of Pump			Typically a 0.5 ft. loss is considered for a partially blocked rack		The total static head calculations	
150	Zan Kugler	Pump Station Design	Black & Veatch	Stations System Design Requirements	174	Mech	to establish the low water shut off in the intake bay.	Moderate	should include intakes losses.	Revise total static head calculations.
							"The maximum static head at PS-2 is based on the minimum			
							Inflow-Outflow Canal stage of 22 ft NAVD88, the reservoir NFSI	-		
							or pump shut-off elevation of 51.70 ft NAVD88 and a siphon in		With a sinhon assist surface it is	
							the pump discharge. Maximum static head over the hump is		With a siphon assist system, it is	
							based on water elevation in the discharge pipe when 2/3 full.  The minimum static head is surface-to-surface between the		required that the siphon recovery i not greater than 28 feet. The value	
							canal and the reservoir in empty conditions and with a siphon		of 28 feet is used to prevent	
				A.12.2.6 System Analysis of Pump			established." What is the maximum siphon recovery for PS-2		possible water vaporization and	Revise concept design if siphon recovery is
151	Zan Kugler	Pump Station Design	Black & Veatch	Stations System Design Requirements	175	Mech	and SPS-1?	High	siphon priming problems.	over 28 ft.
131	Lan Nugici	i unip station besign	Didek & Vedteri	Stations System Sesign Requirements	1.75	IVICOII	und 51 5 1:	1.4911	s.pon prinning problems.	5.5. 25 (6.
									It would be beneficial if the	
				A.12.2.6 System Analysis of Pump			"Maximum static over the hump is based on water elevation in	n	calculation of the critical depth for	
152	Zan Kugler	Pump Station Design	Black & Veatch	Stations System Design	175	Mech	the discharge pipe when 2/3 full."	Low	the discharge pipe be provided.	Provide calculation.
		,		, <u> </u>			<u> </u>		3 1 1 2 2 2 2 2 2	
									The additional of the intake low	
							Add the intake low water shut-off stage and motor Hp to the		water shut-off stage and motor Hp	
153	Zan Kugler	Pump Station Design	Black & Veatch	A.12.2.2 Equipment	160	Mech	tables.	Low	to the tables would be beneficial.	Revise tables.
						•	<u> </u>	•	<u> </u>	1

				er 11 through December 19				C:::::		Commented antique to
	Black & Veatch	Area(s) of	Reviewer				0	Significance		Suggested action to
No.	Reviewer Name	Experience	Agency	Report Section	Page #	Discipline	Comment	of Concern	Basis of Concern	remedy/resolve concern
							A gated spillway (S-84+), with a maximum design flow capacity			
							of 9,000 cfs, is proposed to replace S-84 and S-84X. Will the			
							new structure have similar hydraulic design criteria as the			
							existing S84 and S84X spillways? Do the existing S84 and S84X		T	
15	4 Zan Kugler	Pump Station Design	Diagle 9 Magtab	A.1.2 Proposed Improvements at S-84 Site	15	Mech	spillways have ogee weirs. If not then why was this weir type selected?		The basis for the 9000 cfs flow capacity is not evident.	Add narative to support proposed design criteria.
132	4 Zan Kugiei	Pullip Station Design	Black & Veater	Site	13	IVIECTI	selecteu:	Low	capacity is not evident.	cirteria.
				2.0 Pump Station Hydraulic			The pump drawings indicate a bell inlet. Does the pump curves		FSI suction losses not included in	Add note to indicate that the curves will be
155	5 Zan Kugler	Pump Station Design	Black & Veatch	Calculations	228	Mech	and calculations include the suction losses for the FSI inlet?	Low	curves.	revised at a later design phase.
									The SFWMD has had service issues	
									in the past with Glades Electric. This	
									project will require a significant power demand that may not	
									currently be available in this area	
									.Any extension of existing power	
							The anticipated power demands should be defined. Is there a		transmission facilities required to	
							concern the existing utility service is inadequate? And if so,		make this energy available at the	Add narative that followup with utilities to
							were additional costs added to the project estimate for utility		pump station site is the	confirm availability of service will be made in
156	6 Zan Kugler	Pump Station Design	Black & Veatch	A.13.1 Design Criteria Utility Power	189	Mech/Elec	improvements required for service to the proposed facilities?	Moderate	responsibility of the Government.	the future design phase.
									The SFWMD standard is a 60 degree	
				A.12.2.10 Requirements for			"The screening system consists of heavy-duty bars with a 3-			Confirm the 70 degree inclination is
157	7 Zan Kugler	Pump Station Design	Black & Veatch	Mechanically Cleaned Trash Racks	186	Mech	inch clear spacing set on a 70° angle from horizontal."	Moderate	clearance was specified by Flygt.	acceptable to SFWMD.
	J						"When used for driving vertical, axial/mixed flow wet pit			·
							pumps, the electric motor couples to a right-angle gearbox			
							(drive) through a short horizontal drive shaft with universal			
							joints on each end." This is a confusing and			
							contradictory statement given the station section illustrations			
							provided and other narrative such as: "Pump manufacturers should provide pump and motor as a single unit. The pump			
							column and base plate will support the motor." and "Pump			
							manufacturers will provide the coupling between the motor			
							and the pump." These comments indicate a direct drive slow		The narative is a confusing and	
							speed motor. Also the Flygt pumps shown in A.12.2.8		contradictory to the concept design	
				A.12.2.8 Requirements for Electric			Requirements for Electric Motor Drivers are direct drive		presented in the majority of of the	
158	8 Zan Kugler	Pump Station Design	Black & Veatch	Motor Drivers	183	Mech	pumps.	Moderate	text and illustrations.	Revise text to be consistent.
							"Gate hoists consist of drums, drive shafts, couplings, worm			
							gear reducer, drive motor, brake, sheaves, wire rope fittings,			
							welded rigid steel base frame, anchor bolts, electrical			Suggest adding the hoist name to the
150	9 Zan Kugler	Pump Station Design	Black & Veatch	A.12.3.2 Gate Hoist	188	Mech	equipment, hoist cover, gate position indicator, slack cable limit switch and all accessories."	Low	Somewhat confusing text.	component description, "Drum and Cable".
133	- an nubici	i amp station besign	J.den & Vedtell		1200				The state of the s	
									This FSI minimizes the submergence	
									which can create approach flow	
										Indicate this FSI type will require a physical
				A.12.2.7 Requirements for Axial Flow			"The FSI will be designed in accordance with the ACE standard			model study to ensure there is adequate
160	Zan Kugler	Pump Station Design	Black & Veatch	Pumps "	181	Mech	for the Type 10 FSI (ETL No. 110-2-327.)"	High	the HI standard.	submergence and no vortex formations.

mment	Black & Veatch	Area(s) of	Reviewer					Significance		Suggested action to
	Reviewer Name	Experience	Agency	Report Section	Page #	Discipline	Comment	of Concern	Basis of Concern	remedy/resolve concern
									This statement is confusing given	
									the discussion in Electrical section	Revise text to indicate the availability of
									A.13.1 Design Criteria which	service will be confirmed with utility
							"Based on the site of the location of the LOCAR Pump Station,		' '	1 .
				A.12.2.8 Requirements 1 for Electric			there is sufficient available electrical capacity to use electric		not respond to the communication	required agreements with the companies will
161	Zan Kugler	Pump Station Design	Black & Veatch	Motor Drivers	183	Mech	motors on the larger pumps."	Low	of the anticipated power demands.	be made to provide service.
							It may be of benefit to add the SFWMD and Jacksonville District			
							reached agreement on several design memoranda to help			
							standardize projects under the Comprehensive Everglades			
							Restoration Plan. Design Criteria Memorandum DCM-5			
							officially requires the use of the MPSEG on major pumping			
							stations in the SFWMD's area. Major pumping stations are			
							defined in the guidelines as stations having axial or mixed flow		Ensure there is clarity as to the	
							pump machinery with a minimum total station capacity of		design criteria that is to be	
162	Zan Kugler	Pump Station Design	Black & Veatch	A.4.4.1 General	27	General	1,500 cfs excluding seepage and low flow capacity.	Low	followed.	Add text as indicated.
							The mechanical section had an appreciable amount of			Add text to indicate the pumps are to be
							rewritten technical specifications that tend to cloud various			water lubricated. Check to see if other basic
							important design criteria, i.e. providing detailed specifications			design criteria has been overlooked as a
				A.12.2.7 Requirement for Axial Flow			for the sleeve bearings but not stating the pumps are to be		Some basic design criteria is lost in	result of the enclusion of the rewritten
163	Zan Kugler	Pump Station Design	Black & Veatch	Pumps Bearings	182	Mech	water (product) lubricated.	Low	the detailed descriptive text.	technical specifications.

mment	Black & Veatch				Comment
	Reviewer Name	Response	Backcheck	Response2	Closed
					Х
		6 11 44006 1440071 1 1 1 1 1 1 1 1 1 1			,
1	Todd Schellhase	Sections A.10.3.6 and A.10.3.7 have been revised to address this comment.	Concur		
					Х
2	Todd Schellhase	Section A.10.4 has been revised to address this comment.	Concur		
	Toda seriennase		concu		
					x
					^
3	Heriberto Torres	Section A.11.4 has been updated to address this comment.	Concur		
				Edited 4/42/24. The reference decade she is all date	
				Edited 1/12/24: The referenced geotechnical data report by Ardaman is a final signed & sealed report,	
				and there are no plans to edit at this time. A section	
				titled "Piezometers" was added to address the	
				comment. There was no anticipated artisan pressure;	
				the varied depths were installed to collect additional	
			Response Noted. The comment recommend not only	data. The screen intervals attempted to target areas	Х
			stating the depths of the screens but also the reasons	with relatively higher hydraulic conductivity. Few data	
			for installing them at these depths. Also, were the	points were collected on the instruments. Boring logs	
			collected data enough to address these reasons. For	which can provide profile information for the reader	
			example, was an artesian pressure anticipated and was	are provided in the report for each piezometer.	
		"Shallow" and "Deep" are defined by the installed depths shown in Table 2	it confirmed? Recommended to Provide more details	Recommend continued reading of the instruments and	i
4	Amr Ewais	(previous page)	in PED.	no further changes to the report.	
		B			
		Perm data is provided in Appendix VII;			
		Triax tests were performed with data provided to assist with future PED phases of design. Embankments with a 3:1 slope with sand consistent with			
		the available borrow materials have been widely used in Florida for several			х
		years. For this Feasibility level study, the slope stability results are consistent			
		with years of experience and judgement. Additional testing and analyses can	Response Noted, Recommended to Provide more		
5	Amr Ewais	be performed in a more detailed future phase of design.	details in PED.	Noted	
					Х
6	Amr Ewais	Comment should be evaluated in PED.	Concur		
		A parenthetical notation that explains the existing topographic condition that			
		each typical section represents has been added to the bulleted list of the typical sections. Since typical sections A, B and C capture the average, low,			
		and high existing topogrphic condition along the perimeter dam, it is not			Х
		necessary at this stage of the design to have additional typical sections of the			
7	Amr Ewais	perimeter dam for geotechnical analyses.	Concur		
		Boundary Conditions and Rapid Drawdown are both discussed in A.8.7.2.			
		Conditions used for the model (24-hour full drawdown) are extremely			
		conservative, but given that those conditions show acceptable FOS, a slower			Х
8	Amr Ewais	drawdown will also be acceptable.	Concur		
		Updated as recommended. "Steady State Seepage with PMF/PMP Pool" now			Х
l l		shows FOS = 1.4 per Table 3-1 of EM 1110-2-1902.	Concur		1
9	Amr Ewais	555. 5. 1. 1 pc. 1455 1 01 Em 1110 2 1502.			+

Comment	Black & Veatch				Comment
No.	Reviewer Name	Response	Backcheck	Response2	Closed
		Water elevations at perimeter canal considered for the seepage analysis are			
		described in Paragraph A.8.7.2 for each Cross Section. In addition, Table A.8-3			
		was updated to include the water elevations for each scenario.			Х
		Downstream water level at dry season was included for Sections A and C			
		where the control elevation changed and estimated seepage results are also			
11	Amr Ewais	included in Table A.8-3.	Concur		
12	Amr Ewais	Text updated	Concur		Х
	7 ttti Ewais	The models were defined as saturated/unsaturated to allow further time-	Contract		
		dependent advanced analyses in the future PED phases (if considered			
		necessary), where the water transfer and storage within the soil porous			
		media may be studied with more amount of high quality subsurface data for			х
		input. While it simulates the movement of water across the soil types			
		considered for transient seepage analyses, changes in the steady state model			
13	Amr Ewais	as selected are much more subtle.	Concur, Recommended to Provide more details in PED.		
		More detailed review and analyis of materials properties may be performed			
		during PED. Material properties used are consistent with literature for similar			Х
14	Amr Ewais	sands.	Concur		
		Don't disagree. However, the 2D seepage analyzed in the feasibility-level			
		study is more conservative assuming a lower anisotripy ratio (i.e. lower ratio			
		= higher vertical conductivity = more seepage around the cutoff wall versus			
		through). Additionally, a ration of 5 is not unreasonable for sands, albeit the			Х
		stratified nature of the sands on this site is acknowledged.			^
		stratified flature of the sailus off this site is acknowledged.			
		A ration of 10+ was used in the sensitivity analysis presented in A.8.10, and			
15	Amr Ewais	both stability and seepage factors of safety were improved as a result.	Concur		
		Table A.8-3 was updated and presents a summary of water elevations used			X
16	Amr Ewais	upstream and downstream for each cross section used in the analyses.	Concur		
		Addressed as suggested (A.8.7.2) and as discussed in previous comment			х
17	Amr Ewais	(A.8.4.2)	Concur		
					х
		Text modified to clarify that the dissipation mentioned was the modeled			
18	Amr Ewais	drawdown conditions.	Concur		
		Good catch, critical gradient equation was updated. Exit gradients were			
		estimated from the SEEP/W models at the critical exit point in the perimeter			Х
19	Amr Ewais	canal. Tables have been revised and updated accordingly.	Concur		
		It appears the review was performed on a older draft of the report.			x
20	Amr Ewais	Footnotes (1) and (2) were removed in the latest draft.	Concur		^
		Different houndary and things were to told desire a development of the			Х
		Different boundary conditions were tested during development of the model with negligible change to the results or flow in/out of the model. Further			
21	Amr Fugic		Conque		
21	Amr Ewais	evaluation may be considered during PED.	Concur		
		Acknowledged that there are many factors that contribute to changes, and			
		that other factors likely contributed to some amount of change. The			
		mentioned condition was evaluated in detail by several geotechnical			
		engineers with modeling experience. Modifications were made to the model			Х
		to test and verify the stated condition was the reason for the somewhat			
	ì	12 121 2 1 4 1 5 1 1 1 1 1 1 1 1 1 1 1 1 1 1 1 1	1		1
		unexpected results. We are confident that the condition mentioned is			

Comment	Black & Veatch				Comment
	Reviewer Name	Response	Backcheck	Pesnonso?	Closed
10.	WENIEWEI MAIIIE	nesponse	Dackelleck	Response2	Cioseu
22		A4- 4:0 4			X
23	Amr Ewais	Modified	Concur		
		The groupes of the consistivity and using the blood Tables A.O. Etc. 7 is not to			
		The purpose of the sensitivity analysis in tables Tables A.8-5 to -7 is not to			
		evaluate the PMP condition. It was to show (a) the effect of changing the			
		pool elevation in the model and (b) the effect of changing the reservoir			X
		embankment elevation. PMP was already evaluated in the normal, non-			
		sesitivity analyses. Aditionally, to satisfy the comment, results provided for			
24	Amr Ewais	"Pool Elevation" at Normal Elevation +4 is close to PMP.	Concur		
					x
	l. <u>-</u> .				
25	Amr Ewais	Added statement for "removal of organics"	Concur		
		Acknowledged. Color change to be considered for next set of analyses during			x
26	Amr Ewais	PED phase of design.	Concur		
		Concur. Added sizing and location to the 4,160V MCC to match switchgear			
		and panel in Figure A.13-1. Used assumptions due to no building layout and			X
		electrical motor data sheets being provided yet due to this project design			
27	Joe Santogatta	stage being a feasibilty study report.	Concur		
		Concur. Added sizing and location to the MCCs to match switchgear and			
		panels in Figure A.13-2. Used assumptions due to no building layout and			X
		electrical motor data sheets being provided yet due to this project design			^
28	Joe Santogatta	stage being a feasibilty study report.	Concur		
					Х
29	Joe Santogatta	Concur. Replaced "Yes" with "No" in the description in Figure A.13-2.	Concur		^
		Non-Concur. This is a feasibility study report, so Mechanical team did not			
		provide any electrical motor data sheets for the main pumps and any			
		electrical information on the ancillary equipment. When the project proceeds			
		to the PED phase, and specific electrical information is provided, generator			X
		calculations will be completed and results will be incorporated into the			
30	Joe Santogatta	design.	Noted		
		For Information Only. The District Standard is RGS conduit for exposed			
		conduit and this project is located away from the coast. Design team will			
		consider use of aluminum conduit or other more chemical resistant conduit			
		like PVC coated RGS depending on District Field Station input if the design			X
		contains caustic areas. At this time, the design does not contain any caustic			
31	Joe Santogatta	areas.	Concur		
		This text is part of the completed Biological Assessment prepared by USACE			
		for the U.S. Fish and Wildlife Service and is not subject to any further			Х
32	Kevin Shelton	modifications.	Response noted.		
52	31 2	This text is part of the completed Biological Assessment prepared by USACE			
		for the U.S. Fish and Wildlife Service and is not subject to any further			Х
33	Kevin Shelton	modifications.	Response noted.		^
33	Silicitoti				
		This text is part of the completed Biological Assessment prepared by USACE			
		for the U.S. Fish and Wildlife Service and is not subject to any further			X
3/1	Kevin Shelton	modifications.	Response noted.		
34	KCVIII SHEILUII	This text is part of the completed Biological Assessment prepared by USACE	nesponse noted.		
		for the U.S. Fish and Wildlife Service and is not subject to any further			
25	Kevin Shelton	modifications.	Response noted.		X
35	KEVIII SHEILUII	This text is part of the completed Biological Assessment prepared by USACE	nesponse noteu.		
		for the U.S. Fish and Wildlife Service and is not subject to any further			v
20	Vovin Shalton		Pasnansa natad		X
36	Kevin Shelton	modifications.	Response noted.		
		This text is part of the completed Biological Assessment prepared by USACE			
		for the U.S. Fish and Wildlife Service and is not subject to any further			Х
37	Kevin Shelton	modifications.	Response noted.		
		This text is part of the completed Biological Assessment prepared by USACE			
		for the U.S. Fish and Wildlife Service and is not subject to any further			X
20	Kevin Shelton	modifications.	Response noted.		

Comment	Black & Veatch				Comment
	Reviewer Name	Response	Backcheck	Posnonco?	Closed
10.	Neviewei ivaille	This text is part of the completed Biological Assessment prepared by USACE	Dackeneck	Response2	Closed
		for the U.S. Fish and Wildlife Service and is not subject to any further			X
39	Kevin Shelton	modifications.	Response noted.		^
33	Reviii Sileitoii	This text is part of the completed Biological Assessment prepared by USACE	nesponse noted.		
		for the U.S. Fish and Wildlife Service and is not subject to any further			X
40	Kevin Shelton	modifications.	Response noted.		^
	Nevin Grieleun		, mosperma meteur		-
41	. Kevin Shelton	Text added to Section C.3.2.2.	Concur		X
42	Kevin Shelton	Text has been modified in Section C.3.2.7 and Table 7-1.	Concur		X
					Х
43	Kevin Shelton	Text added to Section C.3.2.11.	Concur		^
					X
44	Kevin Shelton	Text updated	Concur		^
		CFR, USFWS, PED, LOW, NEPA, NOI, SHPO, ROD, SFWMD, DoD, FAC, and CWA			x
45	Kevin Shelton	abbreviations have been defined.	Concur		
		The PLSM was used to achieve a conservative and simplified estimate of			
		potential P loads changes to Lake O under the FWO and LOCAR alternative			
		conditions. It uses the daily output data from the much larger and more			
		complex RSM-BN model, but the outputs of PLSM itself are annual. Due to the conservative nature of the model, The PLSM is set up to compare			X
		longterm P loading differences between different scenarios (e.g. Alt 1,2,3)			
		rather than compare the interannual varibility within a particular scenario,	Concur. Be sure to pay attention to the inter-annual		
16	Drew Ackerman	which would require a more complex model.	variability with subsequent more detailed assessments		
40	Drew Ackerman	which would require a more complex model.	variability with subsequent more detailed assessments	•	
		A single baseline P concentration has not been determined for the FWO			
		condition, and therefore a range of baseline concentrations was used to			X
		assess the alternative reservoir options. Rather than just choosing arbitrary			
		numbers, the minimum value was set as the TMDL (40ul), the max as the	Concur. Be sure to pay attention to the impacts of		
			varying concentrations in subsequent detailed		
47	Drew Ackerman	to complete the range.	assessments.		
		The minor discrepancy between the alternatives is due to the rounding of			
		small numbers. However, Alt2 has the highest surface area and the highest			X
48	Drew Ackerman	atmospheric deposition and rainfall, while Alt1 has the lowest.	Concur		
		The focus of the PLSM was the contribution of flows and loads to Lake	Concur. The response doesn't address the comment. A		Х
		Okeechobee, not the reservoir. If additional modeling regarding flows and	table of the data would be helpful to present that		^
49	Drew Ackerman	loads to the reservoir is required, a different model will need to be used	information but likely isn't critical at this time		
		The graph is simply to show that the reservoir is predicted to have the same			
		percentage impact on total P loads to Lake O, regardless of the baseline P			X
50	Drew Ackerman	concentration.	Concur		
		Continue FC Charles and add to the the court of the first			
		Section ES.6 has been revised to state the correct average height of the			x
	Leff Deviewill	perimeter dam (39'), based on the revised design of the Recommended Plan.	Company		
51	Jeff Beriswill	This same correction was made to Section 6.1.1.	Concur		
					X
		The statement on ES-16 references to modeled runs with LOSOM rather than			^
		LORSO8. The statement will be updated to make it clear that the			
52	Jeff Beriswill	Recommended Plan modeled with LOSOM operations produces these results.	Concur		
32		2.500 mark and the second of t	33.737.		
			1		I
		The first paragraph of Section A.3.2 has been revised to address this			x

Comment	Black & Veatch				Comment
No.	Reviewer Name	Response	Backcheck	Response2	Closed
	nerienei name	nesponse	Duckeneek	Responsez	Ciosca
					X
54	4 Jeff Beriswill	Section A.4.2 has been revised to address this comment.	Concur		
					Х
5!	5 Jeff Beriswill	Section locations are shown in Figure A.8-1	Concur		
		Acknowledged that figures do not include conductivity and it would help with			
		review of each individual figure. REcommend comment be addressed during			x
		the next phase of design. In lieu of reprinting each of dozens of figures,			
		please reference Table A.8-1 for all seepage and stability parameters.			
56	6 Jeff Beriswill	Saturated Kh value will be added for next printout during PED phase.	Concur		
		Acknowledged. Recommend labels with soil strata be added to each figure			
		for the next set of analyses during PED. In the meantime refer to Figures A.8-			X
57	7 Jeff Beriswill	2.A thru A.8-2.D for the soil strata references.	Concur		
					X
_					
58	8 Jeff Beriswill	A.7-2 text updated	Concur		
		Comment asknowledged and a paragraph for "Sattlement and Waiting			
		Comment acknowledged and a paragraph for "Settlement and Waiting Periods" was added to the recommendations section to address the need for			
		further evaluation during PED. Of note, a large majority of the Loose "SC"			X
		material in the upper 40' was lower fines (12-30%) material which is expected			
		to experience most settlement during construction. Only thin (< 5') layers of			
-	9 Jeff Beriswill	CH were present to those depths. Higher clay content (30-90%) and thicker CH layers were more frequent below 40-feet.	Canadia		
3:	9 Jen Benswiii	Chi layers were more frequent below 40-reet.	Concur		
		The 100-yr design storm rainfall depth for design case 2 was changed from			
		the DCM-2 depth of 12" to the more up-to-date NOAA atlas 14 depth of 10.9"			
		because USACE directed us to make this change when they were conducting			
		their risk assessment of the project. USACE does not want us to be			X
		unnecessarily over conservative, by using the DCM-2 rainfall depth, since it is			^
		based on less recent historical rainfall data than the NOAA Atlas 14 rainfall			
		depths. Section A.5.2.2 of Appendix A has been revised to explain why the	The addition of text as noted should sufficiently		
60	0 Renee Murch	NOAA Atlas 14 rainfall was used instead of the DCM-2 rainfall.	address the comment.		
		Footnote No. 2 for Tables A.5-3 and A.5-4 has been revised to include the			X
6:	1 Renee Murch	maximum fetch length used to calculate the maximum wind setup.	The noted footnote addresses the comment.		
					X
62	2 Jeff Beriswill	Table A.11-1 has been updated to be consistent with the current design.	Concur		
		Figure 1-5 has been revised by adding the fetch length radials to the West			X
63	3 Renee Murch	Cell.	The noted figure modifications address the comment.		
		Section 2.2 of Annex A-2.2 has been revised to include the same explanation			
		added to Section A.5.2.2 of Appendix A (see response to comment on row			X
64	4 Renee Murch	62).	The revisions address the comment.		
<u> </u>					
					X
					^
		Text was added to explain the two polygons when Figure 6 is introduced.	The addition of text as noted should sufficiently		
65	5 Renee Murch	Based on the comment, no changes are warranted for Figure 6.	address the comment.		

	Black & Veatch				Comment
	Reviewer Name	Response	Backcheck	Posnonco?	Closed
0.	Reviewer Ivallie	nesponse	backcheck	Response2	Cioseu
					х
		The model sensitivity to the weir coefficient was not evaluated as it was not	No changes were made. The lack of sensitivity	Text was added to the dam breach memo to address	
66	Renee Murch	part of the objectives of the study.	evaluation should be noted in the documentation.	this backcheck comment.	
			No changes were made. The lack of examination of C-		
		Evaluating conveyance of C-41A was outside the scope of this effort and can	41A flow time series should be noted as necessary for	Text was added to the dam breach memo to address	X
67	Renee Murch	be evaluated as part of PED.	inclusion in the PED.	this backcheck comment.	
					x
		Sensitivity of parameterization and location of 2-D flow areas was not	No changes were made. Text similar to the response	Text was added to the dam breach memo to address	
68	Renee Murch	evaluated as it was not part of the objectives of the study.	should be noted in the documentation.	this backcheck comment.	
			Additional tout about he sufficient to address		Х
co	Danaa Muush	Part 9, under Section C.7.1.1 has been revised to address this comment.	Additional text should be sufficient to address		
69	Renee Murch	Part 9, under Section C.7.1.1 has been revised to address this comment.	comment.		
			Additional text should be sufficient to address this		Х
70	Renee Murch	Text comparing other studies was added to Section A.9.2.2.	comment.		
70	Reflectivitatell	Text comparing other studies was added to section A.S.Z.Z.	Comment.		
					x
			Additional table columns should be sufficient to		
71	Renee Murch	Max/min information was added to Table A.9-1.	address this comment.		
		The anisotropy ratios were determined by the geotechinical engineering			
		material analysis, please refer to Sections A.7 and A.8. Text was added to	Additional text should be sufficient to address this		Х
72	Renee Murch	Section A.9.2.2 referencing these sections.	comment.		
		The horizontal conductivities that were calibrated for the surficial aquifer in			
		the LKBGWM (Butler et al., 2014) range from 1.8 to 115 ft/day within the			X
		LOCAR groundwater model area. Thus, the LOCAR horizontal conductivities			
		are mostly within the range calibrated for the 2014 study, except for Unit D,			
		which falls just below the low range (1.4 ft/d). Text was added to Section			
73	Renee Murch	A.9.2.2 to include this information.	Added text should be sufficient.		
		The reservoir in the model is a fixed head boundary. Thus, the stages are	The Response text or something similar could be noted		x
		assumed to be constant and will not be impacted by ET or seepage. This is a	in the text. This tends to be the "worst case" scenario		
		conservative assumption to maximize the head differential between the	and also highlights the uncertainty in the seepage	Text was added to the A9 document to address this	
74	Renee Murch	reservoir and surrounding land.	estimates.	backcheck comment.	
		Text was added to Section A.9.3.4, to indicate that a sensitivity analysis with			
		the dry season model should be conducted during the PED phase.			Х
75	Renee Murch		Added text should be sufficient.		
					Х
		1			
		Reference to section 6.1.1 and text describing the refinement of the			

	Black & Veatch				Comment
	Reviewer Name	Response	Backcheck	Response2	Closed
77	Renee Murch	The requested detail is already included in the Section 4.1.1.3 txt: "The simulated Future Without Project condition (FWOL) assumes a LORSO8-based schedule consistent with the current draft Project Operating Manual for the EAA Reservoir. However, recent project planning efforts have identified the LOSOM schedule as the successor to LORSO8, and it is expected that future implementations of Lake Okeechobee regulation schedules will not return to LORSO8-like protocols, but rather would continue to evolve the LOSOM-like operational mindset." As such, the required savings clause comparison to ECB and the consistent Alternative comparisons to the LOSOM-based FWOLL show that the LOCAR feature improves water supply and while some FWOL performance may indeed be preferable, the use of LOSOM-based protocols is warranted for LOCAR.	This text is sufficient.		X
78	Heriberto Torres	Section C.21 has been revised to address this comment and include content about operations during construction per CGM #5.	Concur		х
79	Renee Murch	We did not consider calculating overtopping rates using previous methodologies as the methods in EurOtop (2018) are the result of years of advancements that were built upon the previous 1976/1977 equations. We don't feel that comparing these methods is necessary to validate these equations. No edits were made.	ACES is not recommended to validate the EurOtop but rather to provide a weight of evidence approach as has been done on other District design projects follow the guidelines outlined in DCM-2, which specifies the use of ACES. If it is not used, literature should be cited to describe why it is not used and provide more context on the use of EurOtop.	The method used in ACES is based on a methodology proposed by John Ahrens (Prediction of Irregular Wave Overtopping. John Ahrens. Coastal Engineering Technical Aid No. 77 7. December 1977). The method is based on monochromatic wave overtopping tests and is essentially a summation of single wave overtopping volumes, which does not really represent the dynamics of wave overtopping from irregular waves. Ahrens (1977) indicates that at the time of publication, no guidance for predicting overtopping for irregular wave conditions was available and the proposed method was provided as interim guidance until results of laboratory study of runup and overtopping by irregular waves was available. A lot has been learned about runup and overtopping in the almost 50 years since this methodology was proposed and we don't feel that including results from this method would provide additional information of value. Additional text was added in Section 4.2 of Annex-2.2 to explain why EurOtop was used.	х
80	Heriberto Torres	During the PED phase, geotechnical borings will be performed at all locations of proposed bridges. Currently the project only includes the construction of one bridge (Bridge BR-1 over CNL-2). A sentence has been added to Appendix A, Section A.16 concerning the requirement for borings to be performed at the final location determined for all dam structures and water mgmt. structures to be built outside of the reservoir dam.	Concur		х
81	Terry Hull	Section A.5.2.1 has been revised to more clearly describe the DCM-2 PMP Scenario 1 routing analysis that was used to determine the MWSL for the reservoir. A reference to the Scenario 1 hyetograph and reservoir discharge hydrograph figure in Annex A-2.1 was added to Section A.5.2.1.	Concur		х

omment	Black & Veatch	ch			Comment	
lo.	Reviewer Name	Response	Backcheck	Response2	Closed	
<u>.                                    </u>	neviewer rame	Both Table 3 and Figure 3 present results of the calculations described at the	Dackeneek	nesponsez	Ciosca	
		bottom of page 9. Cumulative overtopping volumes are representative of the				
					Х	
0.2	Tammelled	integration of the curve but on a relatively rough (1 hour) time step. No	Company			
82	Terry Hull	changes are recommended.	Concur			
		EurOtop (2018) presents equations for calculating the probability of				
		overtopping, which is equal to the percentage of waves that overtop the			Х	
		embankment. Text was edited to indicate that this was calculated based on				
83	Terry Hull	equations in EurOtop (2018).	Concur			
		Yes. The single wave volume calculated as per EurOtop (2018) is a function of				
		the number of overtopping waves, which was calculated from the storm				
		duration, the mean wave period, and the percentage of overtopping waves.			X	
84	Terry Hull	Text has been edited to reflect this.	Concur			
	Terry Hull	Text updated.	Concur		Х	
	Terry rium	The only elevations shown in Table A.16-1 are 34 and 27. The header for the	00.100.		<u> </u>	
		row that these elevations appear in clearly states that the elevations are in			х	
0.0	Tammelled	NAVD88.	Concur; the reference to sea level confused me.		^	
86	Terry Hull	NAVD88.	Concur; the reference to sea level confused me.			
					x	
87	Jhon Arbelaez-Novak	NGVD29 has been converted to NAVD88 throughout the document.	Concur			
		The two-mile radius was used in the original report prepared a few years ago,				
		so that radius was kept for consistency. Per that report, a two-mile radius				
		was chosen as an initial estimate of project siting and potential effects to				
		facilitate the EJ analysis. Those in that immediate project area have the			X	
		potential to be the most impacted by the project. The analysis goes on to				
		look at the larger study area that includes the counties and tribal land, and				
22	Jhon Arbelaez-Novak	therefore looks at both smaller and larger scale geographies.	Concur			
00	JIIOII AI beidez-Novak	therefore looks at both smaller and larger scale geographies.	Concu	The first reference to low income on PDF page 102,		
			Understand 18			
		Low-income is the proportion of people whose income is below the poverty	Understood. It would be helpful to include that criteria		Х	
89	Jhon Arbelaez-Novak	level.	in the document for clarity.	whose income is below the poverty level."		
		Yes, tribal consultation has been on-going. The ACOEis responsible for			х	
		government to government consultation. Correspondence is included in the			^	
90	Jhon Arbelaez-Novak	LOCAR EIS.	Concur			
		A DEP OCULUS desktop search was conducted to determine if there were				
		identified environmental concerns for the planning area. The findings of this				
		historical search are included in Annex G. Upon congressional authorization			X	
		and prior to entering the PED, a complete Phase I/II will be conducted for the			^	
91	Eric Gates	project footprint.	Concur			
		Annex H was originally developed for and discusses the climate change				
		assessment conducted by the Corps for LOWRP. It is not subject to any			X	
92	Terry Hull	further modifications.	Concur			
		For the water control structures included in the model, structure book pages				
		were used to obtain information on the discharge characteristics, hydraulic				
		description, and Maximum Allowable Gate Opening curves. The model				
		assumed that these structures would not be blown out by a breach. Previous	I assume this means the structures are designed to		X	
		model iterations did not include the structures and the extent of inundation	withstand the hydraulic/erosive forces of a breach. As			
00	Terry Hull		· · · · · · · · · · · · · · · · · · ·			
93	lerry Hull	was greater.	you note, flooding is worse if they fail. Concur			
		Pages 23 through 28 of the Civil Plates (Annex C-1) show the planning level				
		design cross-section of each structure that will penetrate the reservoir				
		perimeter dam and divider dam. Wave loads on these structures (including				
		loads from overtopping waves) will be calculated during the PED phase in				
		order to finalize the structural design of each of these structures. A				
		statement has been added to Appendix A, Section A.5.4.5 to that effect,				
		which references the flood/wave load design requirement in Section			Х	
		A.10.3.8. Also, in the Civil Plates, the callout of the wave wall shown in front				
		of the control bldg. on top of the dam crest for the dam structure cross-				
		sections, has been edited to include a statement that the proposed wave wall				
		in front of the control bldg. is for wave energy dissipation adjacent to the				
	Terry Hull	control bldg.	Concur	1	1	

	Black & Veatch				Comment
No.	Reviewer Name	Response	Backcheck	Response2	Closed
		Annex H was originally developed for and discusses the climate change			
		assessment conducted by the Corps for LOWRP. It is not subject to any			х
95	Bryce Weinand	further modifications.	Concur		
		Among the consistent to the color and for any discussion the altitude above			V
		Annex H was originally developed for and discusses the climate change assessment conducted by the Corps for LOWRP. It is not subject to any			X
96	Bryce Weinand	further modifications.	Concur		
50	Dryce Welliana	Annex H was originally developed for and discusses the climate change	Concu		
		assessment conducted by the Corps for LOWRP. It is not subject to any			x
97	Bryce Weinand	further modifications.	Concur		
		Annex H was originally developed for and discusses the climate change			
		assessment conducted by the Corps for LOWRP. It is not subject to any			Х
98	Bryce Weinand	further modifications.	Concur		
		Annex H was originally developed for and discusses the climate change			Х
00	Bryce Weinand	assessment conducted by the Corps for LOWRP. It is not subject to any further modifications.	Conque		
99	Bryce Weinand	Turther mounications.	Concur		
100	Kevin Shelton	Table updated.	Concur		Х
	incom oneiton	Table aparted.	33.134.		
101	. Kevin Shelton	Table G.10 format updated.	Concur		X
					Х
102	Kevin Shelton	Table title updated.	Concur		^
			The explanation for the modeling is good and the		
		TI	hydrologic and habitat benefits of each LOCAR	Section 5.3.3.1 discusses the sensitivity run of LOSOM-	·
		The modeling document report ( LOCAR MDR) is a part of the feasibility study in Appendix A, Annex A2.4. All of the modeled operations are documented	Alternative are well documented. A discussion of the FWO vs LOCAR Alternatives for the SLE would still be	like operations that includes the LOSOM FWO modeled results. A statement was added to the end of	
		(and/or cited) in the LOCAR MDR. In particular, Section 3.1 of the MDR	beneficial as the model shows a decrease in Habitat	section G.4.1.5 that states "Section 5.3.3 of the main	
		described the as-authorized LORS-based EAA reservoir FWO, Section 3.2	Units for all LOCAR Alternatives vs HUs without the	repot discusses the performance of alternatives,	Х
		describes the LOCAR LOSOM-based proposed operations and the MDR	project entirely. Section G.4.2 discusses the total	including the sensitivity analysis conducted to	
		Appendix B describes a LOSOM-based version of the EAA reservoir FWO	Northern Estuary Alternative Performance and the	compare a FWO scenario with different Lake	
		which is the cleanest way of showing the LOCAR storage benefits	overall increase in HUs for the project is considerable,	Okeechobee operations. The FWO results presented	
103	Kevin Shelton	independent of Lake regulation schedule changes.	but the SLE does appear to suffer.	here are based on currently authorized operations."	
		Additional language has been added to Section C.3.4 (Wetlands). Any impacts			X
104	Jhon Arbelaez-Novak	to wetlands resulting from implementation of the project component will be avoided, minimized, and mitigated, as appropriate.	Concur		
104	JIIOII AI DEIAEZ-NOVAK	avoided, minimized, and midgated, as appropriate.	Concu		
					Х
		A statement was added to Section C.2.13 regarding the long-term benefits to			
105	· Ilaan Anbalaan Navali	water supply. Text was also radded to Table C.2-16 to clarify the model runs	Company		
105	Jhon Arbelaez-Novak	and their benefits for water supply.  30-day review period under the on-going consultation with the Tribes expired	Concur		
		December 11th. Provided no comments are received, the consultant is	-[		
		currently finalizing the report. Under the current project alternative			Х
106	Jhon Arbelaez-Novak	footprint, all known CRs sites have been avoided.	Concur		
		Yes, tribal consultations have been on-going. The ACOE is responsible for			Х
	], ,, , , ,	government to government consultation. The ACOE Correspondence is			
107	Jhon Arbelaez-Novak	included in the LOCAR EIS.	Concur		1

	Black & Veatch Reviewer Name	Response	Backcheck	Response2	Comment Closed
		Environmental point values for UDV were developed following USACE			
		Economic Guidance Memorandum (EGM) 23-03. Adverse impacts to water			V
		quality can be considered for the environmental point value under the			Х
		environmental point value, but these adverse impacts were deemed to likely			
108	Dusty Miller	be negligible.	Concur		
		The second half of section F.3.5 provides step-by-step details on how			
		visitation was estimated, and we relied heavily on the FDEP SCORP to build to			
		our estimates. No other suitable data sources could be found, and data from			Х
		the SCORP was deemed the best available. Our methodology follows an			
		approach used in previous SFWMD and USACE studies. Unfortunately the			
		sources recommended in the comment do not provide clear guidance on			
109	Dusty Miller	estimating visitation.	Concur		
		Potential water pollution from recreational activities likely to be negligible.			X
440	2	These kind of costs are not typically included in this kind of cost-benefit			
110	Dusty Miller	analysis.	Concur		
		Annex H was originally developed for and discusses the climate change			X
		assessment conducted by the Corps for LOWRP. It is not subject to any			
111	Bryce Weinand	further modifications.	Concur		
	•	Majority of sheetpiling in estimate is temporary sheet piles that would be			
		driven and extracted. Unit price for that is much less as material can be			
		salvaged and reused. For permanent sheet pile items, current unit prices is			Х
112	Todd Bednar	around \$75/sf.	Concur		
		Detailed line items for concrete typically include a 10% quantity increase to			х
113	Todd Bednar	account for waste/loss of concrete placement.	Concur		^
		SFWMD is responsible for certifying the lands, and all anticipated lands			
		needed have been identified. No offsite impacts to adjacent lands are			X
114	Dave Friesen	anticipated. Please see Real Estate Appendix for details.	Concur		
		The estimate does not account for reinforcing steel within each of the			
		specific features' folder. So unit prices are low. Once factoring in reinforcing to the unit price of concrete, the average unit price is around \$1,100/cy,			Х
115	Todd Bednar	which is in line with prices listed in comment.	Concur		
113	Toda Bearlai	which is in time with prices listed in comment.	Concu		
		Annex H was originally developed for and discusses the climate change			
		assessment conducted by the Corps for LOWRP. It is not subject to any			Х
116	Bryce Weinand	further modifications.	Concur		
		Overhead bridge crane unit prices is approximately \$190k. There is no design			
		currently for crane, and estimate uses relevant cost book item for now. Cost			
		can be reviewed in subsequent phases of project, once more design details			×
117	7 Todd Bednar	become available.	Concur		
		No design details are available for fire equipment, and estimate is based on			
		relevant cost book line item. Cost item can be reviewed in subsequent phases			Х
118	Todd Bednar	of project, once more design details become available.	Concur		
		SFWMD is responsible for certifying the lands, and all anticipated lands			
		needed for the project have been identified. Please see Real Estate Appendix			Х
119	Dave Friesen	for details.	Concur		
		The land is majority existing pasture-land, and little amount of old citrus			
120	Todd Bednar	groves. Grubbing will be limited, and current unit price is in line with other on going projects in the area.	Concur		X
120	Toda Bearlai	Bonis projects in the area.	Concui		+
	Todd Bednar	Material cost will be adjusted to increase unit price for silt fencing.	Concur		Х

nment	Black & Veatch				Comment
•	Reviewer Name	Response	Backcheck	Response2	Closed
		Current unit price is based on recent contracted price for C-43 project, and			x
		totals to \$19.21/sf. Adjustments to crews and labor rates are on going, and			
122	Todd Bednar	new unit price will be within the \$20-25/sf range.	Concur		
		Land acquisition and easements will be acquired after the project receives			X
123	Dave Friesen	Congressional Authorization.	Concur		
	- Dave Triesen	MCACES software does not have the "vsf" unit of measure, therefore SF will			
124	Todd Bednar	remain in use.	Concur		X
					, v
405		Access Free to a constant to a constant to a constant to a constant to			X
125	Dave Friesen	Agree. Environmentally sensitive areas will be avoided if possible.	Concur		
126	Todd Bednar	Tax rate has been updated to 7.5%.	Concur		X
		According to the Savings Clause Analysis, the project cannot impact offsite			
		adjacent landowners, and the analysis indicates that there are no offsite			V
		impacts. In addition, there are dam safety features for flooding such as a			Х
127	Dave Friesen	seepage canal. No additional lands for flooding are required.	Concur		
		This is a risk discussed in the CSRA. Also labor rates have been increased to			
		include additional wages to entice workers in the region. Subsequent phases			Х
		of the project will look at this in more detail, but this risk is accounted for in			^
128	Todd Bednar	the estimate and contingency development.	Concur		
		Lands and Damages were evaluated in the Risk Register. Land ownership			
		does have a high risk of impacting the schedule. Discussions with the			V
		landowner have been initiated. Land acquisition will occur after the project is			Х
129	Dave Friesen	Congressionally Authorized.	Concur		
120	Dave Friesen	Acknowledged.	Conque		Х
150	Dave Friesen	Ackilowieugeu.	Concur		
					х
					,
131	Todd Bednar	Acknowledged. This is accounted for in the CSRA risk register.	Concur		
					X
132	Dave Friesen	Acknowledged.	Concur		
		Acknowledged. If HTRW is identified, SFWMD will be responsible for the			X
133	Dave Friesen	assessment, remediation and cost associated with these activities.	Concur		^
		Subsequent phases of project will revise schedule. Currently, a conservative			
		schedule has been developed and coordinated with local sponsors and			Х
134	Todd Bednar	USACE. No change at this time.	Concur		
135	Dave Friesen	Discussions with the landowner have been initiated.	Concur		X
		Subsequent phases of project will revise schedule. Currently, a conservative	-		
		schedule has been developed and coordinated with local sponsors and			Х
136	Todd Bednar	USACE. No change at this time.	Concur		
		Subsequent phases of project will revise schedule. Currently, a conservative			+
		schedule has been developed and coordinated with local sponsors and			х
127	7 Todd Bednar	USACE. No change at this time.	Concur		
137	1.000 Dearior	55. 52. No change at this time.	Teorical	ı	ı

Lake Okeechobee Section 203 Government A						
Comment	Black & Veatch				Comment	
No.	Reviewer Name	Response	Backcheck	Response2	Closed	
138	Kevin Shelton	We agree, and there's a distinction made between the time a response can be expected vs the time a response might be detected due to project vs climate variability. We feel the 3rd to last paragraph on p. D.1-15 explains that this is not a short-term extreme monitoring time-frame, but should be expected to cover 5-10 years to account for climate variability, etc. In other words, it's a response that could be seen in the short-term, but would be evaluated over a longer time period to assess real trends and causal factors.	a large reduction in wading bird abundance is still a	We concur that such a large reduction in wading bird abundance sounds concerning, however, both nest numbers and foraging numbers within and between seasons can be highly variable on the Lake. It's not uncommon for us to see >50% declines in nesting numbers from one year to the next, or a 3-fold increase, for example. Most of that is tied to climate variability and water management decisions, though conditions outside the lake can also affect wading bird activity within the levee (they can forage in the watershed and nest in the lake). Due to the high variability in our monitoring data, we would need to see significant reductions relative to historical variation, and see that across several years and climatic conditions. While a decline of half sounds concerning, the highly variable use of the lake by these indicators makes it hard for us to detect changes at higher levels of sensitivity.		
130	New Marketon		and a control of the		х	
139	Kevin Shelton	Table updated.	Concur			
140	Kevin Shelton	Text updated.	Concur		Х	
141	Renee Murch	A reference will be added to direct readers to the Modeling Documentation Report.	An added reference should be sufficient.		Х	
142	Jhon Arbelaez-Novak	No changes were made. The name of current operations is LORS08 which is the abbrieviated 2008 Lake Okeechobee Regulation Schedule.	Response noted.		х	
143	Dusty Miller	The public would fish for whatever naturally recruited within the reservoir, which would likely be both native and invasive exotic species; there would be no stocking of game fish species. Littering can be managed with enforceable rules, information, garbage cans, regular pick-up service, and law enforcement; although illegal dumping will always be an issue in remote areas. Lead ammo is prohibited for use in waterfowl and alligator hunting over water. As of now, the only boats that would likely be permitted for use in the Reservoir would be canoes/kayaks/electric trolling motors (possibly small outboards <25 h.p.?) as in the A-1 FEB in Palm Beach County, where a limited number of quota hunting permits are issued Fri-Sun during the hunting season only. Either way, the numbers of users will be limited using the District's Special Use Licensing system, FWC hunting quotas, and hours of operation to minimize the impacts of public use. Dogs will be prohibited except for retrievers during hunting season, which will have minimal impact on nutrient input into this 11,000 acre reservoir. Restroom waste is self-contained in underground vaults. The parking area will be relatively small with approximately 40 parking spaces total. All District lands and CERP projects are open for public use. Recreation activities at planned large reservoirs will be adjusted accordingly for safe use. The recreation features are designed for passive use and not to negatively impact the planned feature or have impacts to water quality.			x	
144	Todd Bednar	No design information is available for generators, as such a cost book item was used. A more expensive cost book item will be used to increase cost for generators.	Concur		Х	

	Black & Veatch				Comment
	Reviewer Name	Response	Backcheck	Response2	Closed
	neviewer nume	Response	Duckeneek	nesponsez	Ciosca
					Х
145	Todd Bednar	Steel grating cost will be increased.	Concur		
					Х
		Upon Congressional Authorization of the project, under CERP it is the			
		responsibility of the non-federal sponsor to provide the lands needed for the			
146	Dave Friesen	project.	Concur		
		Agree. Lands and Damages were evaluated in the Risk Register that inform			
		the cost estimate. A 54% contingency has been added to the project cost to			Х
147	Dave Friesen	account for unknowns and risk.	Concur		
		Wave setup was not included in the overtopping assessment. This is not			
		typically done since wave setup is a highly localized affect and to a large			
		extent is implicit to the wave overtopping equations in EurOtop, which are			
		based on physical model tests which reproduce wave setup for the given water level and wave conditions.			
		water level and wave conditions.		We checked the potential for additional wave setup	
		The EurOtop manual indicates "there is, in general, no requirement to add		using the hydrodynamic model, MIKE21-HD alone to	
		on an additional water level increase for wave set-up when calculating		model the response of the LOCAR East Cell to the wind	
		overtopping discharges using the methods reported in this document unless		and water levels from Design Case 2 and linked with	X
		the foreshore is very long and very gently (sic). In that case numerical models		the spectral wave model, MIKE21-SW. Differences in	
		should give the wave set-up one or two wave lengths in front of the toe of		water levels approximately 1 and 2 wavelengths	
		the structure."		(approximately 100 and 200 feet) from the	
			Concur; I think the foreshore physiography may meet	embankment toe were increases of 0.014 meters (0.55	
		We will check the potential influence wave setup could have at LOCAR the	the conditions requiring modeling or other	inches) and 0.001 meters (0.04 inches), respectively.	
1.10	T	week of January 8 when our modeler returns from PTO and provide an	consideration, but I just wanted to bring it to your	This difference is not significant for the embankment	
148	Terry Hull	updated response.	attention.	design.	
		The text in Section A.12.2.6, Model Studies, has been revised to address this			X
		comment by requiring that a physical model study be completed during the			
149	Zan Kugler	PED phase.	No additional comments, Concur.		
			Concur with revisions. Designer to confirm the		
			maximum static head is minimum water level in the		
			intake to the high point of the flow stream. I can't find		Х
		Calculations have been revised to include 0.5 feet headloss through the trash	I i		
150	Zan Kugler	rack.	stage in the static head calculations.		
					x
		Design concept was modified to reduce the siphon recovery to less than 28			
		feet by raising the saxophone dissipator in the reservoir. The siphon recovery			
151	Zan Kugler	limit was identified as an item to be addressed in the PED phase.	No additional comments, Concur.		
					X
450	Zan Kualis	Critical double was added for the discharge with	No additional comments Course		
1521	Zan Kugler	Critical depth was added for the discharge pipe.	No additional comments, Concur.		
					I
			Concur. Assume low water shut-off within the intake		
102			Concur. Assume low water shut-off within the intake was based on the canal design low water stage minus		х

	Black & Veatch				Comment
	Reviewer Name	Response	Backcheck	Pagnanga?	Closed
10.	Reviewer Marrie	nesponse	Васкспеск	Response2	Ciosea
		The design capacity for S-84+ of 9,000 cfs (which is the 100% SPF peak			
		discharge rate to C-41A upstream of S-84+) is explained in Section A.5.3.3, as			
		the flow capacity needed at S-84+ to allow for a peak discharge rate from the			
		reervoir of 1,500 cfs during the PMP and storms with less precipitation. A			х
		sentence has been added at the end of Section A.1.2 to point the reader to			^
		Section A.5.3.3 for more information concerning the design capacity of S-84+.			
		S-84+ has been designed to be gated spillway that is siilar to the design of S-			
		84 and S-84X. The S-84 and S-84X bays each have an ogee weir as shown on			
154	Zan Kugler	the record drawings for these structures.	No additional comments, Concur.		
					Х
155	Zan Kugler	Note was added to include the FSI losses in the PED Phase.	No additional comments, Concur.		
					Х
		A sentence has been added to the end of Sections A.13.1.1 through A.13.1.4			
156	Zan Kugler	to address this comment.	No additional comments, Concur.		
			Concur with text change response however the review		
			of the text modification indicated: "The screening		
			system consists of heavy-duty bars with a 3-inch clear		
			spacing set on an 60° angle" Also note: If there is a		х
			possibility for the presence of manatees, the maximum		
		Trash screening angle varies by manufacturer, i.e. hydro components uses 70	inclination shall be determined to conform with the		
		degress, duperon uses 60 degress. Text was modified to indicate that the	permit requirements of the FWC/FDEP and confirmed		
157	Zan Kugler	trash rack angle may vary based on raker type selected during the PED phase.	with the rake MANUFACTURER.		
		, , , , , , , , , , , , , , , , , , ,			
					x
					, A
150	Zan Kugler	Text has been revised to reflect direct coupled electric motors.	No additional comments, Concur.		
130	Zuri Kugici	Text has been revised to reflect direct coupled electric motors.	no additional comments, concur.		
					x
					^
150	Zan Kugler	Concur, text was revised to clarify.	No additional comments, Concur.		
133	Lan Rugici	consulty concernational to clumy.	additional comments, contain		
					X
160	7an Kugler	A requirement for a physical model study was added	No additional comments, Concur.		
100	Zan Kugler	A requirement for a physical model study was added.	ivo additional comments, Concur.	<u> </u>	

Comment	Black & Veatch				Comment
No.	Reviewer Name	Response	Backcheck	Response2	Closed
					х
		The extension of electrical service to PS-2 is already discussed in Section			
		A.13.1.2 and shown in Annex E-1; therefore, this sentence has been deleted			
161	Zan Kugler	from A.12.2.8. See response to Comment No. 156.	No additional comments, Concur.		
					х
162	Zan Kugler	Section A.4.4.1 has been revised to address this comment.	No additional comments, Concur.		
					x
					^
163	Zan Kugler	Text was added to reflect water lubricated bearings.	No additional comments, Concur.		