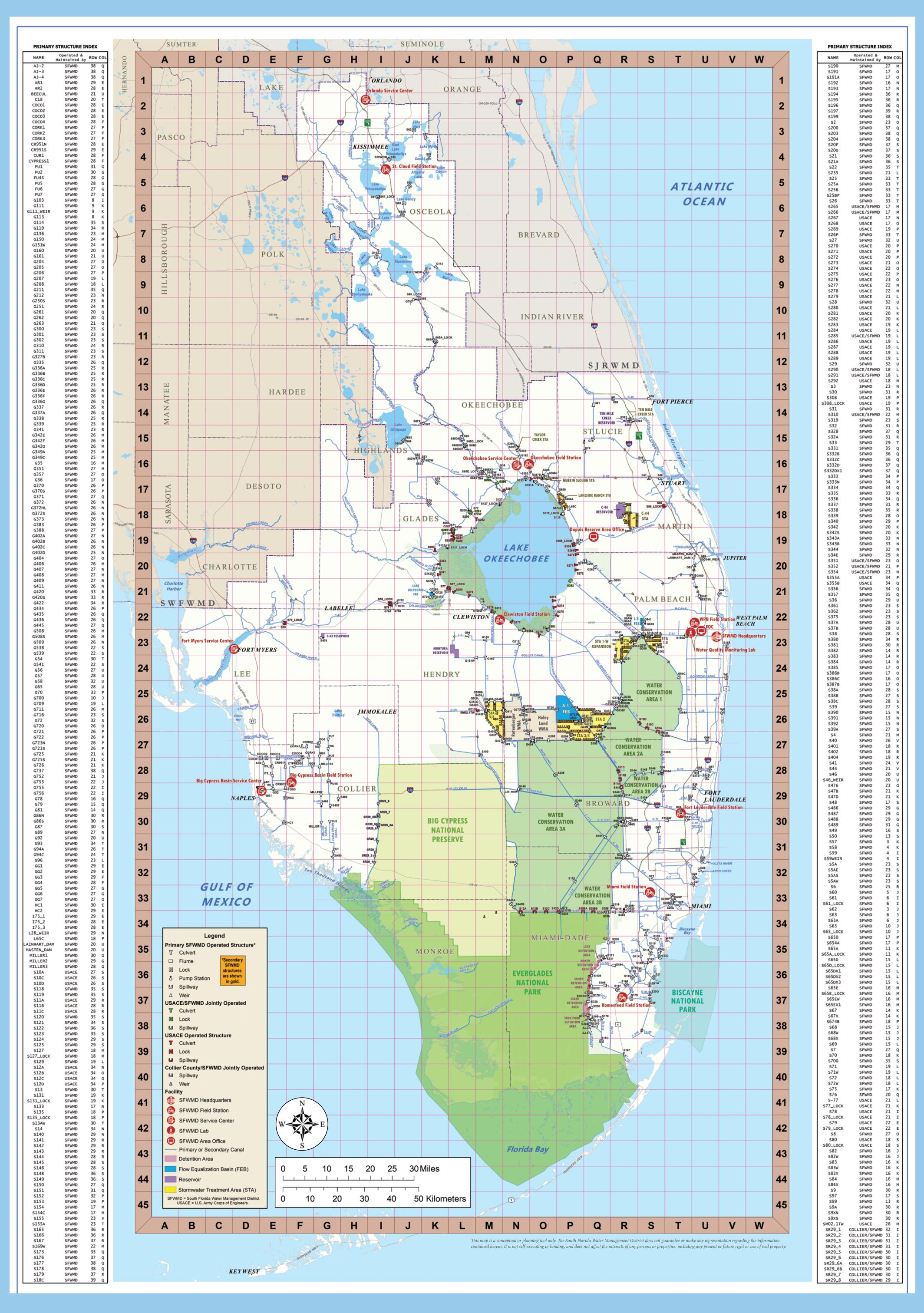
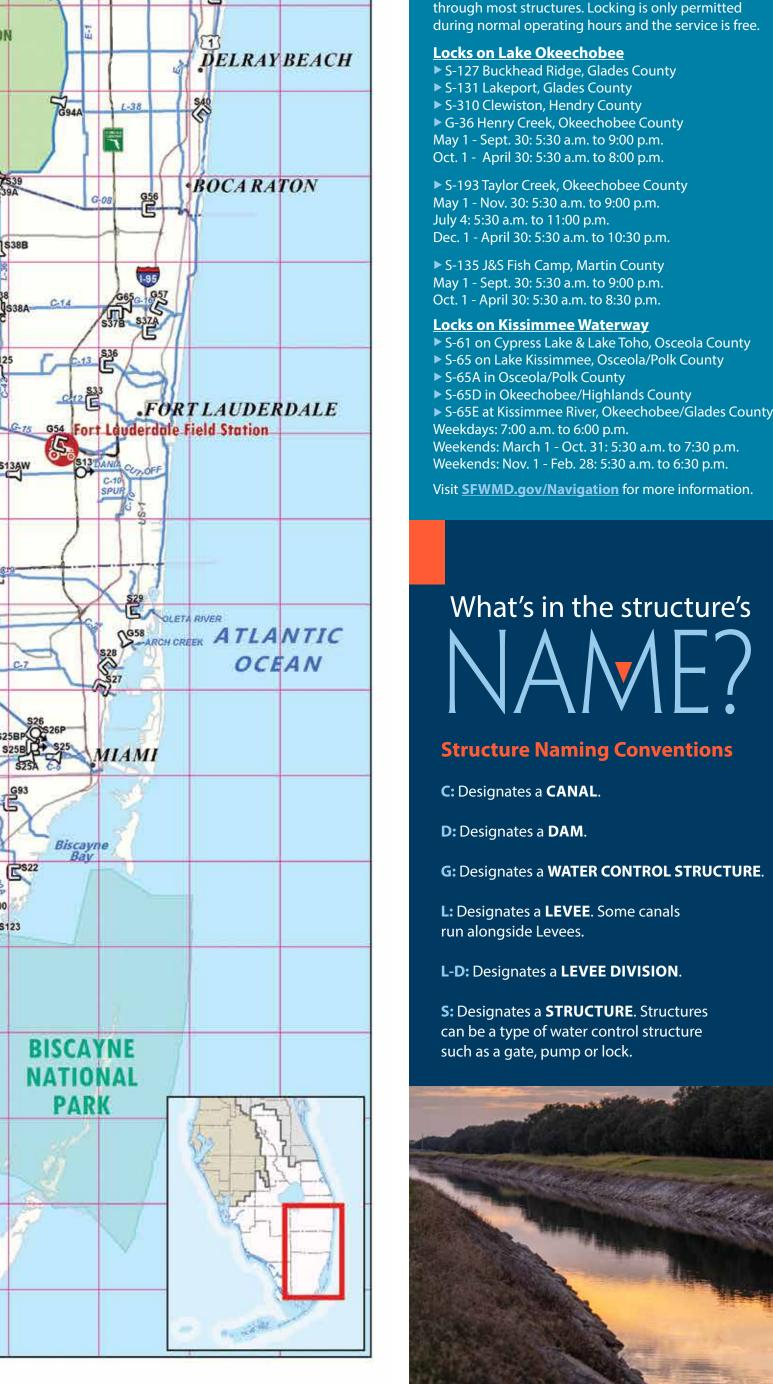


SOUTH FLORIDA WATER MANAGEMENT DISTRICT

Facility and Infrastructure Location and Operations Map





WPB Field Station WEST PALM

Water Quality Monitoring Lab

BEACH

SFWMD Headquarters



What's in the structure's **Structure Naming Conventions**

C: Designates a CANAL.

D: Designates a DAM.

G: Designates a **WATER CONTROL STRUCTURE**.

L: Designates a **LEVEE**. Some canals run alongside Levees.

L-D: Designates a LEVEE DIVISION.

S: Designates a **STRUCTURE**. Structures

can be a type of water control structure

such as a gate, pump or lock.



NAVIGATION

SFWMD Navigation Lock Operations

Locks allow for the water level to be controlled so that

recreational and commercial boat traffic can safely pass

from one side to the other. The purpose of locks is to

transport boats from one water level to another, like

an elevator. It takes approximately 15 minutes to lock

The Kissimmee Chain of Lakes, Kissimmee River and Lake Okeechobee offer

outstanding boating and fishing opportunities in Central & Southern Florida.

Contact Information

Lock operations for the South

Florida Water Management District

are managed by Advanced Design

Lock Tender Division: 863-532-8042

and Construction Corporation.

Visit **SFWMD.gov/Navigation**

Visit **SFWMD.gov/NavAlerts**

including texts and emails.

to sign-up for Navigation Alerts

U.S. Army Corps of Engineers

Some locks are managed by the U.S. Army Corps

with five navigation locks on the waterway. Visit

saj.usace.army.mil/ntn/ for more information.

863-675-0616

772-287-2665

Contact USACE Lock Operators

► Ortona Lock (S-78)

► St. Lucie Lock (S-80)

► W.P. Franklin Lock (S-79) 239-694-5451

► Julian Keen Jr. Lock (S-77) 863-946-0414

► Port Mayaca Lock (S-308) 561-924-2858

OUR MISSION

To **SAFEGUARD** and **RESTORE**

South Florida's water resources

and ecosystems, **PROTECT**

our communities from flooding,

and **MEET** the region's

water needs while **CONNECTING**

with the public and stakeholders.

Ron DeSantis, Governor

SFWMD Governing Board

Chauncey Goss, Chairman

Scott Wagner, Vice Chairman

Ron Bergeron Sr.

Ben Butler

Charlie Martinez

Cheryl Meads

Charlette Roman Jay Steinle

SFWMD Executive Director Drew Bartlett

> 3301 Gun Club Road West Palm Beach, FL 33406

561-686-8800 sfwmd.gov

of Engineers. The Okeechobee Waterway stretches

Navigation Lock Operations

for more information.

Navigation Alerts

S135_LOCK LAKE OKEECHOBEE Clewiston Field Station \$275 CLEWISTON BELLE GLADE





INFORMATION

H

KISSIMMEE East Lake

S61 LOCK

sU JuodA Central & Southern Florida. in the quality of life for (SFWMD) plays a major role Management District

The South Florida Water

matsys finamageman matem aystem Southern Florida. The SFWMD operates the (SFWMD) is the regional water resources

environment. The SFWMD is the largest of the supports water supply needs for people and the 1948 and provides drainage to our communities. This flood control system was first authorized in the Central & Southern Florida (C&SF) Project. regional water management system known as management agency that serves Central and The South Florida Water Management District

16 counties from Orlando to the Florida Keys. state's water management districts and covers

K

S62 Hart

St. Cloud Field Station,

G111_WEIR

 When approaching a lock, stop the boat and sound the horn located at the end of the pilings.

When the lock tender gives the "go ahead" or

the signal turns green, proceed into the lock.

To avoid excess current, position the boat along

the same side wall from which you are entering.

Hold the safety lines at the bow and stern to

• Wait until signaled by the lock tender before

starting the motor and leaving the lock.

• Do not enter or leave a lock while the gates

Keep speed down to 5 mph and use caution

keep from swinging around.

• Do not smoke or refuel.

are in motion.

Do not tie the ropes to the boat.

While in the lock, turn off the motor.

• Exiting boats have the right-of-way.

when entering or leaving a lock.

Water Management

Infrastructure

Central and South Florida

JULY 2023

How to Lock

OSCEOLA

your pleasure? kunting, stargazing – what's Special Use License horseback riding, nature study, cycling, camping, birdwatching, and Permits Hiking, fishing, boating, Recreational Licenses

KECKEYLION

E

LEE

CYPRESS1

41

Big Cypress Basin Service Center AR1 CR951S

NAPLES*

GULF OF

MEXICO

Clewiston Field Station \$275

В

25

26

29

30

26

28

29

30

31

32

33

34

35

36

37

38

39

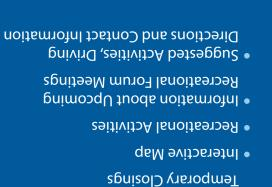
40

Special Use License. gates. Visit **SFWMD.gov/SUL** to apply for a vehicular access to SFWMD lands through locked areas with limited capacity, and to obtain reserving campsites, equestrian use in certain are free and are used for purposes including be required by the SFWMD. Special Use Licenses In certain instances a Special Use License may

are managed by agencies such as the Florida Some recreational activities on SFWMD lands <u>səsnəsid pridsid bas pritru</u>H

governments in partnership with the SFWMD. (FWC) or other state, federal, county or city Fish & Wildlife Conservation Commission

to obtain hunting or fishing licenses. Please visit MyFWC.com/License DWA and morf banistdo ad tsum licenses for hunting or fishing apply on SFWMD lands. Most State and Federal hunting laws



Burns, Maintenance, Repairs and

for more information about public lands

not conflict with ecosystem restoration or

We've taken great strides to expand public

recreational opportunities when it does

than one million acres of public lands.

The South Florida Water Management

District (SFWMD) is the steward for more

G

Big Cypress Basin Field Station

MILLER1 FU2

PALM BEACH

EXPANSION

BROWARI

AREA 3B

MIAMI-DADE

EVERGLADES

NATIONAL

PARK

NORTH DETENTION

SOUTH

DETENTION

WATER

CONSERVATION

AREA 3A

BELLE GLADE

FU4S

Q S487

H

COLLIER

IMMOKALEE

SR29_6 SR29_6A

SR29_1

WATER

CONSERVATION

AREA 1

WATER

CONSERVATION

AREA 2A

BIG CYPRES

NATIONAL PRESERVE

ENDR

Special Motices about Prescribed

Please visit **SFWMD.gov/Recreation**

We invite you to explore recreational

opportunities on SFWMD lands.

water management goals.

throughout the region.

AOAs and residents. Visit **SEWMD.gov**/ and city governments, local drainage districts, responsibility between the SFWMD, county drainage system and flood control is a shared South Florida has an interconnected

management infrastructure year-round to

and thousands of miles of canals/levees to

The SFWMD operates hundreds of structures

at more than 687 flow sites, including

snoitst2 qmu9 +28 •

915+ Water Control Structures

2,130+ Miles of Levees/Berms

Today, the SFWMD manages:

infrastructure projects are completed.

restoration, flood control, and other water

The multi-purpose water management system

continues to expand as major ecosystem

L,175+ Miles of Canals

water control system

The world's largest

620+ Culverts

201 rain gauges and 22 weather stations.

About 3,537 hydrological monitoring stations

move water. The SFWMD maintains our water

FloodControl for more information. keep communities dry.

water to South Florida's communities and help support ecosystem restoration efforts, provide