## August 2012 Kissimmee Basin Environmental and Restoration Features

Photography by Brent Anderson Branders@SFWMD.gov



Looking north at the Phase I restoration area after Tropical Storm (TS) Isaac



Same view one week before TS Isaac






Phase I restoration area after TS Isaac



Same view from mid-July before TS Isaac



S65 C after TS Isaac



S65 C after TS Isaac



Looking east at Mico Bluff Road from Kissimmee River floodplain. Looking up oak creek flooding after TS Isaac



Same view of Oak Creek one week before TS Isaac



Looking west across Micco Bluff Road down Oak Creek into the Kissimmee River floodplain after TS Isaac.



Same view one week before TS Isaac



Looking west down Oak Creek towards Micco Bluff Road and the Kissimmee River floodplain after TS Isaac.



Same view one week before TS Isaac.



Florida Gar (Lepisosteus platyrhincus) swimming on a flooded road along the Oak Creek watershed




Kissimmee River Phase I restoration area before TS Isaac



Kissimmee River Phase I restoration area



Kissimmee River Phase I restoration area before TS Isaac



Feral hogs in the Phase I restoration area floodplain

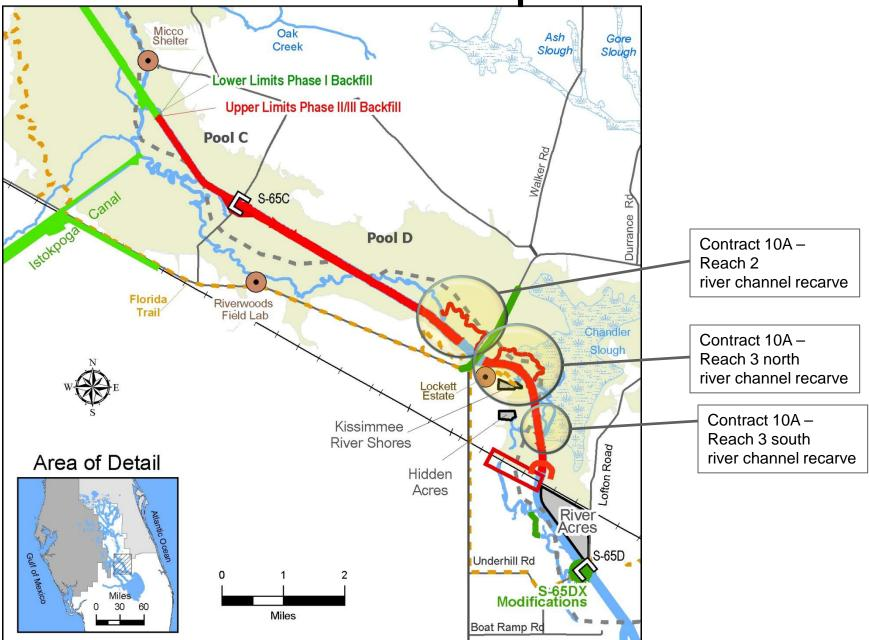


Kissimmee River Phase IVA restoration area before TS Isaac



Emergent cabbage palms in the Phase IVA restoration area have been slowly cut away from the bank and displaced in the river channel.

## **Construction Update**





Looking southeast at Phase II/III (Contract 10A, Reach II and Reach III) restoration area recarved river channels.



CSX Railroad bridge construction



CSX Railroad bridge construction



CSX Railroad bridge construction