#### SOUTH FLORIDA WATER MANAGEMENT DISTRICT

Technical Oversight Committee Meeting September 14, 2011



# Monitoring Issues An Update for the TOC

#### **Pete Rawlik**

Sr. Environmental Scientist Water Quality Monitoring Bureau

## Multiple Subjects

- Construction impacts on monitoring
- Low water monitoring guidance
- Visual assessment of vegetation

### Construction at S150 (2/12-2013)

- ☼ Construction of new gates at S150 will force the District to suspend sampling
- ☼ If discharge through S150 does occur, sufficient data at S7 or the STA3/4 discharges exist to act as a backup



### Construction at S142 (Now-2013)

- Construction of new gates at S142 will force the District to suspend sampling
- Discharges from the EPA are calculated at S34 so critical data will not be lost if staff are unable to sample discharges

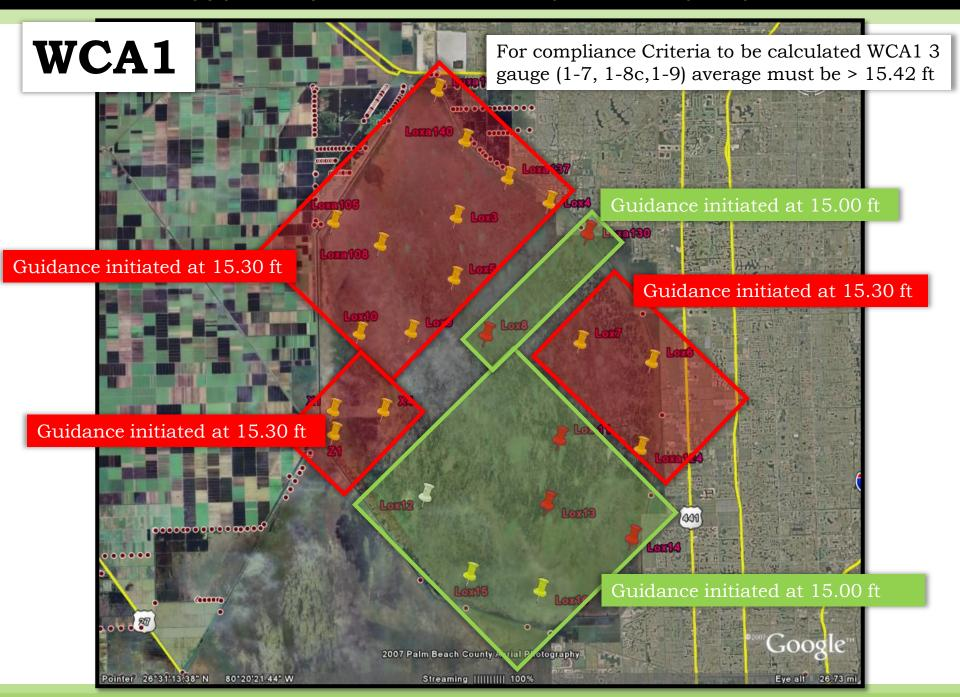


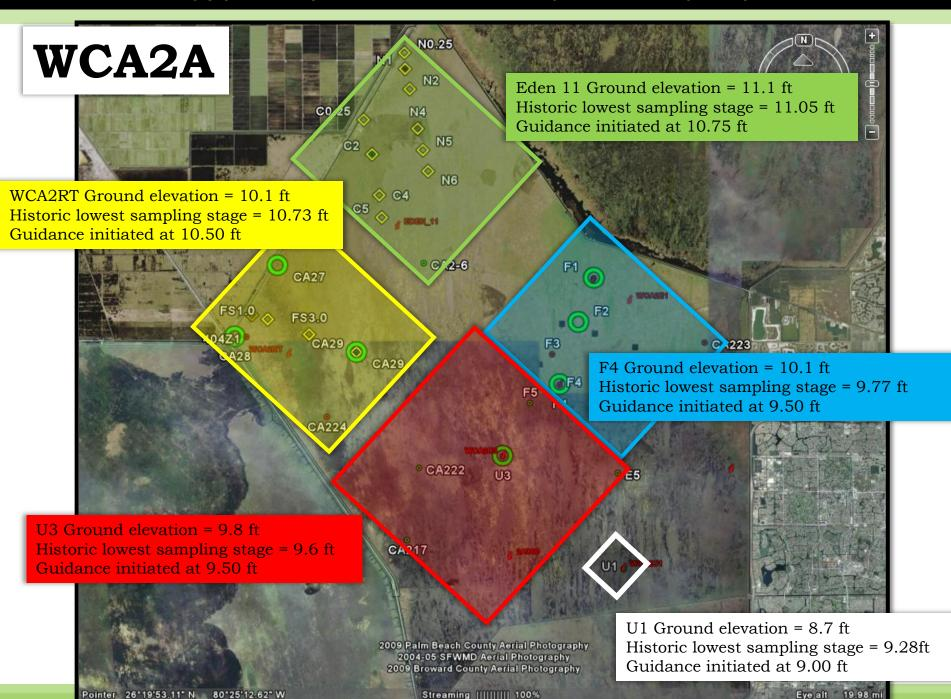
## Guidance for Suspending Marsh Sampling During Low Water Events

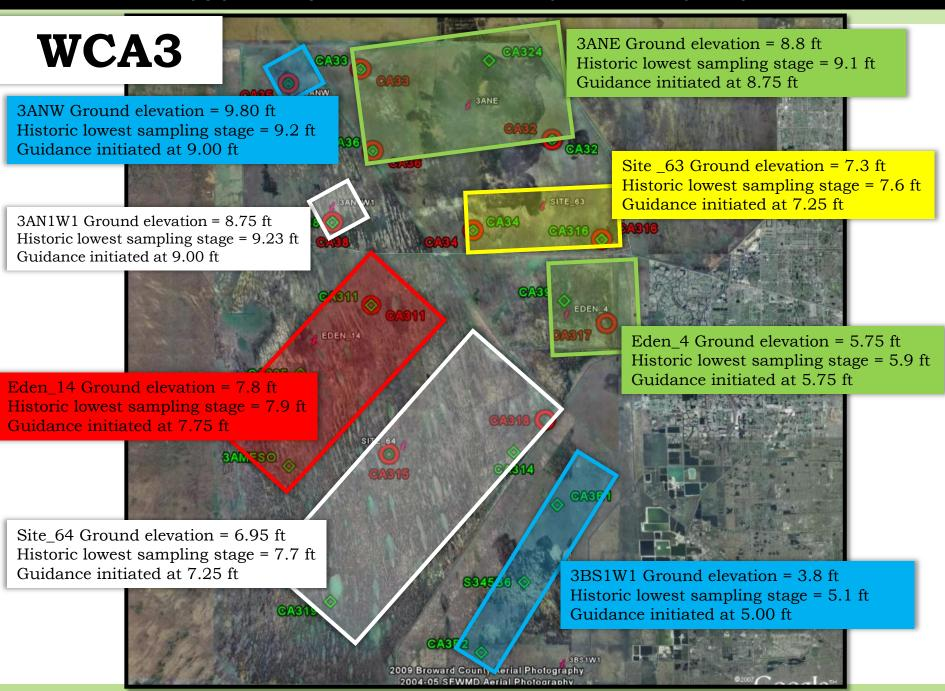
- Drought is generally considered a natural disaster but there has been no guidance on when or how to suspend marsh monitoring
- Inherent in this concept, is that at some point low water levels will preclude the need/ability for sampling and create unsafe conditions
- District staff are allowed to suspend or delay monitoring in response to various events, including
  - Natural disasters (Fire, flood, hurricane, windstorm, etc.)
  - · Crime, war, emergency

## Guidance for Suspending Marsh Sampling During Low Water Events

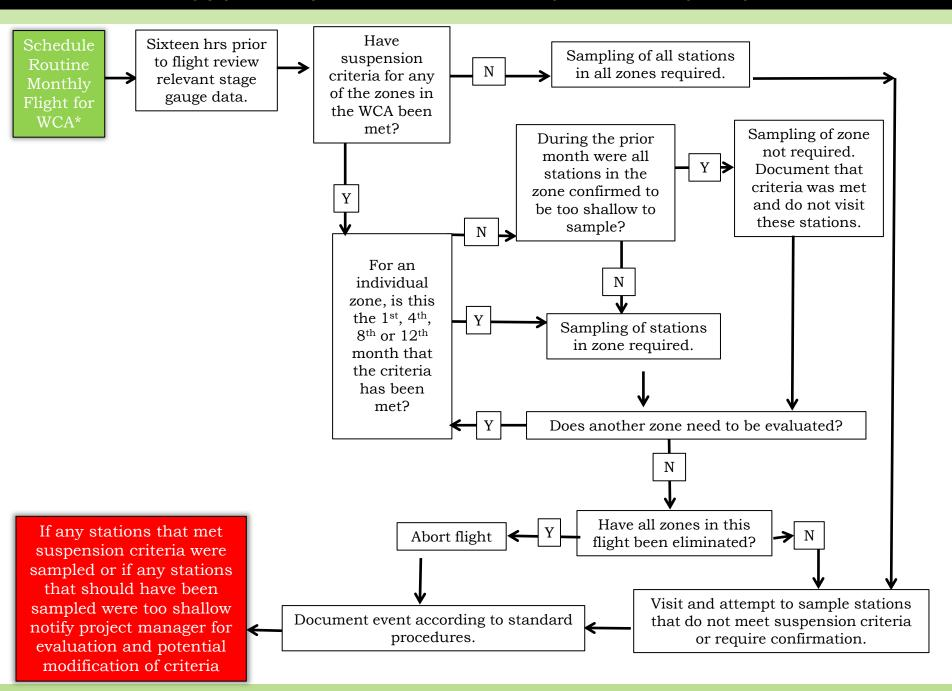
- Review established zone criteria for WCA marsh stage gauges
- Two zones in WCA1
- Five zones in WCA2A
- Seven zones in WCA3A
- One zone in WCA3B
- If criteria for a zone are met
  - Confirm dry conditions with station visit on existing flight
    - If confirmed, suspend sampling at specified stations
    - If a station remains deep enough to sample, keep routine sampling until no longer possible
  - Revisit every fourth month to validate and assess (Months 1, 4, 8, 12)







#### SOUTH FLORIDA WATER MANAGEMENT DISTRICT



## Application in 2011

- At the May 2011 meeting the TOC approved a request to implement the strategy during the severe drought
- Of nine flights in June, six were able to be cancelled and the remaining stations visited and collected on just three trips
- This saved in excess of 18 hours of helicopter time and more than 100 hours of staff time

### Benefits of Low Water Guidance

- Budgetary climate requires constant review of helicopter usage throughout the District
- Leverages remote network and allows staff to prioritize stations for flights
- Low water events present certain challenges and risks, including fire, that are lessened using this strategy
- Will reduce costs associated with helicopters, particularly during droughts
  - □ In 2007, 27 of 168 (16%) zone-events could have been avoided
  - In May 2007 only 4 of 14 zones would have been visited saving approximately \$10,000 in helicopter costs

## Issues Implementing Guidance

- This design will require staff to visit "dry" areas at least on a quarterly basis
- This design depends heavily on stage gauge data being available through Everglades Depth Estimation Network (EDEN) and other sources
  - Many gauges cease to report at a specific depth and thus provide no data to the database; interpreting this is difficult and we are working to rectify

## Request

The District requests that the TOC approve this guidance, with the understanding that periodic updates and modifications may be needed

## Visual Assessment of Vegetation During Monitoring

- Currently District staff on EVPA flights collect meta-data concerning the vegetation at each site
- This qualitative meta-data has little quantitative value
  - □ Ill defined sampling methodology (No SOP or QA)
  - Inconsistent assessment criteria
  - No defined objective
  - No defined end user or purpose

#### SOUTH FLORIDA WATER MANAGEMENT DISTRICT

oject: EVPA Date: 9-9-4				Collectors and Tasks					
P#: 57533				RCLUBELISKY Notes / South					
Pilot: Alex (SFWMO) Weather: Pt Couly MEAD HIST BI WIND SE STOKE				1423 Ginbs/ Dipth medsel mits / Processing					
neral Information: DCS = depth to consolidated substr		ue + .03 m to account for	length of tip of PVC p	ole.					
Equipment 'i		1964 89	ti -	Acid		SQ4		HNO3	
icket #'s: 5TA 7	DI- 3(57	3288		Lot#	504 POS 1	635026	639	Blank	
y#'s: < 1 ( ) er: Graduated PVC pole, syringes	1		ļ.,	Bt. Size 60 ml	Sample	Blank U	Sample 5	5 Blatik	
45um filters Mfg What ma				120 ml	5 130 -	7550			
Filter Lot#- DiZM				250 ml	16	j & ""			
Sample # Collection time/ Collector	Processing time/processor	Site name	Sample type (SP, EB, FCEB, RS)	Corrected DCS (m)	Tdepth (depth of water column) (m)	Amount of suspended solids (NV, L, M, H)	pH<2? (Y/N)	Approx, dis. from collect site to helicopter (m	
	157 11423	CR 316	56	0.34	0.28	NV	Y	23	
scription of Site: 14 3F U 3	at coluted		<del></del>	2112					
/	10 9 9 9 9 9 9								
nal SloughV N	Marsh Other				•				
	STATE OF THE STATE	Vegetation Belo	w enter amount of	Veg. as - D- Dense, M- N	foderate. S- Sparse	Sen Program Library N. S.	Secretary Control of the Control of		
		Some acceptance of the control of th		Andrew Company of the	discount of the line only we are a consequent of the con-	and the state of t	AS ASSESSMENT OF THE PARTY.	44 47	
wgrass Y) Cattail M Lily M Pe	eriphyton Bladderwort_	Pickerel Weed	Rush	Other		a di terbe, i la milita di Valenda dita, minis ducci i fe.			
<u> </u>		The second secon	Rush			a di tanàn ao amin'ny saratra dia mandritra dia mandritra dia mandritra dia mandritra dia mandritra dia mandri			
mple desc./comments: Dk. Yellow color	Mod, Yellow Lt.	Pickerel Weed	Rush						
mple desc./comments: Dk. Yellow color	Mod, Yellow Lt.	Pickerel Weed Yellow Colorle	Rush	Other_					
mple desc./comments: Dk. Yellow color	Mod, Yellow Lt.	Pickerel Weed	Rush		10,6 V	ΝV	ГУ	25	
mple desc./comments: Dk. Yellow color_Other	Mod. Yellow Lt.	Pickerel Weed Yellow Colorle	Rush	Other_		ΝV	ГУ	25	
Other  3 9 0 5 1 1 5 5 1 5 5 5 5 5 5 5 5 5 5 5 5 5	Mod. Yellow Lt.  7 2 11 / 1423 et La Vecte	Pickerel Weed Yellow Colorle	Rush	Other_		NV	ГУ	25	
Other  3 9 0 5 1 1 5 5 1 5 5 5 5 5 5 5 5 5 5 5 5 5	Mod. Yellow Lt.  11 2 11 / 1423  et ∠5 Verten  Marsh Other	Pickeyel Weed Yellow V Colorie	Rushsss	Other	10.6 V	NV	ГУ	25	
Other  Other  Og S I Styll Scription of Site:  Slough	Mod. Yellow Lt.  1 2 (1 / / / 2 ?  et	Pickeyel Weed Yellow V Colorie	Rush_	Other  Other	の。らび Moderate, S-Sparse	VV	ГУ	25	
Other  Ot	Mod. Yellow Lt.  1 2 (1 / 423 et La Verte  Marsh Other  Periphyton Bladd	Pickeyel Weed Yellow Colorie  CA 3 17  Vegetation Belderwort Picker	Rush	Other	の。らび Moderate, S-Sparse	VV	ГУ	25	
Other  Ot	Mod. Yellow Lt.  1 2 (1 / 423 et La Verte  Marsh Other  Periphyton Bladd	Pickeyel Weed Yellow V Colorie	Rush	Other  Other	の。らび Moderate, S-Sparse	VV	ГУ	25	
Other  Ot	Mod. Yellow Lt.  1 2 1	Pickeyel Weed Yellow Colorie  CA 3 17  Vegetation Belderwort Picker	Rush	Other  Other	の。らび Moderate, S-Sparse	V V	I y	25	
other	Mod. Yellow Lt.  1 2 \ \	Pickeyel Weed Yellow Colorle  CA 317  Vegetation Belderwort Picker Yellow Colorle	Rush	Other  Other	の。らび Moderate, S-Sparse	NV L	I y	25	
other  Ot	Mod. Yellow Lt.  1 2 \ \ \ \ \ \ \ \ \ \ \ \ \ \ \ \ \ \ \	Pickeyel Weed Yellow Colorie  CA 3 17  Vegetation Belderwort Picker	Rush SS  Ow, enter amount of the Weed SS  OSS	Other	10,6 V Moderate, S-Sparse	V V	I y		
other	Mod. Yellow Lt.  1 2 \ \	Pickeyel Weed Yellow Colorle  CA 317  Vegetation Belderwort Picker Yellow Colorle	Rush SS  Ow, enter amount of the Weed SS  OSS	Other	10,6 V Moderate, S-Sparse	L L	I y		
other  Ot	Mod. Yellow Lt.  1 2 \ \ \ \ \ \ \ \ \ \ \ \ \ \ \ \ \ \ \	Pickeyel Weed Yellow Colorle  CA 317  Vegetation Belderwort Picker Yellow Colorle	Rush SS  Ow, enter amount of the Weed SS  OSS	Other	10,6 V Moderate, S-Sparse	N V	I y		
other  Ot	Mod. Yellow Lt.    1	Pickeyel Weed Yellow V Colorle  CA 3 17  Vegetation Belderwort Picker Yellow V Colorle	Rush SS  OW, enter amount of el Weed SS  SF	Other	O.6 V Moderate, S-Sparse	N V	I y		
mple desc./comments: Dk. Yellow color  Other  Comments: Dk. Yellow color  Other  Comments: Ch. Yellow color  Other  Slough  Cattail Pol Lily  mple desc./comments: Dk. Yellow color  Other  Comments: Dk. Yellow color  Other  Scription of Site: 1923 F. U. Secription of Site: 1923 F	Mod. Yellow Lt.  1 2   1   1   4   2    Lt. Warsh Other  Periphyton Bladd  Mod. Yellow Lt.  2 2 7   1   4   2    Marsh Other	Pickeyel Weed Yellow V Colorle    CA 3   7	Rush SS  OW, enter amount of el Weed SS  SF	Other	O. 6 V  Moderate, S-Sparse  J. 48  Moderate, S-Sparse	N V	I Y		
mple desc./comments: Dk. Yellow color  Other  Other  Other  Other  Other  Other  Other  Other  Scription of Site: (923 FLV) Series  Inal Slough In Lily Imple desc./comments: Dk. Yellow color Other  Other  Other  Scription of Site: (923 FLV) Series  Siough In Siough	Mod. Yellow Lt.  1 2   1   1   4   2    Lt.  Warsh Other  Periphyton Bladd  Mod. Yellow Lt.  2 2 7   1   4   2    Marsh Other  Periphyton Bladd  Mod. Yellow Lt.	Pickeyel Weed Yellow V Colorle    CA 3   7	Rush SS  OW, enter amount of el Weed SS  Ow, enter amount of el Weed	Other	O. 6 V  Moderate, S-Sparse  J. 48  Moderate, S-Sparse	N V	I Y		
mple desc./comments: Dk. Yellow color  Other  Scription of Site: (923 FLV) Seription of Site: (923 FLV)	Mod. Yellow Lt.  1  2	Pickeyel Weed Yellow V Colorle    C A 3   7    Vegetation Below V Colorle   C A 3   9    Vegetation Below V Colorle   C A 3   9    Vegetation Below V Colorle   C A 3   9	Rush SS  OW, enter amount of el Weed SS  Ow, enter amount of el Weed	Other	O. 6 V  Moderate, S-Sparse  J. 48  Moderate, S-Sparse	N V	I Y		

Date 5.9.11

Pg/of3

## Actions

- As meta-data this change should not require TOC approval
- The collection of this meta-data by SFWMD staff during water quality monitoring will end September 30, 2011
- The District is willing to meet with interested agency scientists to develop goals and methods that will specify
  - Objectives
  - Work Products
  - Standardized Method(s)
  - End User(s)
  - Start and End Dates