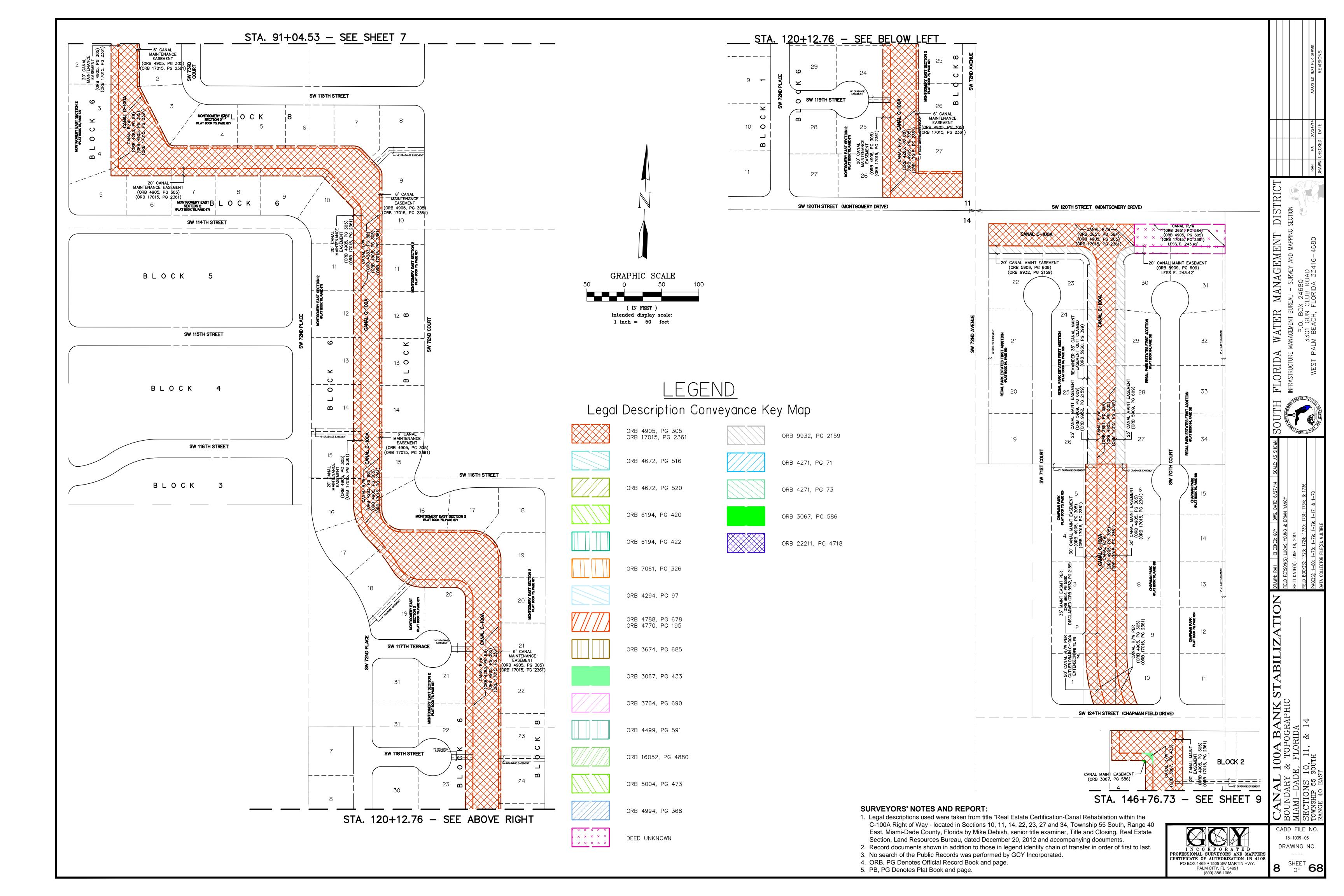
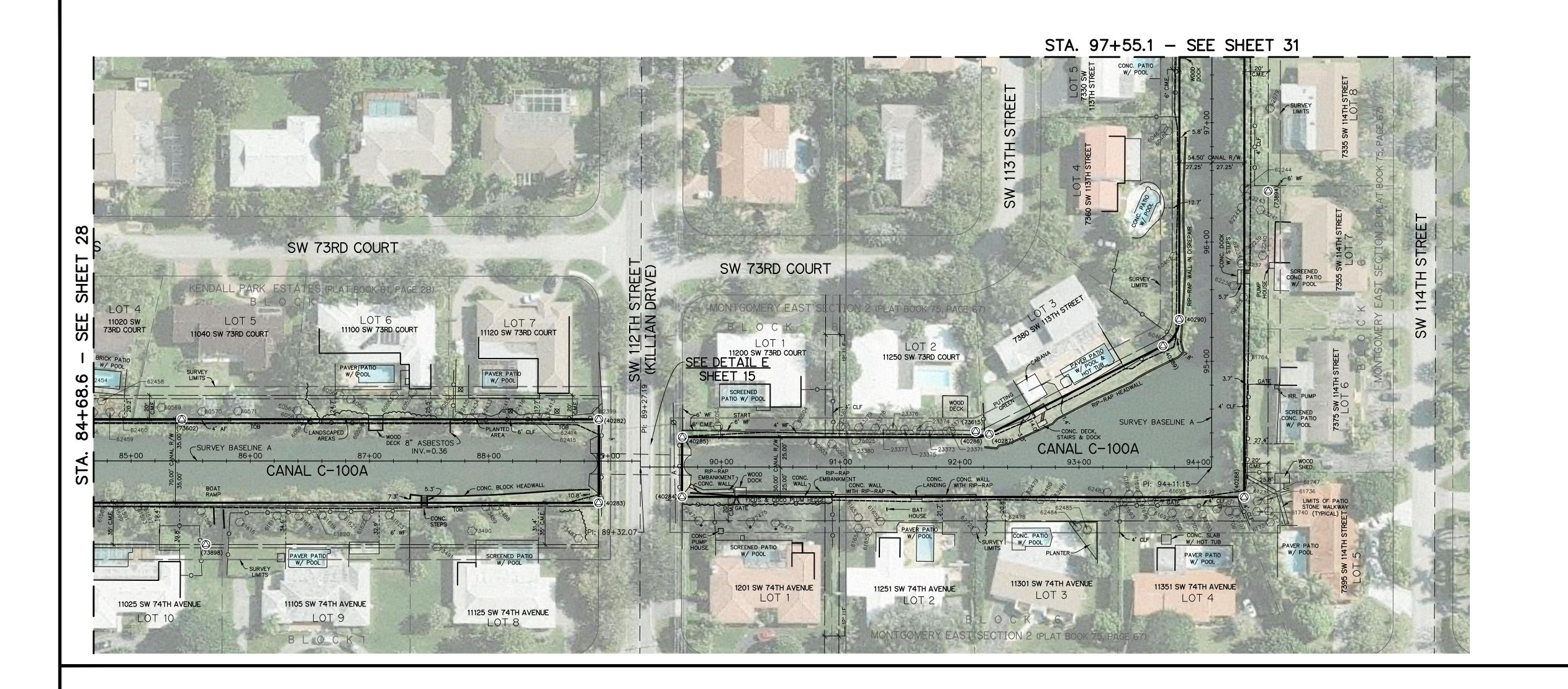


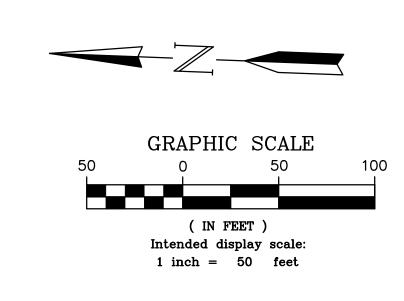
PO BOX 1469 • 1505 SW MARTIN HWY. PALM CITY, FL 34991

5. PB, PG Denotes Plat Book and page.

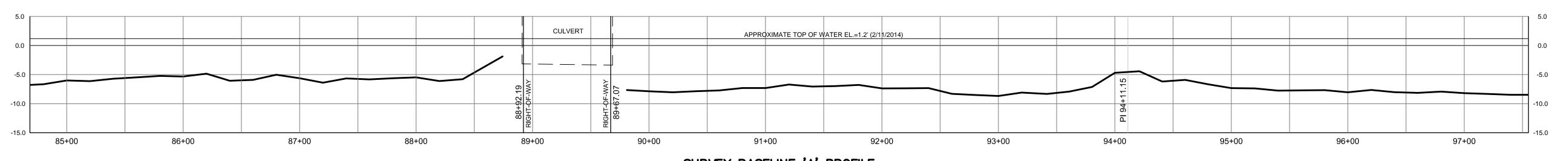
CADD FILE NO. 13-1009-06 DRAWING NO. 7 SHEET 68







FOR TREE INFORMATION SEE SHEET 67 & SHEET 68



SURVEY BASELINE 'A' PROFILE

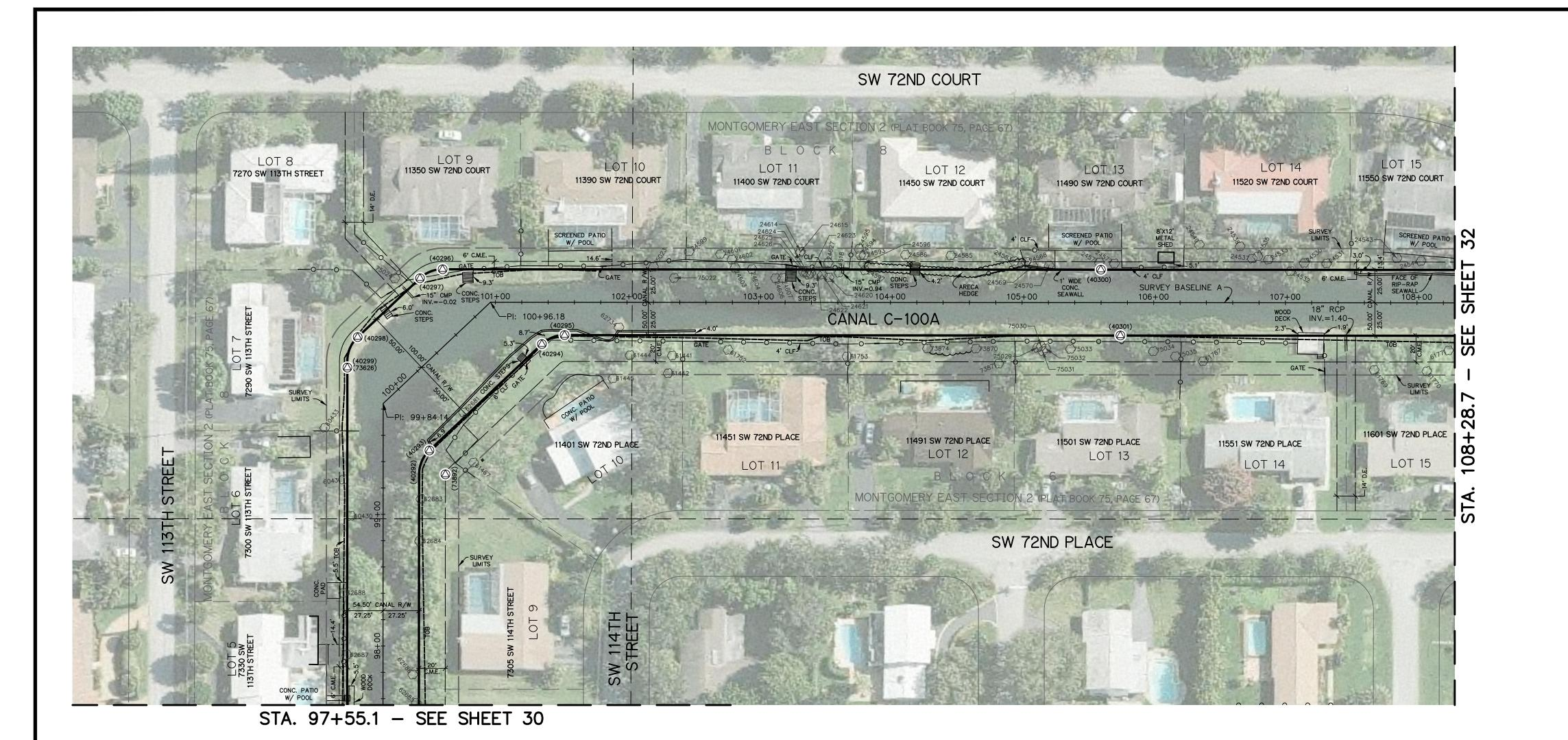
(Intended Horizontal Display Scale: 1"=50')

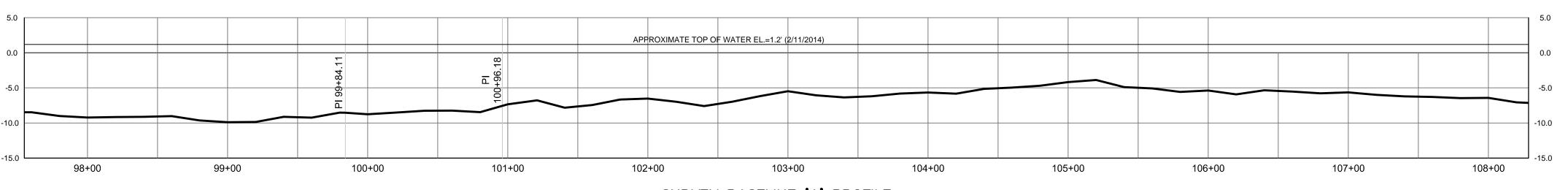
(Intended Vertical Display Scale: 1"=5')

INCORPORATED
PROFESSIONAL SURVEYORS AND MAPPERS
CERTIFICATE OF AUTHORIZATION LB 4108
PO BOX 1469 • 1505 SW MARTIN HWY.
PALM CITY, FL 34991
(800) 386-1066

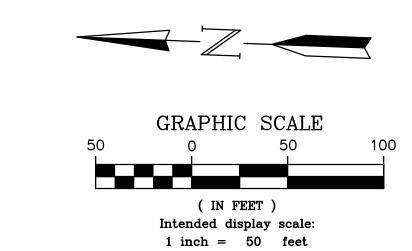
CANAL 100A BANK STABILI
BOUNDARY & TOPOGRAPHIC
MIAMI-DADE, FLORIDA
SECTIONS 10, 11, & 14
TOWNSHIP 55 SOUTH CADD FILE NO. DRAWING NO. 30 OF 68

13-1009-06





SURVEY BASELINE 'A' PROFILE
(Intended Horizontal Display Scale: 1"=50')
(Intended Vertical Display Scale: 1"=5')



: NI 1	NI = web.*		E INFORMA		Ci 0 D - 1 -1
int Number	Northing	Easting	<u>Latitude</u>	Longitude	Size & Description
24530	483988.15	882851.83	N25°39'48.679"	W80°18'42.455"	60" Areca Palm
24531	483971.18	882852.11	N25°39'48.511"	W80°18'42.453"	60" Areca Palm
24532	483998.42	882845.16	N25°39'48.781"	W80°18'42.528"	10" Cassia Javanica
24533	484015.59	882853.27	N25°39'48.95"	W80°18'42.438"	10" Coconut
24535	484023.61	882855.37	N25°39'49.03"	W80°18'42.415"	4" Plumaria
24537	484027.78	882853.64	N25°39'49.071"	W80°18'42.433"	10" Coconut
24538	484037.37	882862.56	N25°39'49.166"	W80°18'42.335"	4" Areca Palm
24540	484068.37	882862.56	N25°39'49.473"	W80°18'42.333"	60" Areca Palm
24543	483917.92	882858.03	N25°39'47.983"	W80°18'42.392"	10" Traveler Palm
24544	483899.57	882856.64	N25°39'47.801"	W80°18'42.408"	14" Traveler Palm
24568	484199.24	882844.50	N25°39'50.77"	W80°18'42.524"	12" Coconut
24569	484194.05	882841.59	N25°39'50.719"	W80°18'42.556"	12" Coconut
24570	484181.80	882842.48	N25°39'50.597"	W80°18'42.547"	12" Coconut
24571	484143.73	882846.26	N25°39'50.22"	W80°18'42.507"	12" Coconut
24572	484132.27	882845.88	N25°39'50.106"	W80°18'42.512"	13" Coconut
24583	484208.32	882844.77	N25°39'50.86"	W80°18'42.52"	12" Chinese Fan Palm
24585	484256.72	882847.24	N25°39'51.339"	W80°18'42.49"	12" Royal Palm
24586	484291.06	882846.54	N25°39'51.679"	W80°18'42.496"	20" Royal Palm
24593	484322.63	882844.88	N25°39'51.992"	W80°18'42.512"	10" Queen Palm
24594	484325.18	882844.79	N25°39'52.017"	W80°18'42.513"	12" Coconut
24595	484326.49	882849.64	N25°39'52.03"	W80°18'42.46"	10" Coconut
24596	484322.75	882838.65	N25°39'51.993"	W80°18'42.58"	10" Coconut
24597	484321.52	882833.61	N25°39'51.981"	W80°18'42.635"	12" Coconut
24599	484455.36	882842.79	N25°39'53.307"	W80°18'42.528"	36" Royal Poinciana
24601	484431.58	882841.64	N25°39'53.071"	W80°18'42.541"	14" Queen Palm
24602	484422.78	882837.92	N25°39'52.984"	W80°18'42.583"	14" Queen Palm
24603	484420.18	882831.71	N25°39'52.959"	W80°18'42.651"	72" Ficus
24604	484407.26	882831.28	N25°39'52.831"	W80°18'42.656"	24" Ficus
24606	484389.07	882825.04	N25°39'52.651"	W80°18'42.725"	36" Bishopwood
24607	484383.67	882825.36	N25°39'52.598"	W80°18'42.722"	16" Bishopwood
24614	484370.89	882845.89	N25°39'52.47"	W80°18'42.499"	20" Bismark
24615	484371.21	882845.09	N25°39'52.473"	W80°18'42.507"	18" Norfolk Pine
24618	484340.98	882830.88	N25°39'52.174"	W80°18'42.664"	8" Chinese Fan Palm
24620	484348.55	882827.03	N25°39'52.25"	W80°18'42.706"	24" Bishopwood
24621	484353.58	882828.90	N25°39'52.299"	W80°18'42.685"	16" Bishopwood
24622	484357.56	882829.24	N25°39'52.339"	W80°18'42.681"	20" Bishopwood
24623	484362.54	882829.68	N25°39'52.388"	W80°18'42.676"	6" Bishopwood
24624	484364.07	882828.53	N25°39'52.403"	W80°18'42.689"	12" Bishopwood
24625	484366.03	882829.99	N25°39'52.423"	W80°18'42.673"	12" Bishopwood
24626	484367.97	882830.66	N25°39'52.442"	W80°18'42.665"	18" Bishopwood
24627	484349.55	882838.17	N25°39'52.259"	W80°18'42.584"	14" Washingtonia Palr
60430	484704.56	882632.23	N25°39'55.786"	W80°18'44.815"	4" Schefflera
60431	484711.30	882659.68	N25°39'55.851"	W80°18'44.514"	13" Royal Poinciana
60433	484726.86	882698.37	N25°39'56.003"	W80°18'44.09"	12" Coconut
61441	484465.22	882763.23	N25°39'53.408"	W80°18'43.397"	12" Queen Palm
61442	484467.81	882749.68	N25°39'53.435"	W80°18'43.544"	4" Mango
61444	484497.22	882762.25	N25°39'53.725"	W80°18'43.405"	6" Mango
61445	484509.56	882744.19	N25°39'53.849"	W80°18'43.602"	8" Guava
61467	484612.94	882676.26	N25°39'54.876"	W80°18'44.339"	48" Royal Poinciana
61752	484422.96	882769.19	N25°39'52.989"	W80°18'43.334"	10" Mango
61753	484332.55	882767.71	N25°39'52.094"	W80°18'43.355"	24" Live Oak
61767	484062.17	882774.35	N25°39'49.416"	W80°18'43.298"	36" Black Olive
61769	483931.99	882772.66	N25°39'48.126"	W80°18'43.324"	24" Mango
61770	483892.06	882773.23	N25°39'47.731"	W80°18'43.32"	24" Mango
61771	483876.16	882789.60	N25°39'47.573"	W80°18'43.142"	14" Hat Palm
62681	484621.76	882714.33	N25°39'54.961"	W80°18'43.922"	30" Royal Poinciana
62683	484651.86	882647.11	N25°39'55.263"	W80°18'44.655"	72" Banyan
62684	484651.71	882615.23	N25°39'55.263"	W80°18'45.003"	32" Banyan
62686	484652.93	882513.63	N25°39'55.28"	W80°18'46.114"	48" Banyan
62687	484703.58	882526.70	N25°39'55.781"	W80°18'45.968"	18" Live Oak
62688	484707.78	882573.70	N25°39'55.821"	W80°18'45.454"	54" Ficus
62734	484506.44	882782.99	N25°39'53.816"	W80°18'43.178"	10" Pond Cypress
73870	484234.90	882777.16	N25°39'51.126"	W80°18'43.257"	8" Coconut
73871	484217.18	882766.62	N25°39'50.951"	W80°18'43.374"	24" Cassia
73874	484271.75	882776.01	N25°39'51.491"	W80°18'43.268"	8" Coconut Palm
75022	484466.02	882822.17	N25°39'53.413"	W80°18'42.752"	12" Royal Poinciana
75023	484482.03	882830.03	N25°39'53.571"	W80°18'42.666"	10" Ligustrum
75024	484677.97	882813.71	N25°39'55.513"	W80°18'42.833"	30" Norfolk Pine
75029	484188.27	882779.81	N25°39'50.664"	W80°18'43.231"	12" Queen Palm
75030	484185.52	882781.09	N25°39'50.637"	W80°18'43.217"	8" Queen Palm
75031	484184.18	882777.36	N25°39'50.624"	W80°18'43.258"	8" Queen Palm
75031	484181.98	882779.50	N25°39'50.602"	W80°18'43.235"	4" Mahogany
					- ·
75033	484163.24	882779.70	N25°39'50.417"	W80°18'43.234" W80°18'43.23"	8" Mahogany 15" Royal Poinciana
75034	484100.16	882780.39	N25°39'49.792"		1 1 5 5



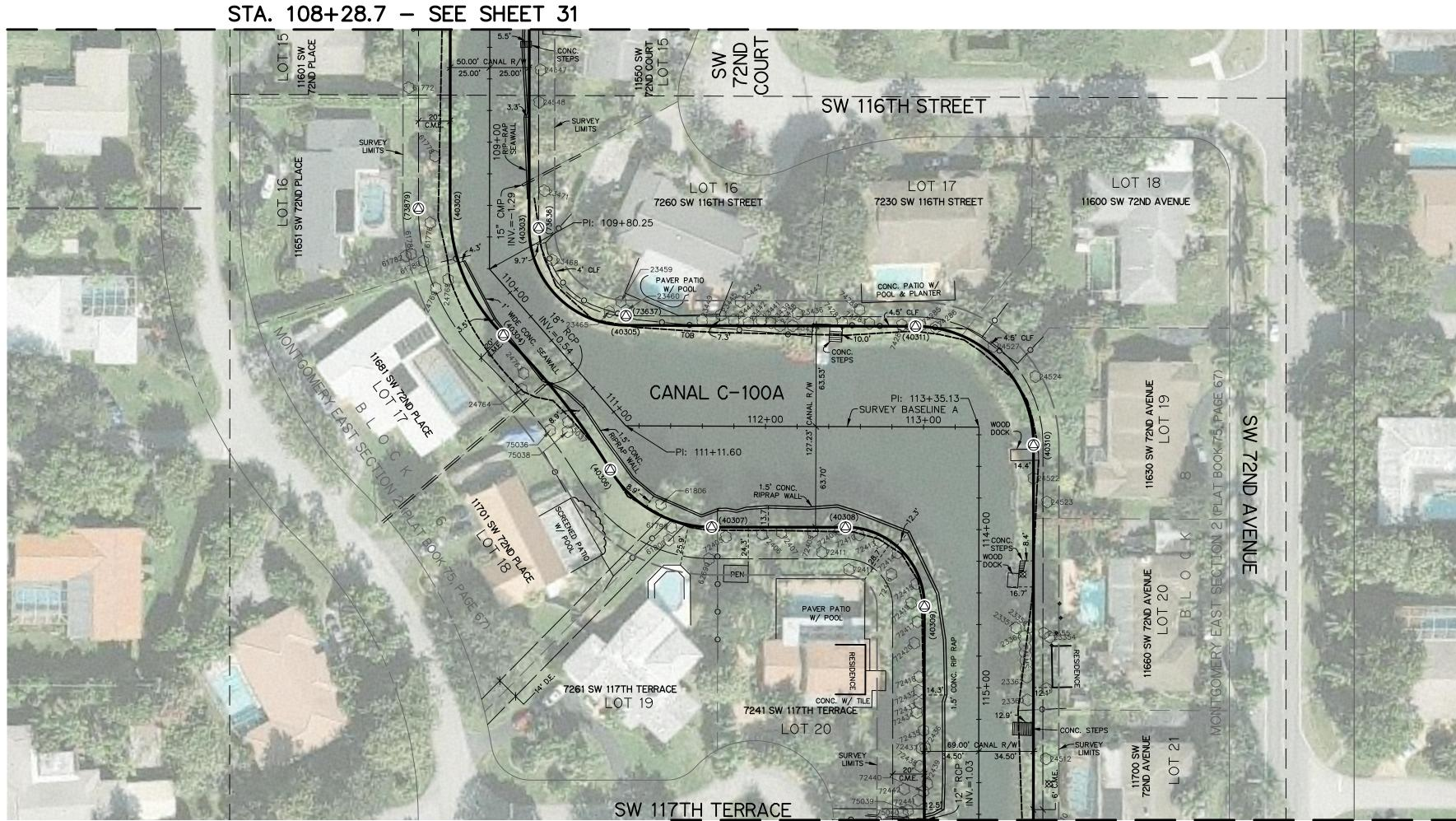
CANAL 100A BANK STABILI

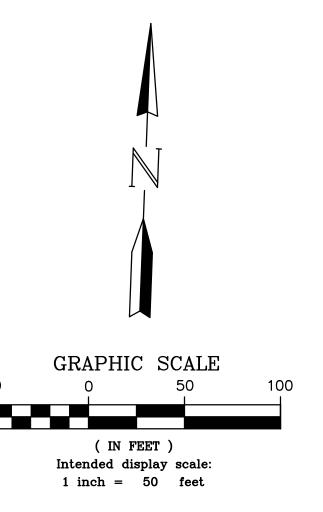
Solving Boundary & Topographic

MIAMI-DADE, FLORIDA

Sections 10, 11, & 14

RANGE 40 EAST





STA. 115+83.65 - SEE SHEET 33

5.0								5.0
			APPRO	OXIMATE TOP OF WATER EL.=1.2' (2/11/2014)			
0.0					m			0.0
					35.13			
-5.0					13+3			-5.0
40.0		0.25	1.60		-			
-10.0		8+6	+ + +					-10.0
-15.0		10	7					-15.0
-13.0	109+00	110+00	111+00	112+00	113+00	114+00	115+00	-15.0

SURVEY BASELINE 'A' PROFILE
(Intended Horizontal Display Scale: 1"=50')
(Intended Vertical Display Scale: 1"=5')

23363	483504.27	883178.36	N25°39'43.869"	W80°18'38.914"	4" Areca Palm
23436	483700.49	883027.39	N25°39'45.82"	W80°18'40.553"	8" Coconut
23437	483692.70	883024.65	N25°39'45.743"	W80°18'40.583"	10" Coconut
23438	483692.39	883016.55	N25°39'45.741"	W80°18'40.672"	11" Coconut
23439	483694.06	883010.71	N25°39'45.758"	W80°18'40.736"	11" Coconut
23441	483695.57	883004.68	N25°39'45.773"	W80°18'40.801"	10" Coconut
23442	483693.54	882996.63	N25°39'45.753"	W80°18'40.89"	10" Coconut
23443	483706.76	882990.81	N25°39'45.884"	W80°18'40.953"	9" Montgomery
23444	483694.89	882987.16	N25°39'45.767"	W80°18'40.993"	14" Washingtonia Palm
23445	483697.77	882979.06	N25°39'45.796"	W80°18'41.081"	12" Washingtonia Palm
23449	483693.89	882967.23	N25°39'45.758"	W80°18'41.211"	8" Montgomery
23459	483703.79	882915.41	N25°39'45.859"	W80°18'41.777"	10" Queen Palm
23460	483698.46	882919.19	N25°39'45.806"	W80°18'41.736"	10" Queen Palm
23465	483697.35	882908.22	N25°39'45.795"	W80°18'41.856"	8" Cabada Palm
23468	483728.33	882870.94	N25°39'46.104"	W80°18'42.261"	12" Coconut
23471	483772.10	882864.46	N25°39'46.538"	W80°18'42.33"	10" Coconut
24512	483425.18	883195.20	N25°39'43.085"	W80°18'38.735"	8" Mango
24522	483602.16	883180.46	N25°39'44.839"	W80°18'38.886"	24" Norfolk Pine
24523	483587.44	883189.64	N25°39'44.692"	W80°18'38.786"	6" Lychee
24524	483666.45	883179.31	N25°39'45.475"	W80°18'38.895"	28" Royal Poinciana
24527	483684.47	883151.99	N25°39'45.655"	W80°18'39.192"	24" Mango
24547	483848.34	882859.11	N25°39'47.293"	W80°18'42.384"	40" Fishtail Palm
24548	483827.90	882858.93	N25°39'47.091"	W80°18'42.387"	20" Rubber Tree
24763	483656.19	882855.65	N25°39'45.391"	W80°18'42.432"	22" Black Olive
24764	483646.12	882854.94	N25°39'45.291"	W80°18'42.441"	22" Black Olive
24768	483713.63	882805.63	N25°39'45.962"	W80°18'42.976"	4" Alexander
24769	483707.88	882798.17	N25°39'45.905"	W80°18'43.058"	4" Alexander
61772	483833.93	882776.19	N25°39'47.155"	W80°18'43.291"	14" Queen Palm
61776	483748.96	882793.01	N25°39'46.313"	W80°18'43.112"	13" Coconut
61778	483791.29	882794.40	N25°39'46.732"	W80°18'43.094"	36" Fishtail
61780	483724.58	882789.60	N25°39'46.071"	W80°18'43.15"	4" Christmas Palm
61781	483728.97	882781.67	N25°39'46.115"	W80°18'43.237"	4" Christmas Palm
61782	483727.43	882778.45	N25°39'46.1"	W80°18'43.272"	4" Christmas Palm
61799	483562.42	882952.75	N25°39'44.457"	W80°18'41.377"	12" Coconut
61800	483554.27	882951.43	N25°39'44.376"	W80°18'41.392"	14" Washingtonian
61806	483576.76	882945.66	N25°39'44.599"	W80°18'41.453"	36" Bamboo
62690	483543.36	882977.29	N25°39'44.267"	W80°18'41.109"	12" Washingtonian
72405	483557.76	882987.55	N25°39'44.409"	W80°18'40.997"	10" Coconut
72406	483560.24	883010.22	N25°39'44.432"	W80°18'40.749"	12" Coconut
72407	483561.89	883022.39	N25°39'44.448"	W80°18'40.616"	12" Coconut
72408	483562.99	883042.20	N25°39'44.458"	W80°18'40.399"	10" Coconut
72409	483565.27	883059.04	N25°39'44.479"	W80°18'40.215"	8" Coconut
72410	483562.11	883071.55	N25°39'44.448"	W80°18'40.078"	12" Coconut
72411	483550.28	883048.56	N25°39'44.332"	W80°18'40.33"	12" Mango
72412	483540.02	883066.06	N25°39'44.229"	W80°18'40.14"	4" Alexander
72413	483558.62	883084.34	N25°39'44.412"	W80°18'39.939"	9" Coconut
72414	483551.68	883096.35	N25°39'44.343"	W80°18'39.808"	8" Coconut
72415	483532.66	883108.98	N25°39'44.154"	W80°18'39.671"	18" Coconut
72416	483538.21	883093.09	N25°39'44.21"	W80°18'39.844"	20" Sappodilla
72417	483508.68	883110.63	N25°39'43.916"	W80°18'39.654"	7" Coconut
72418	483473.95	883113.18	N25°39'43.572"	W80°18'39.628"	8" Coconut
72419	483520.42	883106.23	N25°39'44.033"	W80°18'39.702"	22" Mango
72420	483495.18	883109.22	N25°39'43.783"	W80°18'39.67"	30" Royal Poinciana
72432	483465.22	883113.00	N25°39'43.486"	W80°18'39.631"	28" Bottle Brush
72433	483457.29	883113.69	N25°39'43.407"	W80°18'39.624"	14" Coconut
72434	483451.37	883112.48	N25°39'43.349"	W80°18'39.637"	36" Bottle Brush
72435	483440.13	883117.15	N25°39'43.237"	W80°18'39.587"	10" Queen Palm
72436	483428.99	883118.62	N25°39'43.127"	W80°18'39.571"	12" Coconut
72437	483428.76	883116.20	N25°39'43.124"	W80°18'39.598"	4" Bottle Brush
72438	483417.50	883115.59	N25°39'43.013"	W80°18'39.605"	18" Bottle Brush
72439	483406.35	883120.79	N25°39'42.902"	W80°18'39.549"	5" Christmas Palm
72440	483401.69	883118.61	N25°39'42.856"	W80°18'39.573"	15" Coconut
72441	483395.87	883115.26	N25°39'42.799"	W80°18'39.61"	6" Coconut
72442	483402.61	883106.37	N25°39'42.866"	W80°18'39.707"	20" Norfolk Pine
74282	483695.91	883055.96	N25°39'45.774"	W80°18'40.241"	8" Coconut
74283	483696.04	883073.12	N25°39'45.774"	W80°18'40.054"	8" Coconut
74284	483695.86	883093.70	N25°39'45.771"	W80°18'39.829"	8" Coconut
74285	483695.99	883105.36	N25°39'45.772"	W80°18'39.701"	8" Coconut
74286	483695.00	883115.13	N25°39'45.762"	W80°18'39.594"	8" Coconut
	483704.49	883066.59	N25°39'45.858"	W80°18'40.124"	9" Queen Palm
74289	483620.95	882873.82	N25°39'45.041"	W80°18'42.236"	14" Chinese Fan Palm
74289 75036	1 .0002			W80°18'42.115"	12" Live Oak
	483626.31	882884.88	N25°39'45.093"	0000 10 42.113	IZ LIVE OUR
75036		882884.88 882884.77	N25°39'45.093" N25°39'45.034"	W80°18'42.116"	12" Live Oak
75036 75037	483626.31				

TREE INFORMATION

483502.20 | 883194.66 | N25°39'43.848" | W80°18'38.736"

483504.55 | 883190.90 | N25°39'43.871" | W80°18'38.777" |

483508.10 | 883181.57 | N25°39'43.907" | W80°18'38.879"

483507.21 | 883173.12 | N25°39'43.899" | W80°18'38.971" 483469.52 | 883193.87 | N25°39'43.524" | W80°18'38.747"

483461.92 | 883182.23 | N25°39'43.45" | W80°18'38.874" |

483473.59 883181.52 N25°39'43.565" W80°18'38.882"

Size & Description

20" Royal Palm

12" Queen Palm

12" Chinese Fan Palm 30" Schefflera

14" Live Oak

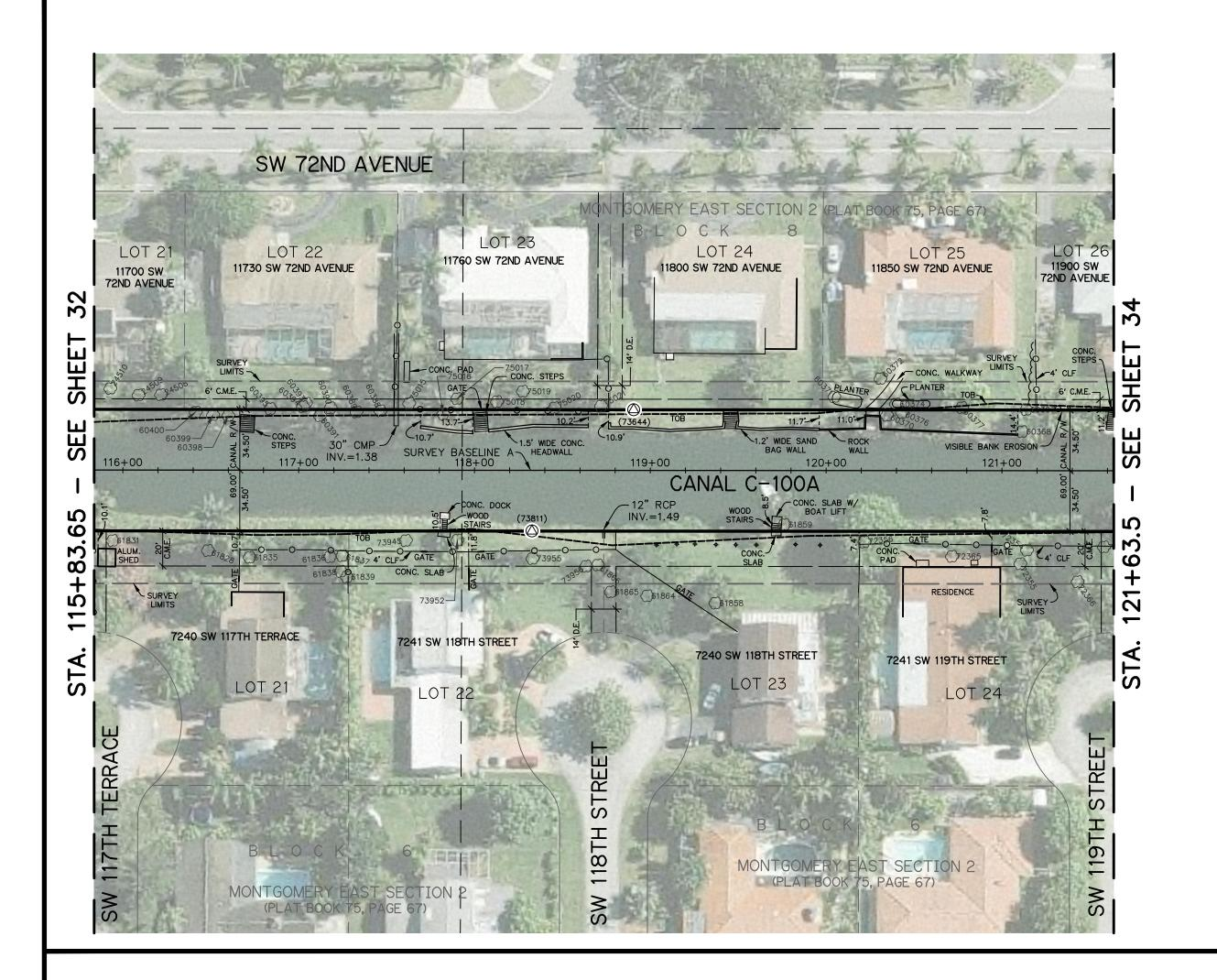
30" Gumbo Limbo

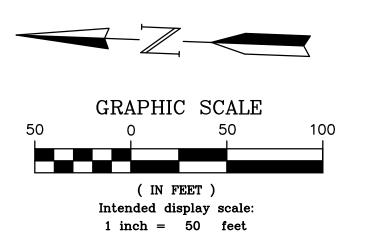
4" Areca Palm

 Point Number
 Northing
 Easting
 Latitude
 Longitude

INCORPORATED
PROFESSIONAL SURVEYORS AND MAPPERS
CERTIFICATE OF AUTHORIZATION LB 4108
PO BOX 1469 • 1505 SW MARTIN HWY.
PALM CITY, FL 34991
(800) 386-1066

CANAL 100A BANK STABILIZ
BOUNDARY & TOPOGRAPHIC
MIAMI-DADE, FLORIDA
SECTIONS 10, 11, & 14
TOWNSHIP 55 SOUTH CADD FILE NO. 13-1009-06 DRAWING NO. 32^{SHEET} 68





5											
	APPRO)	(IMATE TOP OF W	ATER EL.=1.2' (2/11	/2014)							
0											
-5											
-10											
15											
- ₁₅ 116+00	117	+00	118	+00	119	+00	120	+00	121	+00	

SURVEY BASELINE 'A' PROFILE

(Intended Horizontal Display Scale: 1"=50")

(Intended Vertical Display Scale: 1"=5")

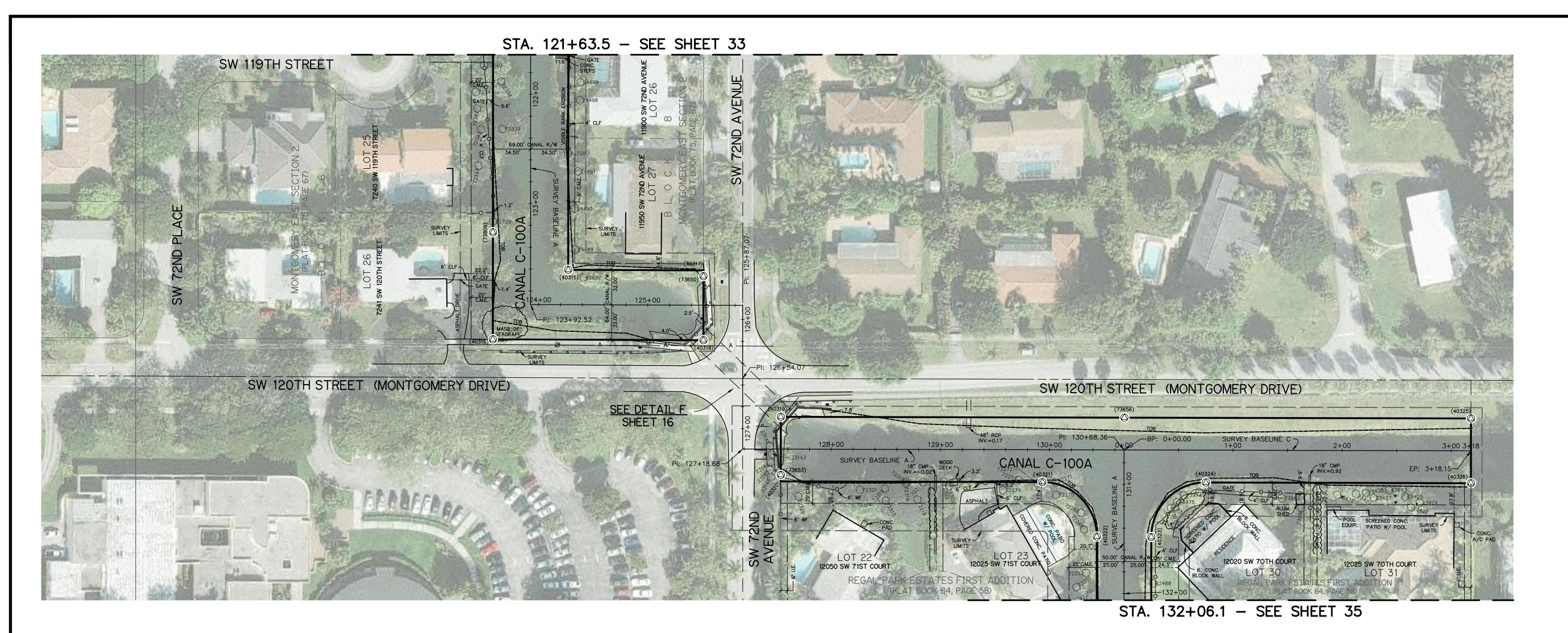
Data ta	A1		INFORMA [*]	T .	61 - 0 D 1 - 1
Point Number	Northing	<u>Easting</u>	<u>Latitude</u>	Longitude	Size & Description
24508	483348.527		N25°39'42.326"	W80°18'38.703"	4" Plumaria
24509	483361.231	883197.79	N25°39'42.451"	W80°18'38.71"	4" Sugar Apple
24510		883200.938	N25°39'42.612"	W80°18'38.675"	4" Mango
60367	482856.436		N25°39'37.451"	W80°18'38.618"	4" Bananas
60368	482858.313	883196.18	N25°39'37.47"	W80°18'38.756"	4" Bananas
60370	482935.455		N25°39'38.234"	W80°18'38.683"	10" Coconut
60371	482965.823		N25°39'38.534"	W80°18'38.577"	10" Triangle Palm
60372	482939.977	883223.267	N25°39'38.278"	W80°18'38.456"	5" Christmas Palm
60374	482930.664	883209.161	N25°39'38.186"	W80°18'38.61"	4" Bismark
60376	482926.975	883204.411	N25°39'38.15"	W80°18'38.662"	9" Foxtail
60377	482893.09	883208.514	N25°39'37.814"	W80°18'38.62"	36" Black Olive
60388	483223.449	883194.071	N25°39'41.087"	W80°18'38.759"	14" Gumbo Limbo
60389	483237.007	883192.921	N25°39'41.221"	W80°18'38.77"	10" Gumbo Limbo
60390	483251.859	883194.687	N25°39'41.368"	W80°18'38.75"	18" Gumbo Limbo
60391	483257.713	883189.977	N25°39'41.426"	W80°18'38.801"	10" Coconut
60393	483265.916	883196.72	N25°39'41.507"	W80°18'38.727"	10" Gumbo Limbo
60394	483267.555	883194.803	N25°39'41.524"	W80°18'38.748"	4" Thatch Palm
60395	483286.057	883192.903	N25°39'41.707"	W80°18'38.768"	16" Gumbo Limbo
60398	483309.851		N25°39'41.943"	W80°18'38.82"	14" Gumbo Limbo
60399	483318.517	883188.172	N25°39'42.029"	W80°18'38.818"	14" Gumbo Limbo
60400	483328.364	883189.439	N25°39'42.126"	W80°18'38.803"	14" Gumbo Limbo
61828	483318.453	883110.97	N25°39'42.032"	W80°18'39.661"	24" Royal Palm
61831	483372.792	883114.582	N25°39'42.57"	W80°18'39.619"	36" Bananas
61835	483294.618	883108.01	N25°39'41.796"	W80°18'39.695"	10" Ponytail Palm
61836	483248.943		N25°39'41.344"	W80°18'39.676"	12" Queen Palm
61837	483242.027	883110.012	N25°39'41.275"	W80°18'39.666"	12" Queen Palm
61838	483242.458		N25°39'41.28"	W80°18'39.763"	
	483238.927				12" Queen Palm
61839			N25°39'41.245"	W80°18'39.796"	4" Christmas Palm
61858	483028.889		N25°39'39.165"	W80°18'39.884"	24" Sappodilla
61859		883138.231	N25°39'38.792"	W80°18'39.382"	15" Gumbo Limbo
61864		883094.754	N25°39'39.55"	W80°18'39.853"	30" Royal Poinciana
61865	483088.607	883096.232	N25°39'39.756"	W80°18'39.836"	6" Live Oak
61866	483096.594	883111.23	N25°39'39.835"	W80°18'39.671"	6" Live Oak
72354	482852.992		N25°39'37.421"	W80°18'39.492"	6" Montgomery
72355	482856.513		N25°39'37.456"	W80°18'39.577"	6" Mango
72356	482945.597	883130.044	N25°39'38.338"	W80°18'39.474"	60" Ficus
72365	482895.509		N25°39'37.842"	W80°18'39.545"	8" Avacado
72366	482823.567	883112.109	N25°39'37.13"	W80°18'39.677"	36" Royal Poinciana
72367	482809.338	883132.407	N25°39'36.988"	W80°18'39.456"	12" Bishopwood
73945	483206.203	883121.062	N25°39'40.92"	W80°18'39.557"	6" Coconut Palm
73952	483176.922	883122.389	N25°39'40.63"	W80°18'39.545"	10" Lychee
73955	483133.868	883113.541	N25°39'40.204"	W80°18'39.644"	5" Live Oak
73956	483103.146	883110.407	N25°39'39.9"	W80°18'39.68"	5" Live Oak
75015	483207.281	883198.946	N25°39'40.926"	W80°18'38.706"	36" Live Oak
75016	483187.699	883193.751	N25°39'40.733"	W80°18'38.764"	10" Coconut
75017	483180.156	883202.655	N25°39'40.658"	W80°18'38.667"	30" Live Oak
75018	483157.46	883201.809	N25°39'40.433"	W80°18'38.678"	8" Coconut
75019	483142.956		N25°39'40.289"	W80°18'38.608"	18" Live Oak
75020	483124.535		N25°39'40.107"	W80°18'38.704"	12" Coconut

MANAGEMENT

CANAL 100A BANK STABILI
BOUNDARY & TOPOGRAPHIC
MIAMI-DADE, FLORIDA
SECTIONS 10, 11, & 14
TOWNSHIP 55 SOUTH

CADD FILE NO. 13-1009-06 DRAWING NO. INCORPORATED
PROFESSIONAL SURVEYORS AND MAPPERS
CERTIFICATE OF AUTHORIZATION LB 4108
PO BOX 1469 • 1505 SW MARTIN HWY.
PALM CITY, FL 34991
(800) 386-1066

33 OF 68



GRAPHIC SCALE Intended display scale: 1 inch = 50 feet

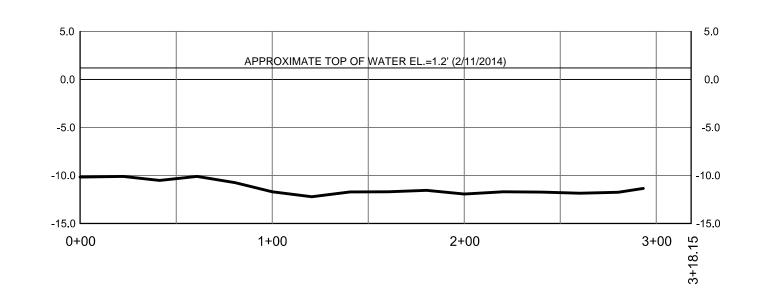
FOR TREE INFORMATION **SEE SHEET 68**

APPROXIMATE TOP OF WATER EL.=1.2' (2/11/2014) CULVERT 126+00 127+00 122+00 123+00 124+00 125+00 128+00 129+00 130+00 131+00 132+00

SURVEY BASELINE 'A' PROFILE

(Intended Horizontal Display Scale: 1"=50')

(Intended Vertical Display Scale: 1"=5')



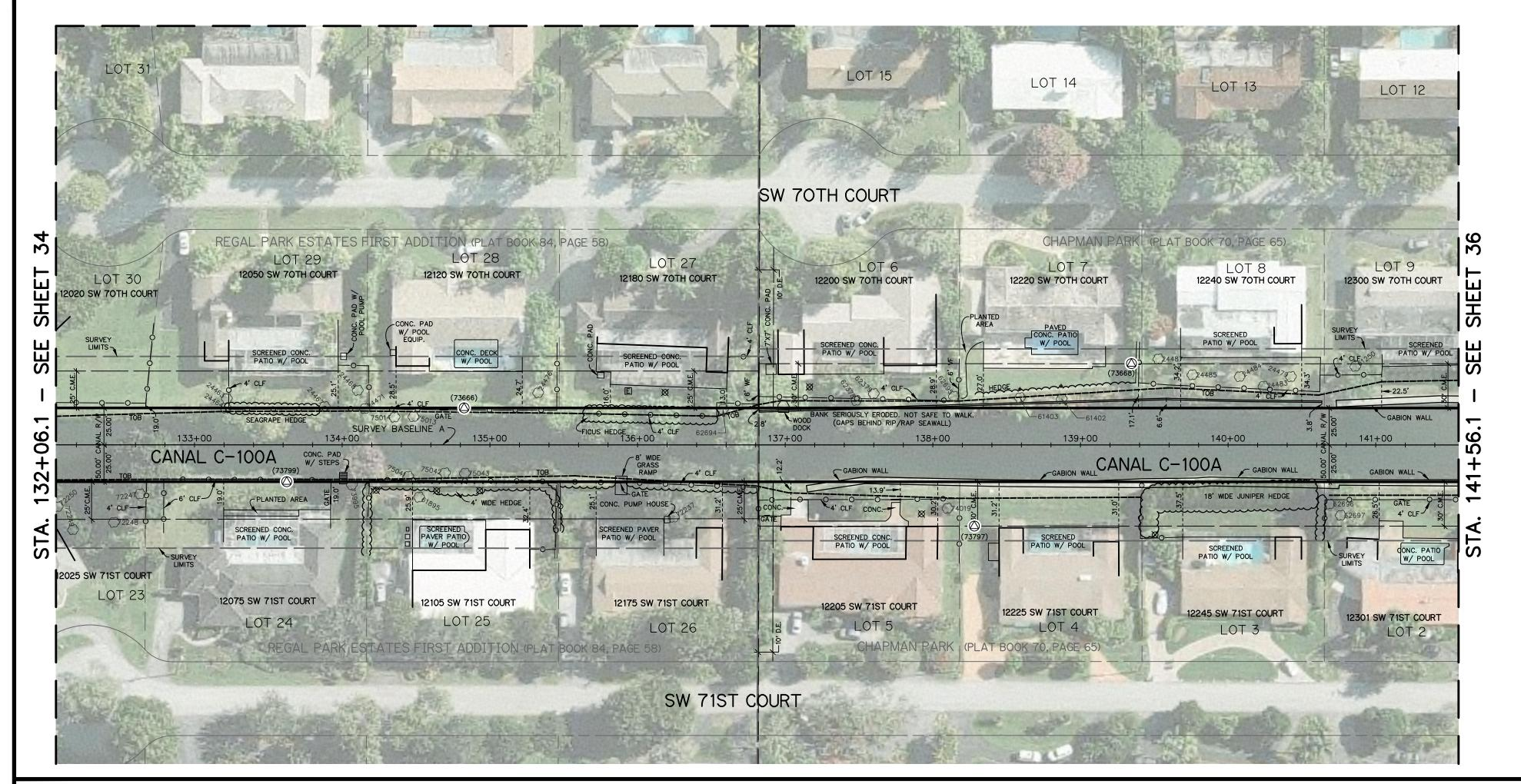
SURVEY BASELINE 'C' PROFILE

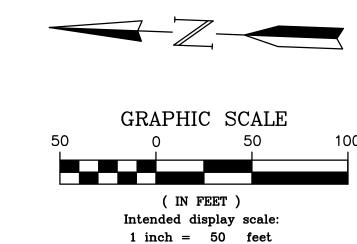
(Intended Horizontal Display Scale: 1"=50')

(Intended Vertical Display Scale: 1"=5')

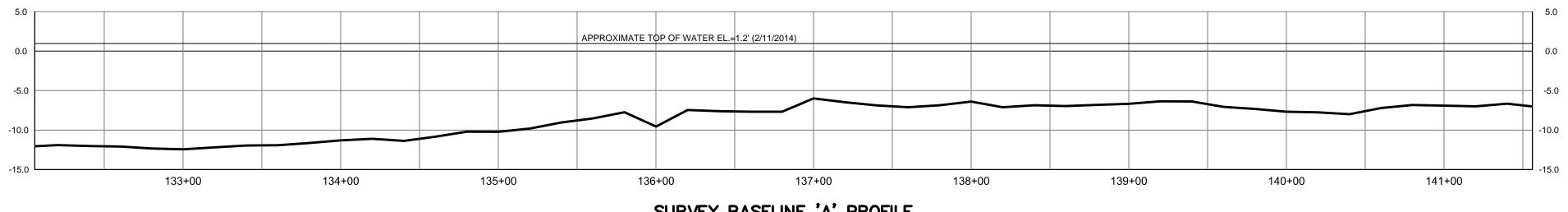
INCORPORATED
PROFESSIONAL SURVEYORS AND MAPPERS
CERTIFICATE OF AUTHORIZATION LB 4108
PO BOX 1469 • 1505 SW MARTIN HWY.
PALM CITY, FL 34991
(800) 386-1066

CANAL 100A BANK STABILI
BOUNDARY & TOPOGRAPHIC
MIAMI-DADE, FLORIDA
SECTIONS 10, 11, & 14
TOWNSHIP 55 SOUTH CADD FILE NO. 13-1009-06 DRAWING NO. **34** OF **68**





	TREE INFORMATION							
Point Number	Northing	Easting	<u>Latitude</u>	Longitude	Size & Description			
24463	482212.06	883774.43	N25°39'31.039"	W80°18'32.474"	14" Live Oak			
24464	482212.43	883767.95	N25°39'31.043"	W80°18'32.545"	24" Brazilian Pepper			
24467	482145.67	883771.53	N25°39'30.382"	W80°18'32.509"	4" Alexander			
24468	482123.71	883783.34	N25°39'30.164"	W80°18'32.381"	10" Star Fruit			
24471	482118.42	883771.24	N25°39'30.112"	W80°18'32.514"	24" Schefflera			
24476	482001.49	883786.38	N25°39'28.953"	W80°18'32.355"	16" Bismark			
24479	481492.48	883816.72	N25°39'23.91"	W80°18'32.053"	12" Red Maple			
24483	481510.87	883809.46	N25°39'24.093"	W80°18'32.131"	5" Lead Tree			
24484	481527.20	883815.45	N25°39'24.254"	W80°18'32.065"	10" Red Maple			
24485	481559.20	883815.45	N25°39'24.571"	W80°18'32.063"	10" Red Maple			
24487	481582.66	883825.30	N25°39'24.803"	W80°18'31.954"	5" Mango			
61250	481449.15	883825.40	N25°39'23.48"	W80°18'31.96"	24" Royal Poinciana			
61402	481647.11	883795.81	N25°39'25.443"	W80°18'32.272"	12" Queen Palm			
61403	481675.32	883795.53	N25°39'25.722"	W80°18'32.274"	12" Queen Palm			
61895	482079.47	883712.64	N25°39'29.729"	W80°18'33.157"	6" Foxtail Palm			
62378	481786.11	883789.39	N25°39'26.82"	W80°18'32.335"	24" Bottle Brush			
62379	481774.39	883794.49	N25°39'26.703"	W80°18'32.279"	24" Bottle Brush			
62694	481876.00	883780.04	N25°39'27.711"	W80°18'32.432"	60" Bishopwood			
62695	481720.18	883794.68	N25°39'26.166"	W80°18'32.281"	12" Chinese Fan Palm			
62696	481463.03	883731.53	N25°39'23.623"	W80°18'32.985"	24" Cassia Javanica			
62697	481455.18	883724.13	N25°39'23.545"	W80°18'33.067"	30" Mango			
72237	481906.54	883705.64	N25°39'28.017"	W80°18'33.243"	48" Live Oak			
72247	482268.36	883707.65	N25°39'31.601"	W80°18'33.2"	54" Bishopwood			
72248	482285.33	883687.71	N25°39'31.77"	W80°18'33.417"	10" Mango			
72249	482312.80	883681.65	N25°39'32.042"	W80°18'33.482"	18" Sappodilla			
72250	482323.81	883696.86	N25°39'32.15"	W80°18'33.315"	12" Longan			
73995	482125.21	883719.37	N25°39'30.182"	W80°18'33.08"	48" Orchid tree			
74019	481721.53	883718.71	N25°39'26.184"	W80°18'33.111"	12" Queen Palm			
75013	482085.32	883766.98	N25°39'29.785"	W80°18'32.562"	10" Chinese Fan Palm			
75014	482098.14	883766.15	N25°39'29.912"	W80°18'32.571"	10" Chinese Fan Palm			
75041	482087.38	883726.42	N25°39'29.807"	W80°18'33.006"	30" Gumbo Limbo			
75042	482062.52	883729.76	N25°39'29.561"	W80°18'32.97"	12" Gumbo Limbo			
75043	482049.03	883729.96	N25°39'29.427"	W80°18'32.969"	12" Gumbo Limbo			



SURVEY BASELINE 'A' PROFILE
(Intended Horizontal Display Scale: 1"=50')
(Intended Vertical Display Scale: 1"=5')

INCORPORATED
PROFESSIONAL SURVEYORS AND MAPPERS
CERTIFICATE OF AUTHORIZATION LB 4108
PO BOX 1469 • 1505 SW MARTIN HWY.
PALM CITY, FL 34991
(800) 386-1066

CANAL 100A BANK STABILI

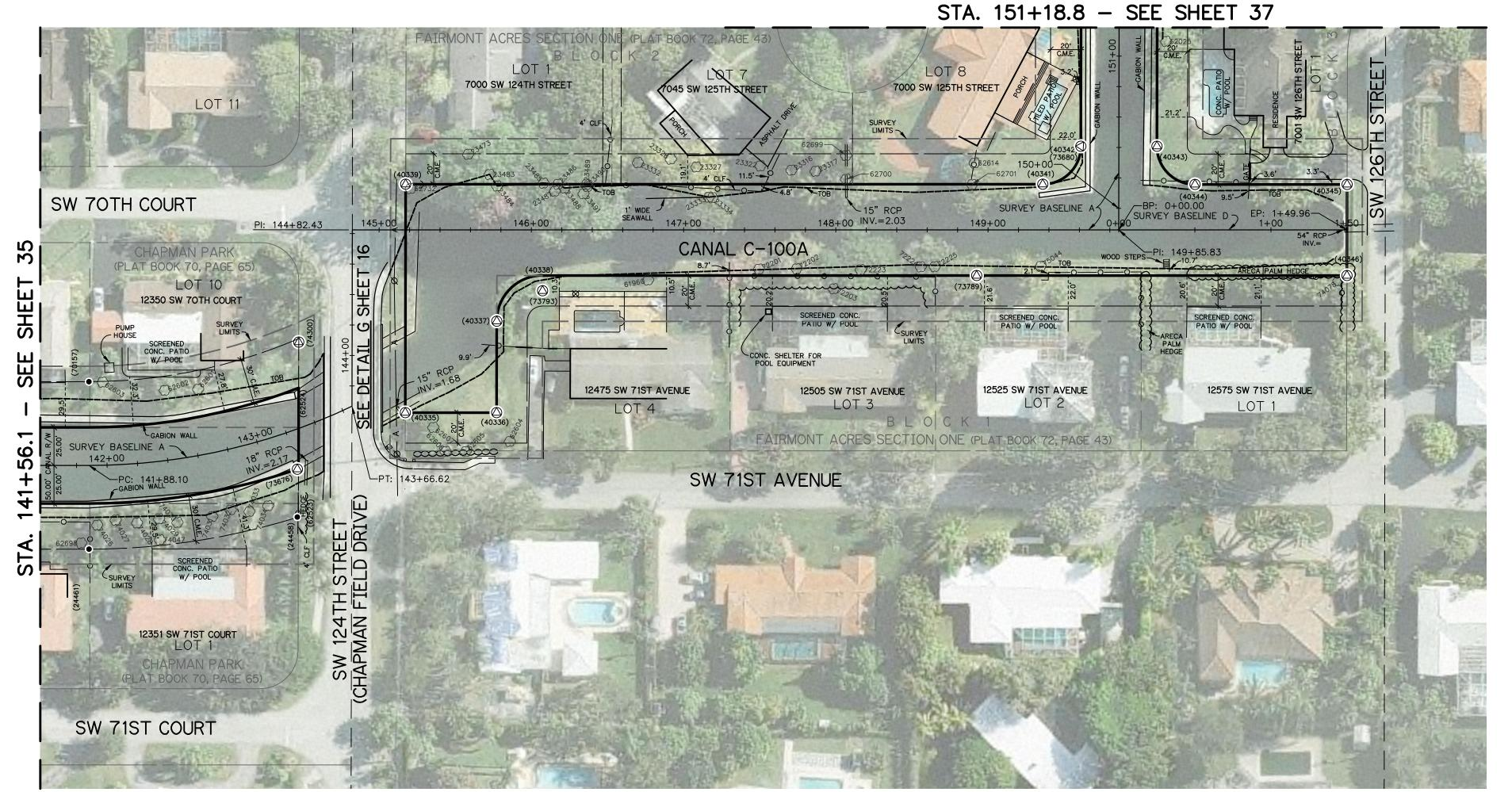
GOUNDARY & TOPOGRAPHIC

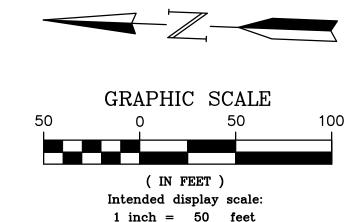
MIAMI-DADE, FLORIDA

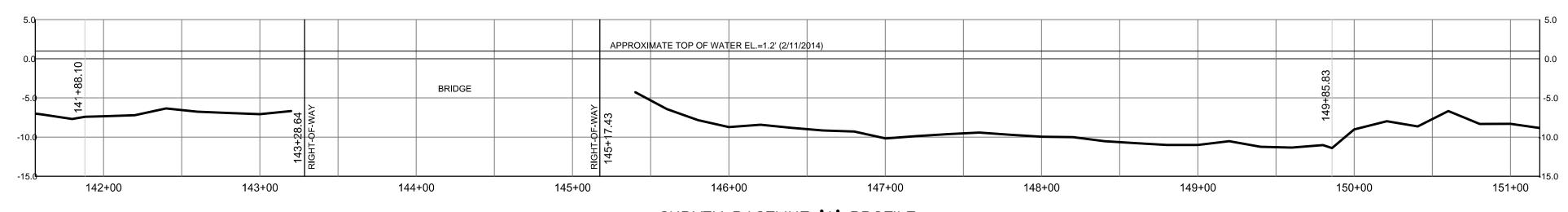
SECTIONS 10, 11, & 14

Township 55 South

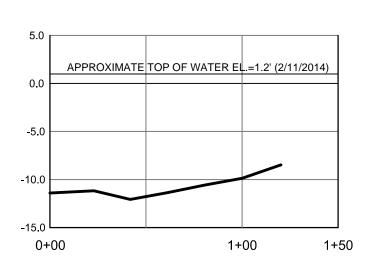
RANGE 40 EAST







SURVEY BASELINE 'A' PROFILE (Intended Horizontal Display Scale: 1"=50') (Intended Vertical Display Scale: 1"=5')



SURVEY BASELINE 'D' PROFILE (Intended Horizontal Display Scale: 1"=50') (Intended Vertical Display Scale: 1"=5")

PROFESSIONAL SURVEYORS AND MAPPERS CERTIFICATE OF AUTHORIZATION LB 4108 PO BOX 1469 • 1505 SW MARTIN HWY. PALM CITY, FL 34991

TREE INFORMATION | Point Number | Northing | Easting | Latitude | Longitude Size & Description 23316 480891.573 883987.452 N25°39'17.949" W80°18'30.221" 10" Coconut 10" Coconut 23317 480875.714 883987.361 N25°39'17.792" W80°18'30.223" 23322 480912.023 883989.457 N25°39'18.152" W80°18'30.198" 14" Gumbo Limbo 23327 480954.081 883987.159 N25°39'18.569" W80°18'30.221" 14" Mahagony 23328 480971.006 883991.632 N25°39'18.736" W80°18'30.171" 18" Mahagony 23332 480992.547 883988.54 N25°39'18.949" W80°18'30.204" 8" Mango 23333 480945.073 883967.69 N25°39'18.48" W80°18'30.434" 14" Calophyllum 23334 480942.703 883967.315 N25°39'18.457" W80°18'30.438" 16" Calophyllum 23473 481104.168 883989.752 N25°39'20.055" W80°18'30.184" 36" Ficus 23483 481089.629 883977.107 N25°39'19.912" W80°18'30.323" 36" Orchid Tree 23484 481084.361 883969.722 N25°39'19.86" W80°18'30.404" 18" Gumbo Limbo 23485 481053.963 883972.721 N25°39'19.559" W80°18'30.373" 6" Schefflera 23486 481044.45 883972.346 N25°39'19.464" W80°18'30.378" 6" Schefflera 23487 481046.324 883967.71 N25°39'19.483" W80°18'30.428" 16" Orchid Tree 23488 481039.932 883970.051 N25°39'19.42" W80°18'30.403" 36" Schefflera 23489 481025.856 883972.787 N25°39'19.28" W80°18'30.374" 4" Gumbo Limbo 23490 481025.052 883971.607 N25°39'19.272" W80°18'30.387" 4" Gumbo Limbo 23491 481027.487 883966.788 N25°39'19.297" W80°18'30.439" 20" Orchid Tree 61960 480982.875 883911.722 N25°39'18.858" W80°18'31.044" 8" Tamarind 62025 480648.844 884081.329 N25°39'15.54" W80°18'29.209" 18" Orchid tree 62601 481275.518 883828.849 N25°39'21.76" W80°18'31.933" 10" Coconut 62602 481297.344 883827.225 N25°39'21.977" W80°18'31.949" 8" Mango 62603 481338.413 883831.035 N25°39'22.383" W80°18'31.905" 4" Mango 62604 481069.635 883802.339 N25°39'19.723" W80°18'32.234" 8" Senna 62605 481098.268 883794.642 N25°39'20.007" W80°18'32.316" 8" Coconut 9" Coconut 62606 481111.474 883794.102 N25°39'20.137" W80°18'32.322" 62607 481120.207 883809.598 N25°39'20.223" W80°18'32.152" 10" Senna 62614 480771.521 883996.758 N25°39'16.76" W80°18'30.126" 24" Gumbo Limbo 62698 481348.462 883724.946 N25°39'22.488" W80°18'33.064" 14" Cassia Javanica 20" Gubmo Limbo 62699 480856.024 883998.463 N25°39'17.597" W80°18'30.103" 62700 480855.43 883982.89 N25°39'17.592" W80°18'30.273" 12" Gumbo Limbo 62701 480772.614 883982.563 N25°39'16.771" W80°18'30.281" 10" Gumbo Limbo 62732 481140.962 883965.812 N25°39'20.421" W80°18'30.443" 8" Schefflera 72201 480910.44 883921.656 N25°39'18.14" W80°18'30.939" 20" Orchid tree 36" Bottle Brush 72202 480885.645 883922.896 N25°39'17.894" W80°18'30.927" 72203 480860.804 883910.65 N25°39'17.649" W80°18'31.062" 12" Mango 72223 480843.656 883923.855 N25°39'17.478" W80°18'30.919" 24" Royal Poinciana 72224 480804.224 883927.2 N25°39'17.087" W80°18'30.885" 24" Bottle Brush 72225 480795.08 883927.722 N25°39'16.997" W80°18'30.879" 24" Gumbo Limbo 74026 481338.349 883737.114 N25°39'22.388" W80°18'32.931" 9" Queen Palm 74027 481326.353 883740.89 N25°39'22.269" W80°18'32.891" 11" Queen Palm 74028 481312.229 883739.542 N25°39'22.129" W80°18'32.906" 10" Queen Palm 74029 481297.904 883742.741 N25°39'21.987" W80°18'32.872" 10" Queen Palm 74030 481285.716 883740.804 N25°39'21.866" W80°18'32.894" 9" Queen Palm 74031 481262.992 883745.531 N25°39'21.641" W80°18'32.844" 9" Queen Palm 74032 481251.081 883750.349 N25°39'21.522" W80°18'32.792" 10" Queen Palm 74033 481238.76 883749.795 N25°39'21.4" W80°18'32.799" 11" Queen Palm 74034 481226.656 883754.048 N25°39'21.28" W80°18'32.753" 9" Queen Palm 74045 481249.55 883736.081 N25°39'21.508" W80°18'32.948" 72" Travelers Palm 74047 481296.814 883728.989 N25°39'21.977" W80°18'33.023" 6" Montgomery 74078 480529.803 883928.5 N25°39'14.369" W80°18'30.886" 12" Gumbo Limbo

75044 480725.59 883930.531 N25°39'16.308" W80°18'30.853" 6" Gumbo Limbo 75057 478631.795 884628.894 N25°38'55.534" W80°18'23.341" 6" Montgomery

AGEMI

CANAL 100A BANK S
BOUNDARY & TOPOGRAPHIC
MIAMI-DADE, FLORIDA
SECTIONS 10, 11, & 14
TOWNSHIP 55 SOUTH

CADD FILE NO 13-1009-06 DRAWING NO. 36 OF 68