SOUTH FLORIDA WATER MANAGEMENT DISTRICT



#### C-100A Canal Flood Control Project

Located in the Villages of Pinecrest and Palmetto Bay Miami-Dade County



## C-100A Canal Flood Control Project Location

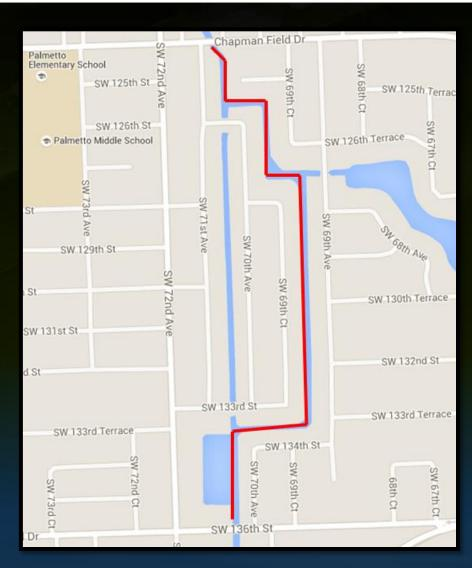


## C-100A Canal Flood Control Project Vegetation Removal


- Focus on the removal of vegetation that are
  - Within the canal right of way and canal maintenance easement
  - High risk in hazardous storm conditions
  - Exotic
  - Evaluated on type of tree, mature height of tree, and proximity to the canal bank
- Implementation in 1-mile segments (7 total)
  - Priority 1 Winter 2017
  - Priority 2 Spring 2017

# C-100A Canal Flood Control Project Priority 1


- From SW 124<sup>th</sup> Street (Chapman Field) to SW 136<sup>th</sup> Street (Howard Drive)
- No staging areas
  - Debris will be removed daily
  - 4 Loading/unloading areas adjacent to active roads – Will require significant traffic coordination
- 65 homeowners
- More than 325 trees to be evaluated




#### **Priority 1 – Near SW 130th Terrace**



## Priority 1 – Near SW 132<sup>nd</sup> Street

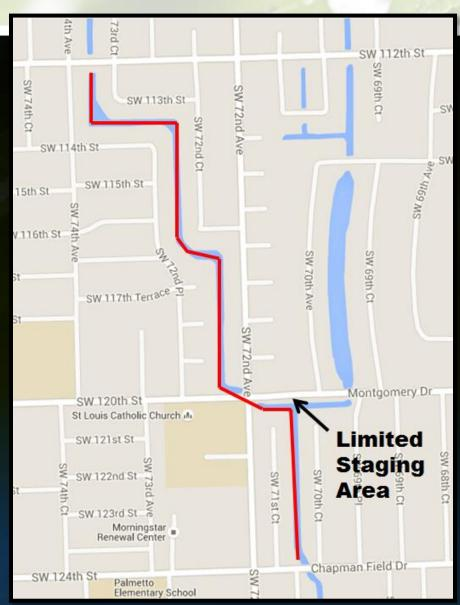


### Priority 1 – Near SW 133<sup>rd</sup> Terrace




C-100A Canal Flood Control Project Priority 2


- From SW 112<sup>th</sup> Avenue (Killian Drive) to SW 124<sup>th</sup> Street (Chapman Field)
- Limited staging areas
  - Located at SW 120<sup>th</sup> Street (Montgomery Drive)
  - Debris will be removed daily
  - 2 Loading/unloading areas adjacent to active roads – Will require significant traffic coordination
- 72 Homeowners
- More than 240 trees to be evaluated



#### Priority 2 – Near SW 120th Street



#### Priority 2 – Near SW 116<sup>th</sup> Street



### **Priority 2 Near SW 114th Street**



## Priority 2 – Near SW 113th Street

